# **Topographic Features**

6 Herbert Place, Smithfield, NSW 2164

### Tanks (Areas)

What are the Tank Areas located within the dataset buffer?

Note. The large majority of tank features provided by LPI are derived from aerial imagery & are therefore primarily above ground tanks.

Map Id	Tank Type	Status	Name	Feature Currency	Distance	Direction
N/A	No records in buffer					

### Tanks (Points)

What are the Tank Points located within the dataset buffer? Note. The large majority of tank features provided by LPI are derived from aerial imagery & are therefore primarily above ground tanks.

Map Id	Tank Type	Status	Name	Feature Currency	Distance	Direction
N/A	No records in buffer					

Tanks Data Source: © Land and Property Information (2015)

Creative Commons 3.0 © Commonwealth of Australia http://creativecommons.org/licenses/by/3.0/au/deed.en

### **Major Easements**

What Major Easements exist within the dataset buffer?

Note. Easements provided by LPI are not at the detail of local governments. They are limited to major easements such as Right of Carriageway, Electrical Lines (66kVa etc.), Easement to drain water & Significant subterranean pipelines (gas, water etc.).

Map Id	Easement Class	Easement Type	Easement Width	Distance	Direction
120115414	Primary	Undefined		0m	North
120114273	Primary	Undefined		0m	West
120114040	Primary	Undefined		636m	South
166760060	Primary	Electricity	64 wide	637m	North West
120114107	Primary	Undefined		724m	South West
155022918	Primary	Right of way	3.5m and Var.	795m	South
161458907	Primary	Right of way	7.315	837m	South West
120121787	Primary	Undefined		876m	South West

Easements Data Source: © Land and Property Information (2015)

Creative Commons 3.0 © Commonwealth of Australia http://creativecommons.org/licenses/by/3.0/au/deed.en

# **Topographic Features**

6 Herbert Place, Smithfield, NSW 2164

### **State Forest**

What State Forest exist within the dataset buffer?

State Forest Number	State Forest Name	Distance	Direction
N/A	No records in buffer		

State Forest Data Source: © NSW Department of Finance, Services & Innovation (2018) Creative Commons 3.0 © Commonwealth of Australia http://creativecommons.org/licenses/by/3.0/au/deed.en

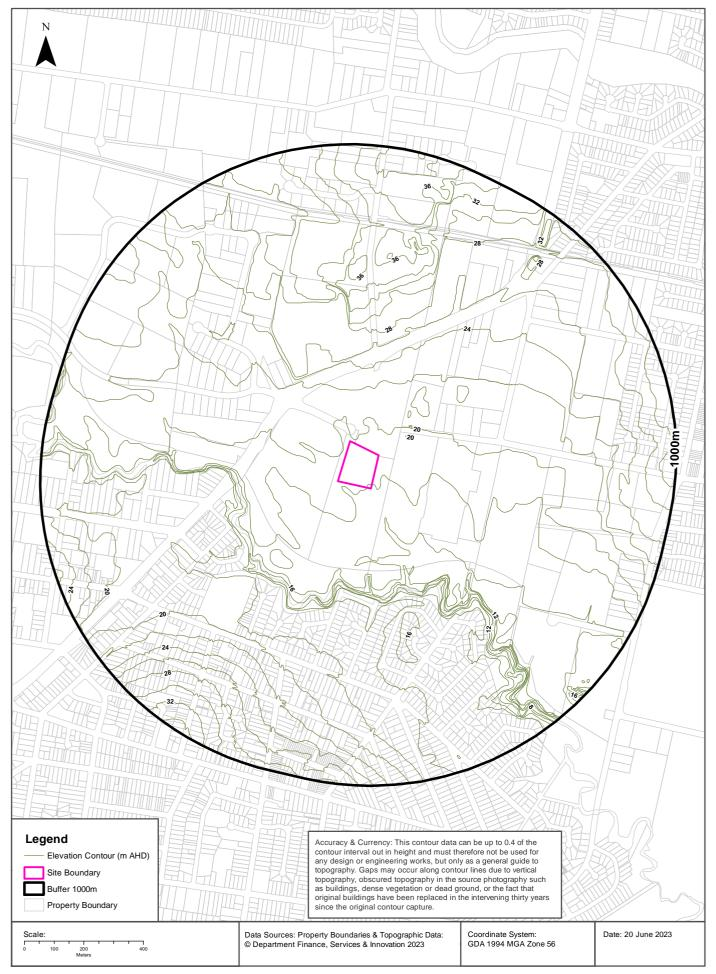
## National Parks and Wildlife Service Reserves

What NPWS Reserves exist within the dataset buffer?

Reserve Number	Reserve Type	Reserve Name	Gazetted Date	Distance	Direction
N/A	No records in buffer				

NPWS Data Source: © NSW Department of Finance, Services & Innovation (2018) Creative Commons 3.0 © Commonwealth of Australia http://creativecommons.org/licenses/by/3.0/au/deed.en **Elevation Contours (m AHD)** 





# Hydrogeology & Groundwater

#### 6 Herbert Place, Smithfield, NSW 2164

## Hydrogeology

Description of aquifers within the dataset buffer:

Description	Distance	Direction
Porous, extensive aquifers of low to moderate productivity	0m	On-site

Hydrogeology Map of Australia : Commonwealth of Australia (Geoscience Australia)

Creative Commons 3.0 © Commonwealth of Australia http://creativecommons.org/licenses/by/3.0/au/deed.en

### Temporary Water Restriction (Botany Sands Groundwater Source) Order 2018

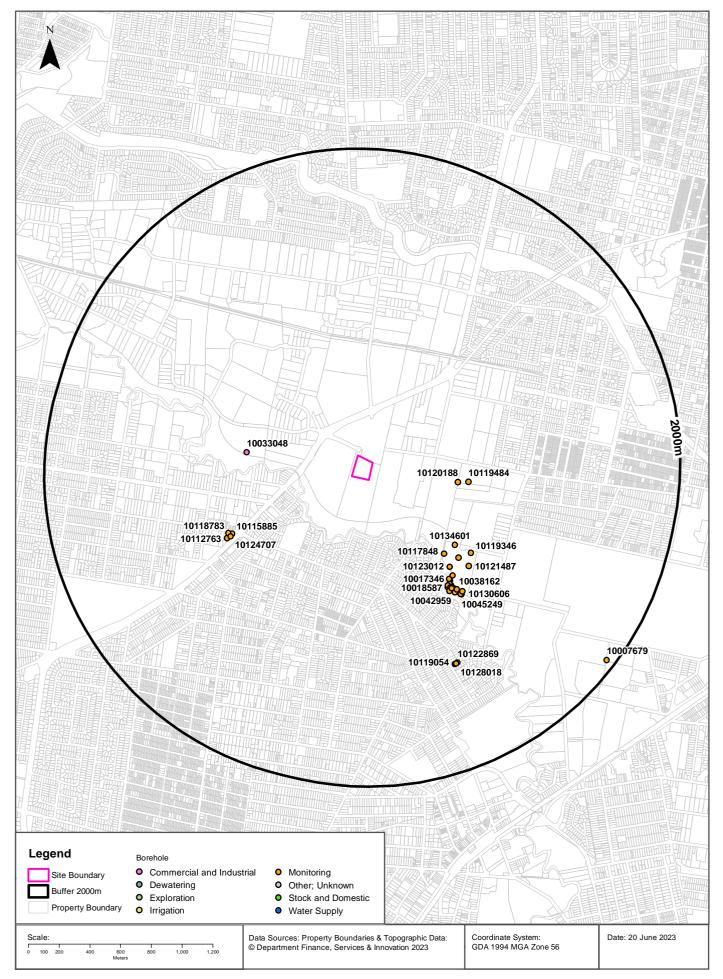
Temporary water restrictions relating to the Botany Sands aquifer within the dataset buffer:

Prohibition Area No.	Prohibition	Distance	Direction
N/A	No records in buffer		

Temporary Water Restriction (Botany Sands Groundwater Source) Order 2018 Data Source : NSW Department of Primary Industries

### **Groundwater Boreholes**





# Hydrogeology & Groundwater

#### 6 Herbert Place, Smithfield, NSW 2164

### **Groundwater Boreholes**

#### Boreholes within the dataset buffer:

NGIS Bore ID	NSW Bore ID	Bore Type	Status	Drill Date	Bore Depth (m)	Reference Elevation		Salinity (mg/L)	Yield (L/s)	SWL (mbgl)	Distance	Direction
10120188	GW113076	Monitoring	Functional	29/11/2007	6.00		AHD				569m	East
10119484	GW113077	Monitoring	Functional	29/11/2007	6.00		AHD				636m	East
10117848	GW110033	Monitoring	Unknown	14/08/2006	9.00		AHD				688m	South East
10033048	GW102599	Commercial and Industrial	Unknown	19/10/1999	204.00		AHD	5750			700m	West
10134601	GW110032	Monitoring	Unknown	14/08/2006	6.00		AHD				703m	South East
10119171	GW110036	Monitoring	Unknown	15/08/2006	6.00		AHD				773m	South East
10123012	GW110034	Monitoring	Unknown	14/08/2006	7.50		AHD				775m	South East
10119346	GW110037	Monitoring	Unknown	16/08/2006	9.00		AHD				820m	South East
10118848	GW110035	Monitoring	Unknown	15/08/2006	7.50		AHD				830m	South East
10024953	GW113614	Monitoring	Functional	21/10/2010	8.00		AHD				834m	South East
10025016	GW113613	Monitoring	Functional	18/10/2010	8.50		AHD				834m	South East
10017346	GW113616	Monitoring	Functional	21/10/2010	7.10		AHD				845m	South East
10024753	GW113615	Monitoring	Functional	21/10/2010	7.10		AHD				856m	South East
10026601	GW113620	Monitoring	Functional	20/10/2010	9.00		AHD				860m	South East
10121487	GW110038	Monitoring	Unknown	16/08/2006	7.50		AHD				860m	South East
10115885	GW111288	Monitoring	Functional	12/10/2010	7.00		AHD			1.30	863m	South West
10018587	GW113619	Monitoring	Functional	19/10/2010	10.00		AHD				871m	South East
10014834	GW113617	Monitoring	Functional	20/10/2010	7.00		AHD				876m	South East
10027711	GW113618	Monitoring	Functional	19/10/2010	10.00		AHD				880m	South East
10124707	GW111287	Monitoring	Functional	12/10/2010	5.50		AHD			0.80	880m	South West
10118783	GW111289	Monitoring	Functional	12/10/2010	6.00		AHD			1.80	883m	South West
10042217	GW113625	Monitoring	Functional	04/09/2012	7.00		AHD				889m	South East
10051313	GW113624	Monitoring	Functional	04/09/2012	14.10		AHD				891m	South East
10042959	GW113629	Monitoring	Functional	05/09/2012	9.00		AHD				896m	South East
10038162	GW113623	Monitoring	Functional	04/09/2012	7.00		AHD				903m	South East
10112763	GW111286	Monitoring	Functional	12/10/2010	5.50		AHD			1.40	906m	South West
10052249	GW113622	Monitoring	Functional	04/09/2012	7.00		AHD				917m	South East
10048395	GW113628	Monitoring	Functional	05/09/2012	9.00		AHD				926m	South East
10044778	GW113621	Monitoring	Functional	03/09/2012	6.00		AHD				931m	South East

NGIS Bore ID	NSW Bore ID	Bore Type	Status	Drill Date	Bore Depth (m)	Reference Elevation		Salinity (mg/L)	Yield (L/s)	SWL (mbgl)	Distance	Direction
10130606	GW110039	Monitoring	Unknown	16/08/2006	7.50		AHD				949m	South East
10051777	GW113626	Monitoring	Functional	03/09/2012	11.80		AHD				956m	South East
10045249	GW113627	Monitoring	Functional	03/09/2012	7.00		AHD				960m	South East
10122869	GW111189	Monitoring	Functional	07/07/2009	8.00		AHD				1325m	South East
10128018	GW111190	Monitoring	Functional	07/07/2009	8.00		AHD				1327m	South East
10119054	GW111191	Monitoring	Functional	24/07/2009	8.00		AHD				1328m	South East
10007679	GW114854	Monitoring	Functional	25/11/2014	7.00		AHD				1943m	South East

Borehole Data Source: Bureau of Meteorology; Water NSW. Creative Commons 3.0 © Commonwealth of Australia http://creativecommons.org/licenses/by/3.0/au/deed.en

# Hydrogeology & Groundwater

6 Herbert Place, Smithfield, NSW 2164

## **Driller's Logs**

Drill log data relevant to the boreholes within the dataset buffer:

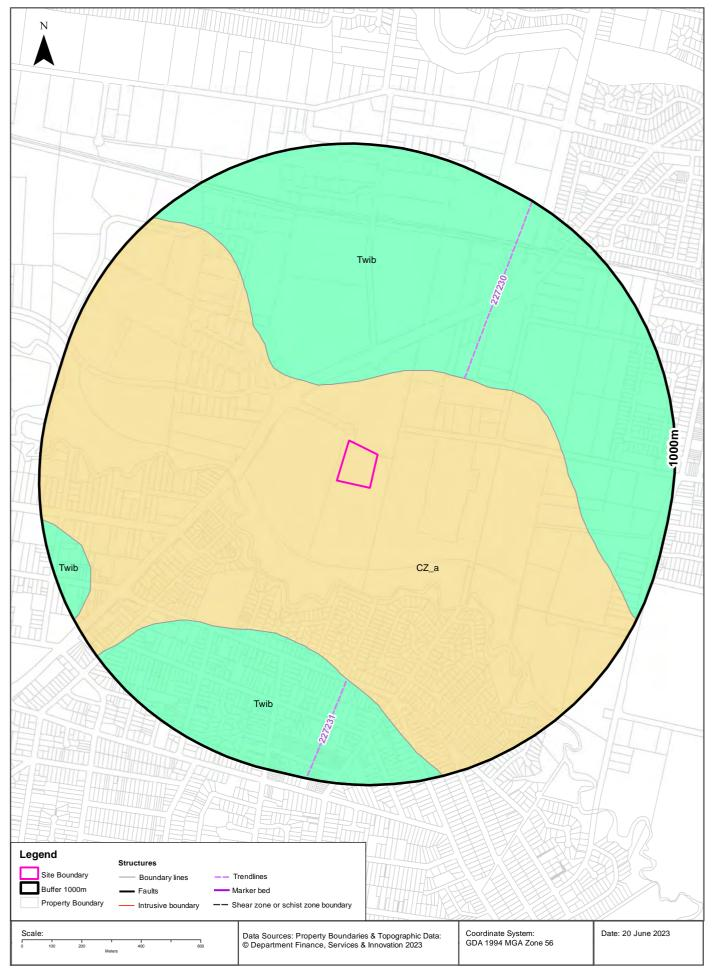
NGIS Bore ID	Drillers Log	Distance	Direction
10117848	0.00m-0.20m CONCRETE 0.20m-0.50m FILL,SANDY CLAY,L/PLASTICITY,GRAVEL 0.50m-1.20m FILL SILTY CLAY,M/PLASTICITY,ORANGE BROWN,ASH,GRAVEL AND ROOT FIBRES 1.20m-3.00m SILTY CLAY,M/H/PLASTICITY,ORANGE BROWN AND GREY,IRONS.GRAVEL 3.00m-4.00m SANDY CLAY,M/PLASTICITY,GREY,TRACE IRONSTONE GRAVEL 4.00m-9.00m SILTY CLAY,M/PLASTICITY,BROWN,TRACE SAND	688m	South East
10033048	0.00m-0.40m TOPSOIL 0.40m-7.50m CLAY BROWN 7.50m-7.80m GRAVEL FRACT. SEALED OFF 7.80m-59.00m SHALE BLACK 59.00m-69.50m SANDSTONE GREY M.G. 69.50m-84.00m SANDSTONE WHITE M.G. 84.00m-96.00m SANDSTONE QREY F.G. 113.00m-160.00m SANDSTONE GREY F.G. 113.00m-163.00m SANDSTONE GREY F.G. 160.00m-163.00m SANDSTONE GREY M.G. 195.00m-198.00m SANDSTONE WHITE M.G. 198.00m-204.00m SANDSTONE WHITE M.G.	700m	West
10134601	0.00m-0.50m FILLO,SANDY CLAY,MEDIUM PLASTICITY.BROWN,SILT,GRAVEL,BRICK 0.50m-1.50m FILL,SILTY CLAY,MED.PLASTICITY BROWN,/SAND/GRAVEL 1.50m-3.00m CLAYEY SAND MED/GRAINED ORANGE BROWN,ASH AND ROOT FIBRES 3.00m-4.00m SANDY CLAY AND CLAYEY SAND,MED.PLASTICITY,ORANGE,BROWN,GREY 4.00m-6.00m SILTY CLAY,MED.PLASTICITY,BROWN,	703m	South East
10119171	0.00m-0.10m CONCRETE 0.10m-1.20m FILL,SILTY CLAY,M/PLASTICITY,BROWN,WITH GRAVEL AND SAND 1.20m-2.50m SILTY CLAY M/PLASTICITY,ORANGE BROWN GREY,IRONSTONW,GRAVEL 2.50m-6.00m SILTY CLAY M/PLASTICITY,GREY,BROWN,SAND,IRONSTONE,GRAVEL	773m	South East
10123012	0.00m-0.50m CLAYEY SILT,M/PLASTICITY BROWN 0.50m-2.50m CLAYEY SILT,M/PLASTICITY,BROWN AND ORANGE BROWN 2.50m-4.50m SANDY CLAY,TRACE ASH AND ROOT FIBRES 4.50m-5.00m SANDY CLAY,M/PLASTICITY GREY AND ORANGE BROWN,SAND BANDS 5.00m-7.50m SILTY CLAY,M/H/PLASTICITY,BROWN	775m	South East
10119346	0.00m-0.20m ROADBASE GRAVEL 0.20m-0.50m FILL.SILTY CLAY,MEDIIUM PLASTICITY,BROWN,GRAVEL,ASH METAL 0.50m-1.00m SILTY CLAY,M/PLASTICITY,ORANGE BROWN GREY,TRACE SAND 1.00m-2.00m SANDY CLAY,M/PLASTICITY,BROWN AND GREY 2.00m-9.00m SILTY CLAY,M/PLSTICITY,BROWN AND GREY	820m	South East
10118848	0.00m-0.30m ROADBASE GRAVEL 0.30m-0.50m FILL,SILTY CLAY,MOD PLASTICITY BROWN,GRAVEL 0.50m-1.50m CLAYEY SILT,M/PLASTICITY,ORANGE BROWN,SAND 1.50m-2.50m SILTY CLAY,M/PLASTICITY,ORANGE BROWN,SOME GRAVEL AND ASH 2.50m-4.00m SILTY CLAY,M/PLASTICITY,BROWN,TRACE GRAVEL AND SAND 4.00m-7.50m SILTY CLAY BROWN,TRACE ASH AND BANDS OF IRONSTONE,GRAVEL	830m	South East
10121487	0.00m-0.20m ROADBASE GRAVEL 0.20m-0.50m FILL,ROADBASE GRAVEL AND CLAY 0.50m-1.00m FILL,SAND,FINE COARSE GRAINED BROWN 1.00m-1.50m FILL, SAND, MEDIUM COARSE GRAINED YELLOW BROWN & BLACK 1.50m-7.50m AS ABOVE BUT BROWN & ORANGE BROWN	860m	South East
10115885	0.00m-0.30m CONCRETE 0.30m-5.00m CLAY,MEDIUM TO HIGH PLASTICITY,IRONSTONE 5.00m-5.30m SILTSTONE,GREY,M/STRENGTH 5.30m-6.20m SILT,M/PLASTICITY,DARK BROWN 6.20m-7.00m SANDY SILTSTONE,GREY,WEATHERED	863m	South West
10124707	0.00m-0.20m CONCRETE 0.20m-4.70m FILL,CLAYEY SAND,FINE TO MEDIUM 4.70m-5.00m SILTSTONE, LOW STRENGTH 5.00m-5.50m SILTSTONE,GREY,LOW STRENGTH	880m	South West
10118783	0.00m-0.20m CONCRETE 0.20m-1.80m CLAY 1.80m-2.70m SILTSTONE 2.70m-5.00m SANDY SILT 5.00m-6.00m SILTSTONE,GREY	883m	South West

NGIS Bore ID	Drillers Log	Distance	Direction
10112763	0.00m-0.20m CONCRETE 0.20m-2.20m CLAY,LOW PLASTICITY 2.20m-2.50m SILTSTONE 2.50m-4.00m CLAY 4.00m-4.30m SILTSTONE 4.30m-5.10m SILT 5.10m-5.50m SILTSTONE,BROWN	906m	South West
10130606	0.00m-0.20m CONCRETE 0.20m-1.00m FILL,SILTY CLAY,M/PLASTICITY,GREY,GRAVEL,SAND,TRACE ASH 1.00m-2.50m SILTY CLAY M/PLASTICITY,BROWN,TRACE SAND 2.50m-4.00m AS ABOVE BUT GREY 4.00m-7.50m AS ABOVE BUT BROWN	949m	South East
10122869	0.00m-0.50m SILTY SAND/GRAVEL 0.50m-0.70m ROAD BASE 0.70m-7.10m CLAY GREY/BLACK 7.10m-8.00m SHALE WEATHERED	1325m	South East
10128018	0.00m-0.50m SILTY SAND, FILL 0.50m-0.70m ROADBASE 0.70m-7.10m CLAY, GREY / BLACK 7.10m-8.00m SHALE WEATHERED	1327m	South East
10119054	0.00m-0.80m FILL,SILT,SAND 0.80m-0.90m (Unknown) 0.90m-2.00m CLAY 2.00m-3.00m CLAY GREY 3.00m-4.00m GRAVELLY CLAY BROWN 4.00m-4.10m CLAY,BROWN/GREY 4.10m-4.20m SHALE WEATHERED 4.20m-8.00m CLAY.GREY BROWN	1328m	South East
10007679	0.00m-0.10m LEAF LITTER AND TOPSOIL 0.10m-0.80m CLAY YELLOW BROWN,MOIST NO ODOUR 0.80m-1.20m SILTY CLAY LIGHT YELLOW 1.20m-1.40m SILTSTONE WEATHERED,ROCK FRAGMENTS 1.40m-4.40m SILTSTONE ORANGE BROWN NO ODOUR 4.40m-7.00m SILTSTONE, ORGANE-BROWN,WET FROM 6m	1943m	South East

Drill Log Data Source: Bureau of Meteorology; Water NSW. Creative Commons 3.0 © Commonwealth of Australia http://creativecommons.org/licenses/by/3.0/au/deed.en

**Geology** 6 Herbert Place, Smithfield, NSW 2164





## Geology

6 Herbert Place, Smithfield, NSW 2164

### **Geological Units**

What are the Geological Units within the dataset buffer?

Unit Code	Unit Name	Description	Unit Stratigraphy	Age	Dominant Lithology	Distance
CZ_a	Alluvium	Unconsolidated alluvial clay, silt, sand, and gravel deposits.	/Alluvium////	Cenozoic (base) to Now (top)	Clastic sediment	0m
Twib	Bringelly Shale	Shale, carbonaceous claystone, laminite, lithic sandstone, rare coal.	/Wianamatta Group//Bringelly Shale//	Middle Triassic (base) to Middle Triassic (top)	Shale	195m

### **Linear Geological Structures**

What are the Dyke, Sill, Fracture, Lineament and Vein trendlines within the dataset buffer?

Map ID	Feature Description	Map Sheet Name	Distance
227230	Lineament	Penrith 1:100,000 Geological Sheet	389m
227231	Lineament	Penrith 1:100,000 Geological Sheet	648m

# What are the Faults, Shear zones or Schist zones, Intrusive boundaries & Marker beds within the dataset buffer?

Map ID	Boundary Type	Description	Map Sheet Name	Distance
No Features				

Geological Data Source: Statewide Seamless Geology v2.1, Department of Regional NSW

 $Creative\ Commons\ 4.0\ \ \ Commonwealth\ of\ Australia\ http://creativecommons.org/licenses/by/4.0/au/deed.en$ 

# **Naturally Occurring Asbestos Potential**

6 Herbert Place, Smithfield, NSW 2164

## **Naturally Occurring Asbestos Potential**

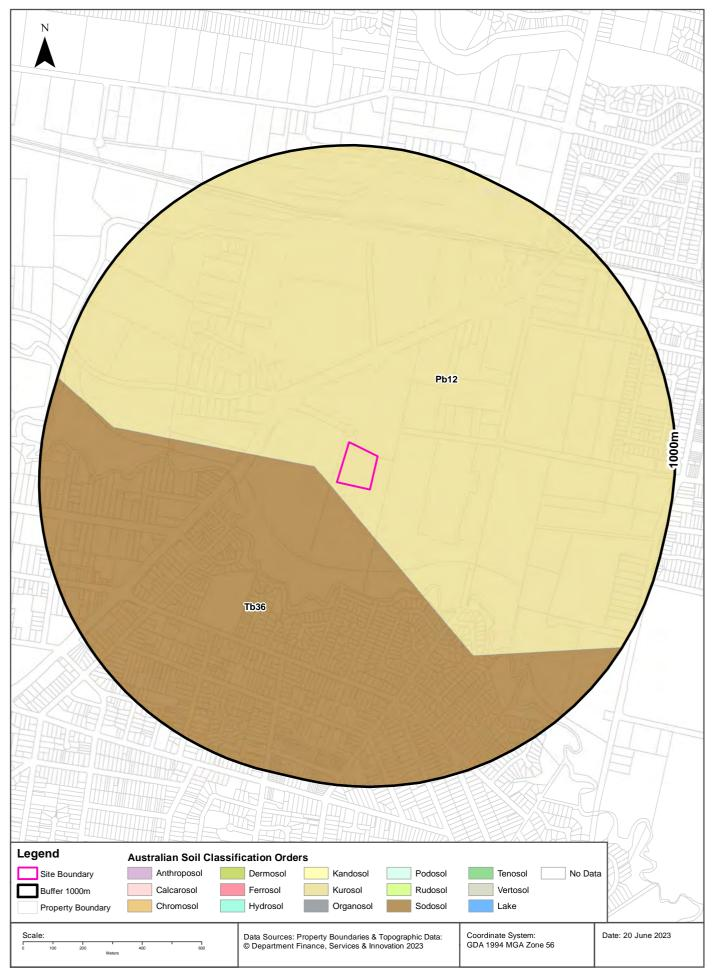
Naturally Occurring Asbestos Potential within the dataset buffer:

Potential	Sym	Strat Name	Group	Formation	Scale	Min Age	Max Age	Rock Type	Dom Lith	Description	Dist	Dir
No records in buffer												

Naturally Occurring Asbestos Potential Data Source: © State of New South Wales through NSW Department of Industry, Resources & Energy

### Atlas of Australian Soils





## Soils

#### 6 Herbert Place, Smithfield, NSW 2164

## **Atlas of Australian Soils**

Soil mapping units and Australian Soil Classification orders within the dataset buffer:

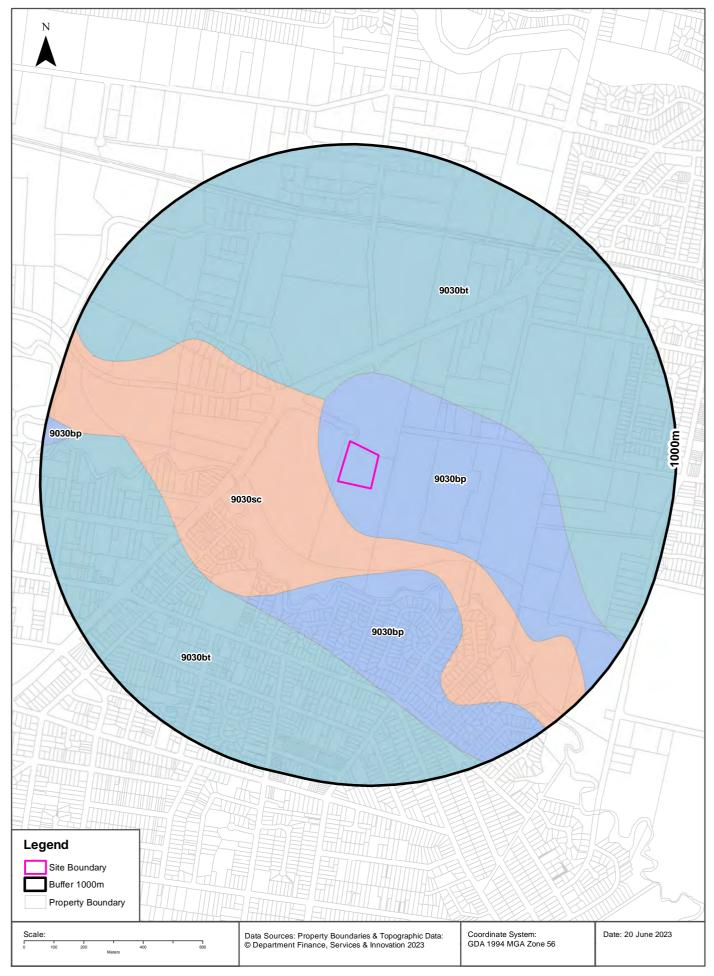
Map Unit Code	Soil Order	Map Unit Description	Distance	Direction
Pb12	Kurosol	Gently rolling to rounded hilly country with some steep slopes and broad valleys: chief soils are hard acidic red soils (Dr2.21) with hard neutral and acidic yellow mottled soils (Dy3.42 and Dy3.41) on lower slopes and in valleys. Associated are small areas of various soils including (Gn3.54) on some ridges, (Dr3.31) on some slopes; (Dr2.23) in saddles and some mid-slope positions, and some low- lying swampy areas of (Uf6) soils and (Uc1.2) soils with peaty surfaces. Small areas of other soils such as (Db1.2) are likely throughout.	Om	On-site
Tb36	Sodosol	Undulating: chief soils are hard acidic yellow mottled soils (Dy3.41) usually containing some ironstone gravels throughout the profile. Associated are small areas of units Pb12 and Pb13.	25m	South West

Atlas of Australian Soils Data Source: CSIRO

Creative Commons 4.0 © Commonwealth of Australia http://creativecommons.org/licenses/by/4.0/au/deed.en

## Soil Landscapes of Central and Eastern NSW





## Soils

#### 6 Herbert Place, Smithfield, NSW 2164

## Soil Landscapes of Central and Eastern NSW

#### Soil Landscapes of Central and Eastern NSW within the dataset buffer:

Soil Code	Name	Distance	Direction
<u>9030bp</u>	Berkshire Park	0m	On-site
<u>9030sc</u>	South Creek	37m	South West
<u>9030bt</u>	Blacktown	163m	North West

Soil Landscapes of Central and Eastern NSW: NSW Department of Planning, Industry and Environment

Creative Commons 4.0 © Commonwealth of Australia http://creativecommons.org/licenses/by/4.0/au/deed.en

# **Acid Sulfate Soils**

6 Herbert Place, Smithfield, NSW 2164

### **Environmental Planning Instrument - Acid Sulfate Soils**

What is the on-site Acid Sulfate Soil Plan Class that presents the largest environmental risk?

Soil Class	Description	EPI Name
N/A		

If the on-site Soil Class is 5, what other soil classes exist within 500m?

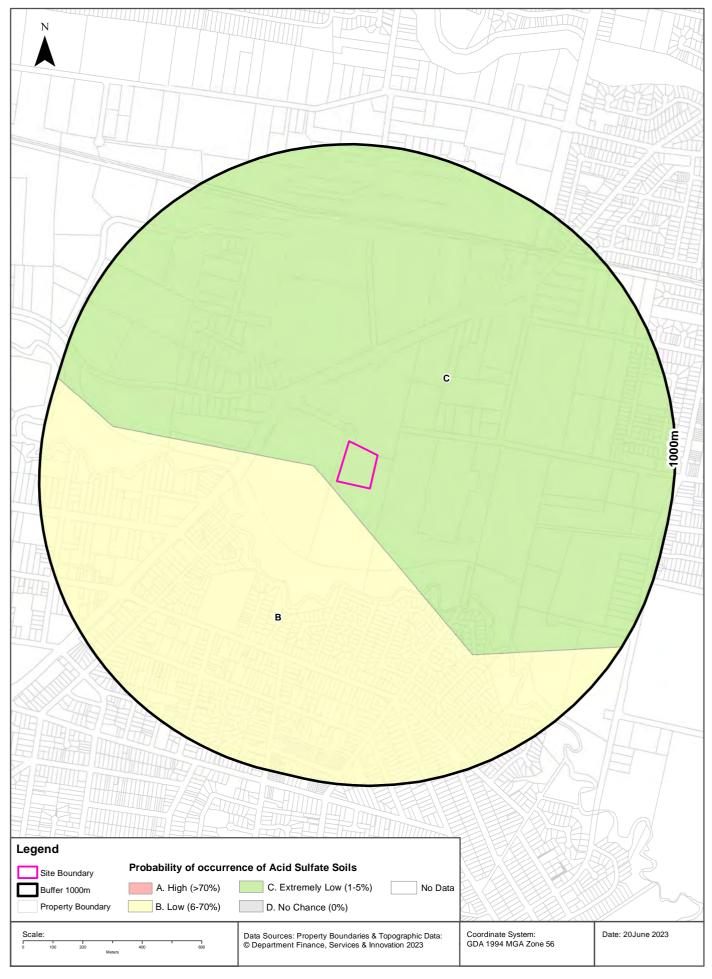
Soil Class	Description	EPI Name	Distance	Direction
N/A				

NSW Crown Copyright - Planning and Environment

Creative Commons 4.0 © Commonwealth of Australia https://creativecommons.org/licenses/by/4.0/

## **Atlas of Australian Acid Sulfate Soils**





## **Acid Sulfate Soils**

6 Herbert Place, Smithfield, NSW 2164

## **Atlas of Australian Acid Sulfate Soils**

Atlas of Australian Acid Sulfate Soil categories within the dataset buffer:

Class	Description	Distance	Direction
С	Extremely low probability of occurrence. 1-5% chance of occurrence with occurrences in small localised areas.	0m	On-site
В	Low Probability of occurrence. 6-70% chance of occurrence.	27m	South West

Atlas of Australian Acid Sulfate Soils Data Source: CSIRO

Creative Commons 3.0 © Commonwealth of Australia http://creativecommons.org/licenses/by/3.0/au/deed.en

## **Dryland Salinity**



N			
	274		1000m
Site Boundary Dryland Salinity - National Assess		otential of Western Sydney	
Property Boundary High hazard or risk in 2020 a High hazard or risk in 2020 a High hazard or risk in 2020 a High hazard or risk in 2020 a	only Ar for 2050, but no assessment made for 2000 or 2020 Ar and 2050 Ar and 2050. 2020 not defined as high hazard Ar for all years: 2000, 2020, 2050 Data Sources: Property Boundaries & Topographic Data:	ea of Known Salinity ea of High Salinity Potential ea of Moderate Salinity Potential ea of Very Low Salinity Potential ea of Water Coordinate System:	Date: 20 June 2023
U 100 200 400 600 Meters	© Department Finance, Services & Innovation 2023	GDA 1994 MGA Zone 56	

# **Dryland Salinity**

6 Herbert Place, Smithfield, NSW 2164

## **Dryland Salinity - National Assessment**

Is there Dryland Salinity - National Assessment data onsite?

#### No

Is there Dryland Salinity - National Assessment data within the dataset buffer?

#### No

What Dryland Salinity assessments are given?

Assessment 2000	Assessment 2020	Assessment 2050	Distance	Direction
N/A	N/A	N/A		

Dryland Salinity Data Source : National Land and Water Resources Audit

The Commonwealth and all suppliers of source data used to derive the maps of "Australia, Forecast Areas Containing Land of High Hazard or Risk of Dryland Salinity from 2000 to 2050" do not warrant the accuracy or completeness of information in this product. Any person using or relying upon such information does so on the basis that the Commonwealth and data suppliers shall bear no responsibility or liability whatsoever for any errors, faults, defects or omissions in the information. Any persons using this information do so at their own risk.

In many cases where a high risk is indicated, less than 100% of the area will have a high hazard or risk.

## **Dryland Salinity Potential of Western Sydney**

#### Dryland Salinity Potential of Western Sydney within the dataset buffer?

Feature Id	Classification	Description	Distance	Direction
274	MODERATE	Area of Moderate Salinity Potential	0m	On-site

Dryland Salinity Potential of Western Sydney Data Source : NSW Office of Environment and Heritage Creative Commons 3.0 © Commonwealth of Australia http://creativecommons.org/licenses/by/3.0/au/deed.en

## Mining

6 Herbert Place, Smithfield, NSW 2164

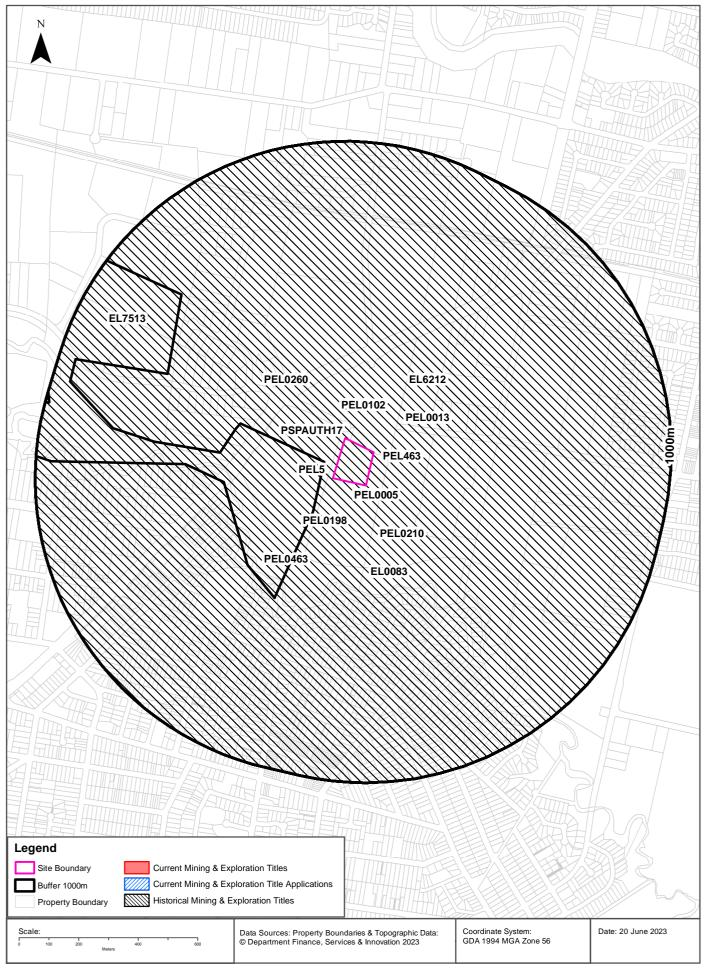
## **Mining Subsidence Districts**

#### Mining Subsidence Districts within the dataset buffer:

District	Distance	Direction
There are no Mining Subsidence Districts within the report buffer		

Mining Subsidence District Data Source: © Land and Property Information (2016) Creative Commons 3.0 © Commonwealth of Australia http://creativecommons.org/licenses/by/3.0/au/deed.en **Mining & Exploration Titles** 





# Mining

6 Herbert Place, Smithfield, NSW 2164

### **Current Mining & Exploration Titles**

#### Current Mining & Exploration Titles within the dataset buffer:

Title Ref	Holder	Grant Date	Expiry Date	Last Renewed	Operation	Resource	Minerals	Dist	Dir
N/A	No records in buffer								

Current Mining & Exploration Titles Data Source: © State of New South Wales through NSW Department of Industry

## **Current Mining & Exploration Title Applications**

Current Mining & Exploration Title Applications within the dataset buffer:

Application Ref	Applicant	Application Date	Operation	Resource	Minerals	Dist	Dir
N/A	No records in buffer						

Current Mining & Exploration Title Applications Data Source: © State of New South Wales through NSW Department of Industry

# Mining

#### 6 Herbert Place, Smithfield, NSW 2164

### **Historical Mining & Exploration Titles**

Historical Mining & Exploration Titles within the dataset buffer:

Title Ref	Holder	Start Date	End Date	Resource	Minerals	Dist	Dir
PEL0260	NORTH BULLI COLLIERIES PTY LTD, AGL PETROLEUM OPERATIONS PTY LTD, THE AUSTRALIAN GAS LIGHT CO.	19810909	19930803	PETROLEUM	Petroleum	Om	On-site
PEL0463	DART ENERGY (APOLLO) PTY LTD	20091010	20150603	PETROLEUM	Petroleum	0m	On-site
PEL0013	AUSTRALIAN OIL AND GAS CORPORATION LTD			PETROLEUM	Petroleum	0m	On-site
EL0083	CONTINENTAL OIL CO OF AUSTRALIA LIMITED	19670201	19680201	MINERALS		0m	On-site
PEL0210	THE AUSTRALIAN GAS LIGHT COMPANY (AGL), NORTH BULLI COLLIERIES PTY LTD			PETROLEUM	Petroleum	0m	On-site
PSPAUTH17	MACQUARIE ENERGY PTY LTD	20070803	20080703	PETROLEUM	Petroleum	0m	On-site
PEL0198	JOHN STREVENS (TERRIGAL) NL			PETROLEUM	Petroleum	0m	On-site
PEL0102	AUSTRALIAN OIL AND GAS CORPORATION LTD			PETROLEUM	Petroleum	0m	On-site
PEL0005	AGL UPSTREAM INVESTMENTS PTY LIMITED	19931111	20150403	PETROLEUM	Petroleum	0m	On-site
PEL463	DART ENERGY (APOLLO) PTY LTD	20081022	20130227	MINERALS		0m	On-site
PEL5	AGL UPSTREAM INVESTMENTS PTY LIMITED	19931111	20011210	MINERALS		0m	On-site
EL6212	HOT ROCK ENERGY PTY LTD,LONGREACH OIL LIMITED	20040304	20130303	MINERALS	Geothermal	0m	On-site
EL7513	GRADIENT ENERGY LIMITED	20100407	20110415	MINERALS	Geothermal	41m	West

Historical Mining & Exploration Titles Data Source: © State of New South Wales through NSW Department of Industry

# **State Environmental Planning Policy**

6 Herbert Place, Smithfield, NSW 2164

## **State Significant Precincts**

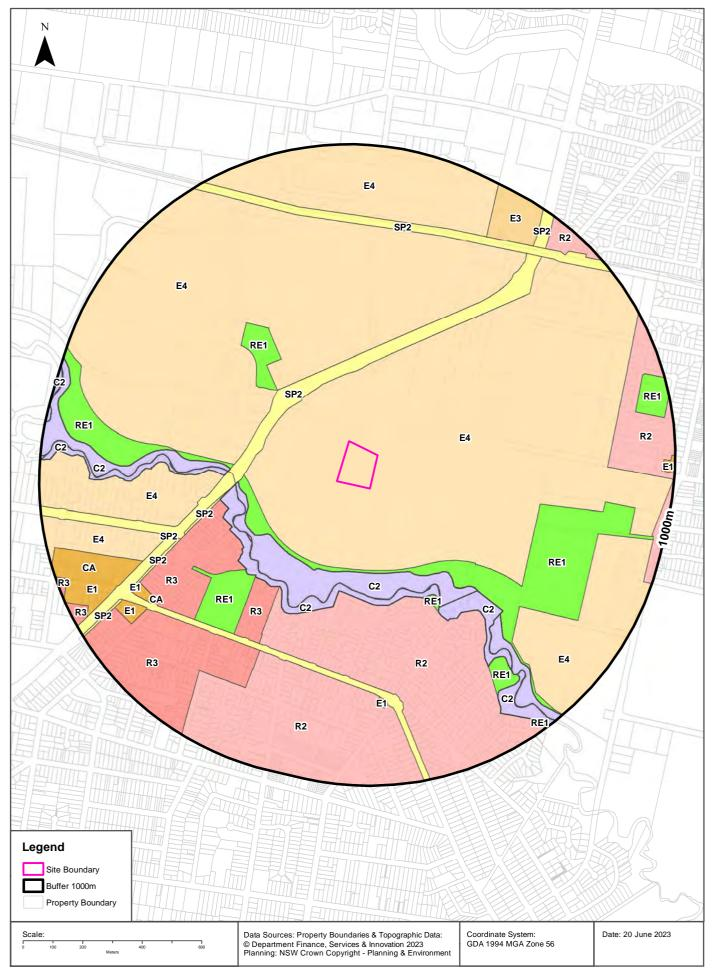
What SEPP State Significant Precincts exist within the dataset buffer?

Map Id	Precinct	EPI Name	Published Date	Commenced Date	Currency Date	Amendment	Distance	Direction
N/A	No records in buffer							

State Environment Planning Policy Data Source: NSW Crown Copyright - Planning & Environment Creative Commons 4.0 © Commonwealth of Australia https://creativecommons.org/licenses/by/4.0/

**EPI Planning Zones** 6 Herbert Place, Smithfield, NSW 2164





# **Environmental Planning Instrument**

6 Herbert Place, Smithfield, NSW 2164

## Land Zoning

What EPI Land Zones exist within the dataset buffer?

Zone	Description	Purpose	EPI Name	Published Date	Commenced Date	Currency Date	Amendment	Distance	Direction
E4	General Industrial		Cumberland Local Environmental Plan 2021	24/02/2023	26/04/2023	12/05/2023	State Environmental Planning Policy Amendment (Land Use Zones) 2023	0m	On-site
SP2	Infrastructure	Classified Road	Cumberland Local Environmental Plan 2021	24/02/2023	26/04/2023	12/05/2023	State Environmental Planning Policy Amendment (Land Use Zones) 2023	209m	North
E4	General Industrial		Cumberland Local Environmental Plan 2021	24/02/2023	26/04/2023	12/05/2023	State Environmental Planning Policy Amendment (Land Use Zones) 2023	255m	North West
RE1	Public Recreation		Cumberland Local Environmental Plan 2021	24/02/2023	26/04/2023	12/05/2023	State Environmental Planning Policy Amendment (Land Use Zones) 2023	271m	South East
C2	Environmental Conservation		Cumberland Local Environmental Plan 2021	24/02/2023	26/04/2023	12/05/2023	State Environmental Planning Policy Amendment (Land Use Zones) 2023	285m	South
RE1	Public Recreation		Cumberland Local Environmental Plan 2021	24/02/2023	26/04/2023	12/05/2023	State Environmental Planning Policy Amendment (Land Use Zones) 2023	297m	North West
C2	Environmental Conservation		Fairfield Local Environmental Plan 2013	28/04/2023	28/04/2023	28/04/2023	Map Amendment No 5	322m	South West
SP2	Infrastructure	Classified Road	Fairfield Local Environmental Plan 2013	28/04/2023	28/04/2023	28/04/2023	Map Amendment No 5	342m	South West
SP2	Infrastructure	Strategic Bus Corridor	Fairfield Local Environmental Plan 2013	28/04/2023	28/04/2023	28/04/2023	Map Amendment No 5	345m	West
RE1	Public Recreation		Cumberland Local Environmental Plan 2021	24/02/2023	26/04/2023	12/05/2023	State Environmental Planning Policy Amendment (Land Use Zones) 2023	351m	West
R2	Low Density Residential		Fairfield Local Environmental Plan 2013	28/04/2023	28/04/2023	28/04/2023	Map Amendment No 5	358m	South

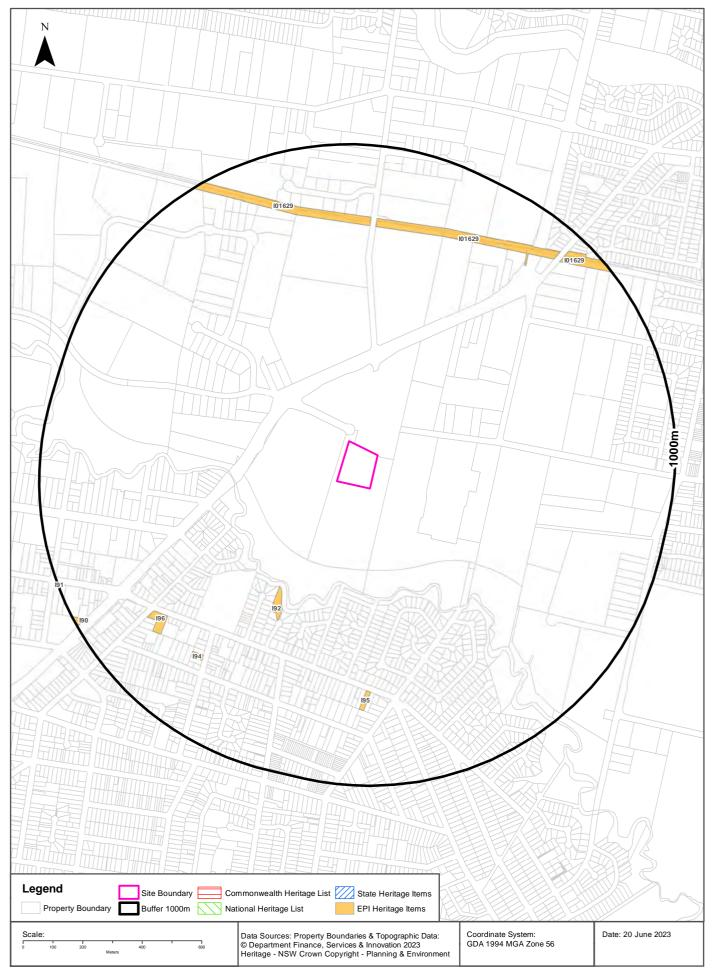
Zone	Description	Purpose	EPI Name	Published Date	Commenced Date	Currency Date	Amendment	Distance	Direction
C2	Environmental Conservation		Cumberland Local Environmental Plan 2021	24/02/2023	26/04/2023	12/05/2023	State Environmental Planning Policy Amendment (Land Use Zones) 2023	362m	West
C2	Environmental Conservation		Fairfield Local Environmental Plan 2013	28/04/2023	28/04/2023	28/04/2023	Map Amendment No 5	369m	West
R3	Medium Density Residential		Fairfield Local Environmental Plan 2013	28/04/2023	28/04/2023	28/04/2023	Map Amendment No 5	375m	South West
E4	General Industrial		Fairfield Local Environmental Plan 2013	28/04/2023	28/04/2023	28/04/2023	Map Amendment No 5	380m	West
R3	Medium Density Residential		Fairfield Local Environmental Plan 2013	28/04/2023	28/04/2023	28/04/2023	Map Amendment No 5	405m	South West
RE1	Public Recreation		Fairfield Local Environmental Plan 2013	28/04/2023	28/04/2023	28/04/2023	Map Amendment No 5	406m	South East
RE1	Public Recreation		Fairfield Local Environmental Plan 2013	28/04/2023	28/04/2023	28/04/2023	Map Amendment No 5	418m	South West
C2	Environmental Conservation		Fairfield Local Environmental Plan 2013	28/04/2023	28/04/2023	28/04/2023	Map Amendment No 5	461m	South East
SP2	Infrastructure	Strategic Bus Corridor	Fairfield Local Environmental Plan 2013	28/04/2023	28/04/2023	28/04/2023	Map Amendment No 5	560m	South West
E4	General Industrial		Fairfield Local Environmental Plan 2013	28/04/2023	28/04/2023	28/04/2023	Map Amendment No 5	600m	West
R2	Low Density Residential		Fairfield Local Environmental Plan 2013	28/04/2023	28/04/2023	28/04/2023	Map Amendment No 5	625m	South
R3	Medium Density Residential		Fairfield Local Environmental Plan 2013	28/04/2023	28/04/2023	28/04/2023	Map Amendment No 5	626m	South West
E4	General Industrial		Cumberland Local Environmental Plan 2021	24/02/2023	26/04/2023	12/05/2023	State Environmental Planning Policy Amendment (Land Use Zones) 2023	639m	South East
E1	Local Centre		Fairfield Local Environmental Plan 2013	28/04/2023	28/04/2023	28/04/2023	Map Amendment No 5	701m	South
CA	Complex Area		Fairfield Local Environmental Plan 2013	28/04/2023	28/04/2023	28/04/2023	Map Amendment No 5	706m	West
E1	Local Centre		Fairfield Local Environmental Plan 2013	28/04/2023	28/04/2023	28/04/2023	Map Amendment No 5	706m	West
RE1	Public Recreation		Fairfield Local Environmental Plan 2013	28/04/2023	28/04/2023	28/04/2023	Map Amendment No 5	708m	South East
CA	Complex Area		Fairfield Local Environmental Plan 2013	28/04/2023	28/04/2023	28/04/2023	Map Amendment No 5	725m	South West
E1	Local Centre		Fairfield Local Environmental Plan 2013	28/04/2023	28/04/2023	28/04/2023	Map Amendment No 5	725m	South West
SP2	Infrastructure	Water Supply System & Strategic Bus Corridor	Cumberland Local Environmental Plan 2021	24/02/2023	26/04/2023	12/05/2023	State Environmental Planning Policy Amendment (Land Use Zones) 2023	729m	North

Zone	Description	Purpose	EPI Name	Published Date	Commenced Date	Currency Date	Amendment	Distance	Direction
E4	General Industrial		Cumberland Local Environmental Plan 2021	24/02/2023	26/04/2023	12/05/2023	State Environmental Planning Policy Amendment (Land Use Zones) 2023	757m	North
E1	Local Centre		Fairfield Local Environmental Plan 2013	28/04/2023	28/04/2023	28/04/2023	Map Amendment No 5	768m	South West
CA	Complex Area		Fairfield Local Environmental Plan 2013	28/04/2023	28/04/2023	28/04/2023	Map Amendment No 5	768m	South West
R2	Low Density Residential		Cumberland Local Environmental Plan 2021	24/02/2023	26/04/2023	12/05/2023	State Environmental Planning Policy Amendment (Land Use Zones) 2023	772m	East
C2	Environmental Conservation		Fairfield Local Environmental Plan 2013	28/04/2023	28/04/2023	28/04/2023	Map Amendment No 5	794m	South East
E3	Productivity Support		Cumberland Local Environmental Plan 2021	24/02/2023	26/04/2023	12/05/2023	State Environmental Planning Policy Amendment (Land Use Zones) 2023	822m	North East
SP2	Infrastructure	Strategic Bus Corridor	Fairfield Local Environmental Plan 2013	28/04/2023	28/04/2023	28/04/2023	Map Amendment No 5	823m	South West
SP2	Infrastructure	Classified Road	Cumberland Local Environmental Plan 2021	24/02/2023	26/04/2023	12/05/2023	State Environmental Planning Policy Amendment (Land Use Zones) 2023	876m	North East
RE1	Public Recreation		Cumberland Local Environmental Plan 2021	24/02/2023	26/04/2023	12/05/2023	State Environmental Planning Policy Amendment (Land Use Zones) 2023	876m	East
R2	Low Density Residential		Cumberland Local Environmental Plan 2021	24/02/2023	26/04/2023	12/05/2023	State Environmental Planning Policy Amendment (Land Use Zones) 2023	894m	North East
R3	Medium Density Residential		Fairfield Local Environmental Plan 2013	28/04/2023	28/04/2023	28/04/2023	Map Amendment No 5	935m	South West
E1	Local Centre		Cumberland Local Environmental Plan 2021	24/02/2023	26/04/2023	12/05/2023	State Environmental Planning Policy Amendment (Land Use Zones) 2023	954m	East
RE1	Public Recreation		Fairfield Local Environmental Plan 2013	28/04/2023	28/04/2023	28/04/2023	Map Amendment No 5	959m	South East

Environmental Planning Instrument Data Source: NSW Crown Copyright - Planning & Environment Creative Commons 4.0 © Commonwealth of Australia https://creativecommons.org/licenses/by/4.0/

### **Heritage Items**





## Heritage

6 Herbert Place, Smithfield, NSW 2164

## **Commonwealth Heritage List**

What are the Commonwealth Heritage List Items located within the dataset buffer?

Place Id	Name	Address	Place File No	Class	Status	Register Date	Distance	Direction
N/A	No records in buffer							

Heritage Data Source: Australian Government Department of the Environment and Energy - Heritage Branch Creative Commons 3.0 © Commonwealth of Australia https://creativecommons.org/licenses/by/3.0/au/deed.en

## **National Heritage List**

What are the National Heritage List Items located within the dataset buffer? Note. Please click on Place Id to activate a hyperlink to online website.

Place Id	Name	Address	Place File No	Class	Status	Register Date	Distance	Direction
N/A	No records in buffer							

Heritage Data Source: Australian Government Department of the Environment and Energy - Heritage Branch Creative Commons 3.0 © Commonwealth of Australia https://creativecommons.org/licenses/by/3.0/au/deed.en

## **State Heritage Register - Curtilages**

#### What are the State Heritage Register Items located within the dataset buffer?

Map Id	Name	Address	LGA	Listing Date	Listing No	Plan No	Distance	Direction
N/A	No records in buffer							

Heritage Data Source: NSW Crown Copyright - Office of Environment & Heritage Creative Commons 4.0 © Commonwealth of Australia https://creativecommons.org/licenses/by/4.0/

### **Environmental Planning Instrument - Heritage**

#### What are the EPI Heritage Items located within the dataset buffer?

Map Id	Name	Classification	Significance	EPI Name	Published Date	Commenced Date	Currency Date	Distance	Direction
192	Mid-Victorian church	Item - General	Local	Fairfield Local Environmental Plan 2013	17/05/2013	31/05/2013	04/09/2020	403m	South West
195	Victorian Georgian house	Item - General	Local	Fairfield Local Environmental Plan 2013	17/05/2013	31/05/2013	04/09/2020	679m	South
196	Victorian cottage	Item - General	Local	Fairfield Local Environmental Plan 2013	17/05/2013	31/05/2013	04/09/2020	727m	South West

Map Id	Name	Classification	Significance	EPI Name	Published Date	Commenced Date	Currency Date	Distance	Direction
101629	Pipehead, Water Supply Canal and Associated Works	Item - General	State	Cumberland Local Environmental Plan 2021	05/11/2021	05/11/2021	05/11/2021	729m	North East
101629	Pipehead, Water Supply Canal and Associated Works	Item - General	State	Cumberland Local Environmental Plan 2021	05/11/2021	05/11/2021	05/11/2021	730m	North
194	Victorian Georgian cottage	Item - General	Local	Fairfield Local Environmental Plan 2013	17/05/2013	31/05/2013	04/09/2020	738m	South West
101629	Pipehead, Water Supply Canal and Associated Works	Item - General	State	Cumberland Local Environmental Plan 2021	05/11/2021	05/11/2021	05/11/2021	891m	North East
190	Church	Item - General	Local	Fairfield Local Environmental Plan 2013	17/05/2013	31/05/2013	04/09/2020	964m	South West
191	Victorian museum building, slab hut and museum collection	Item - General	Local	Fairfield Local Environmental Plan 2013	17/05/2013	31/05/2013	04/09/2020	991m	West

Heritage Data Source: NSW Crown Copyright - Planning & Environment

Creative Commons 4.0 © Commonwealth of Australia https://creativecommons.org/licenses/by/4.0/

## **Natural Hazards**

6 Herbert Place, Smithfield, NSW 2164

## **Bush Fire Prone Land**

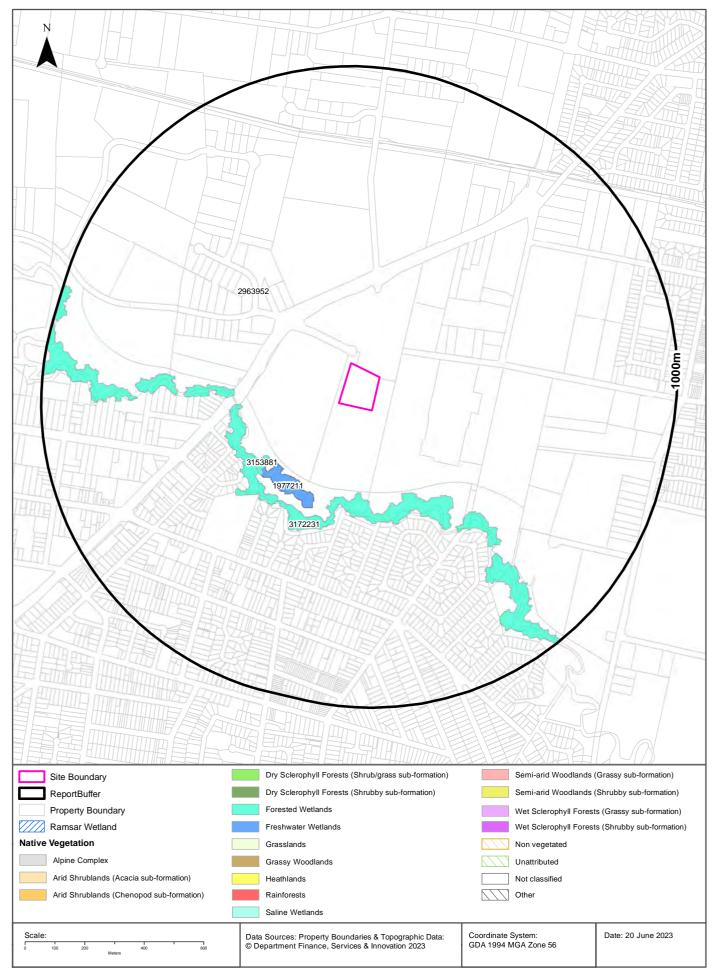
#### What are the nearest Bush Fire Prone Land Categories that exist within the dataset buffer?

Bush Fire Prone Land Category	Distance	Direction
No records in buffer		

NSW Bush Fire Prone Land - © NSW Rural Fire Service under Creative Commons 4.0 International Licence

### **Ecological Constraints - Vegetation & Ramsar Wetlands**





# **Ecological Constraints**

6 Herbert Place, Smithfield, NSW 2164

## **Native Vegetation**

What native vegetation exists within the dataset buffer?

Map ID	Vegetation Formation	Plant Community Type and Vegetation Formation	Vegetation Class	Dist	Dir
2963952	Not classified	(Not classified) Not classified	Not classified	0m	On-site
3172231	Forested Wetlands	(Forested Wetlands) Cumberland Blue Box Riverflat Forest	Coastal Floodplain Wetlands	280m	South
1977211	Freshwater Wetlands	(Freshwater Wetlands) Sydney Creekflat Wetland	Coastal Freshwater Lagoons	287m	South West
3153881	Forested Wetlands	(Forested Wetlands) Coastal Valleys Swamp Oak Riparian Forest	Coastal Floodplain Wetlands	295m	South West

Native Vegetation Type Map : NSW Department of Planning and Environment 2022 Creative Commons Attributions 4.0 © Commonwealth of Australia https://creativecommons.org/licenses/by/4.0/

### **Ramsar Wetlands**

#### What Ramsar Wetland areas exist within the dataset buffer?

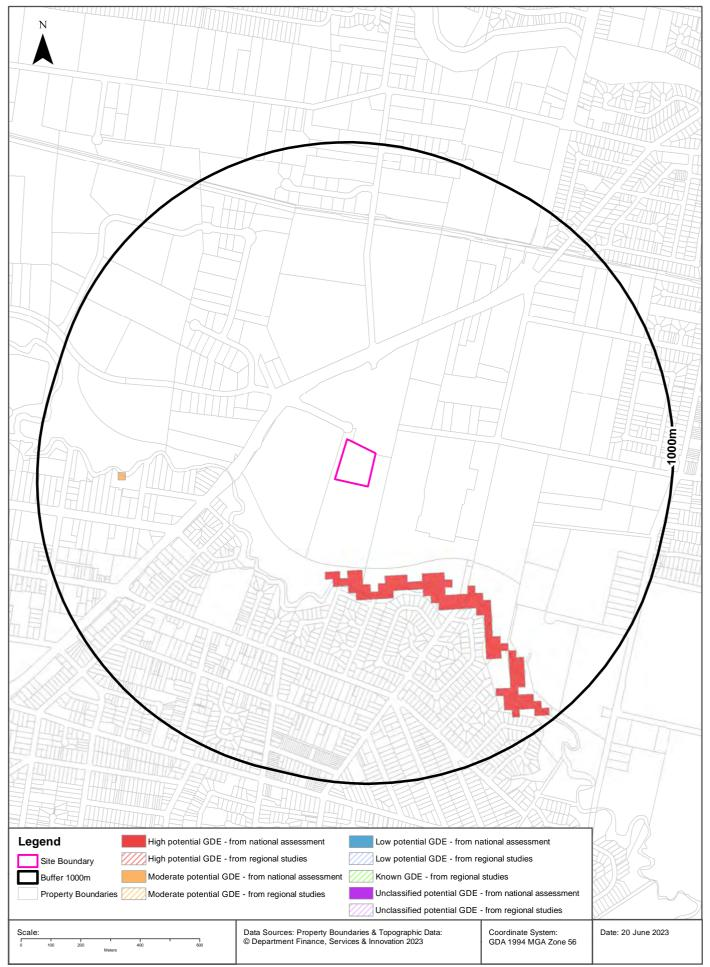
Map Id	Ramsar Name	Wetland Name	Designation Date	Source	Distance	Direction
N/A	No records in buffer					

Ramsar Wetlands Data Source: © Commonwealth of Australia - Department of Agriculture, Water and the Environment

## **Ecological Constraints - Groundwater Dependent Ecosystems Atlas**

6 Herbert Place, Smithfield, NSW 2164





# **Ecological Constraints**

6 Herbert Place, Smithfield, NSW 2164

## **Groundwater Dependent Ecosystems Atlas**

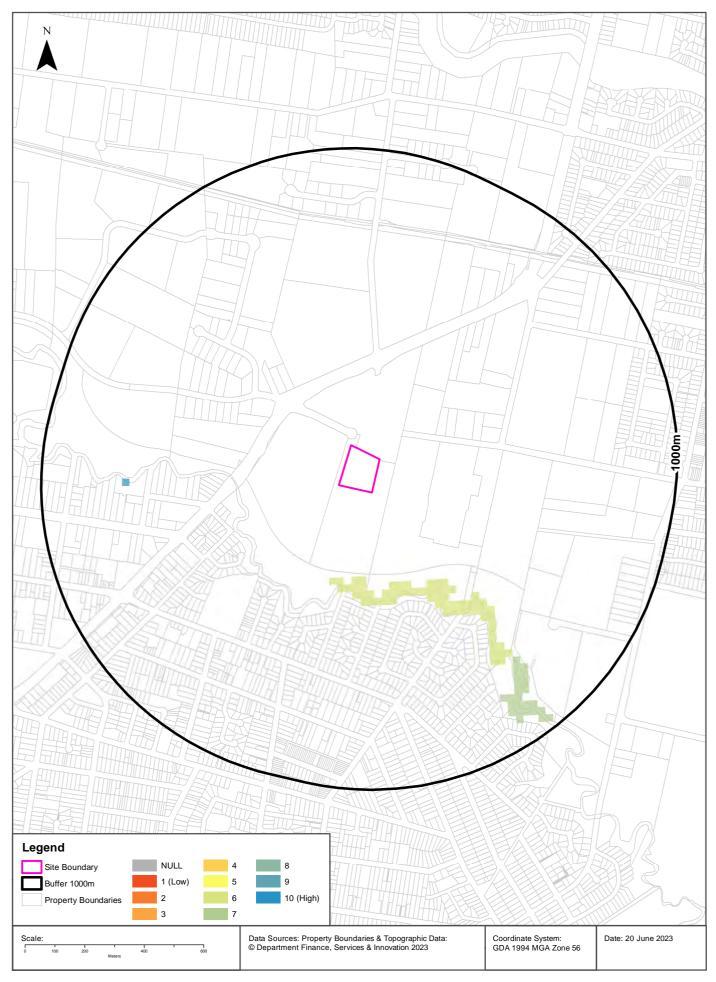
Туре	GDE Potential	Geomorphology	Ecosystem Type	Aquifer Geology	Distance	Direction
Terrestrial	High potential GDE - from national assessment	Undulating to low hilly country, mainly on shale.	Vegetation	Consolidated sedimentary	281m	South East
Terrestrial	Moderate potential GDE - from national assessment	Undulating to low hilly country, mainly on shale.	Vegetation	Consolidated sedimentary	704m	West

Groundwater Dependent Ecosystems Atlas Data Source: The Bureau of Meteorology

 $Creative \ Commons \ 3.0 \ \textcircled{C} \ Commonwealth \ of \ Australia \ http://creative commons.org/licenses/by/3.0/au/deed.en$ 

# **Ecological Constraints - Inflow Dependent Ecosystems Likelihood**

6 Herbert Place, Smithfield, NSW 2164



# **Ecological Constraints**

6 Herbert Place, Smithfield, NSW 2164

# Inflow Dependent Ecosystems Likelihood

Туре	IDE Likelihood	Geomorphology	Ecosystem Type	Aquifer Geology	Distance	Direction
Terrestrial	6	Undulating to low hilly country, mainly on shale.	Vegetation	Consolidated sedimentary	281m	South East
Terrestrial	10	Undulating to low hilly country, mainly on shale.	Vegetation	Consolidated sedimentary	704m	West
Terrestrial	7	Undulating to low hilly country, mainly on shale.	Vegetation	Consolidated sedimentary	726m	South East

Inflow Dependent Ecosystems Likelihood Data Source: The Bureau of Meteorology

Creative Commons 3.0 © Commonwealth of Australia http://creativecommons.org/licenses/by/3.0/au/deed.en

# **Ecological Constraints**

6 Herbert Place, Smithfield, NSW 2164

## **NSW BioNet Atlas**

Species on the NSW BioNet Atlas that have a NSW or federal conservation status, a NSW sensitivity status, or are listed under a migratory species agreement, and are within 10km of the site?

Kingdom	Class	Scientific	Common	NSW Conservation Status	NSW Sensitivity Class	Federal Conservation Status	Migratory Species Agreements
Animalia	Amphibia	Litoria aurea	Green and Golden Bell Frog	Endangered	Not Sensitive	Vulnerable	
Animalia	Aves	Actitis hypoleucos	Common Sandpiper	Not Listed	Not Sensitive	Not Listed	ROKAMBA;CAMBA; JAMBA
Animalia	Aves	Anseranas semipalmata	Magpie Goose	Vulnerable	Not Sensitive	Not Listed	
Animalia	Aves	Anthochaera phrygia	Regent Honeyeater	Critically Endangered	Category 2	Critically Endangered	
Animalia	Aves	Apus pacificus	Fork-tailed Swift	Not Listed	Not Sensitive	Not Listed	Rokamba;camba; Jamba
Animalia	Aves	Ardenna tenuirostris	Short-tailed Shearwater	Not Listed	Not Sensitive	Not Listed	ROKAMBA;CAMBA; JAMBA
Animalia	Aves	Artamus cyanopterus cyanopterus	Dusky Woodswallow	Vulnerable	Not Sensitive	Not Listed	
Animalia	Aves	Botaurus poiciloptilus	Australasian Bittern	Endangered	Not Sensitive	Endangered	
Animalia	Aves	Burhinus grallarius	Bush Stone- curlew	Endangered	Not Sensitive	Not Listed	
Animalia	Aves	Calidris acuminata	Sharp-tailed Sandpiper	Not Listed	Not Sensitive	Not Listed	ROKAMBA;CAMBA; JAMBA
Animalia	Aves	Calidris ferruginea	Curlew Sandpiper	Endangered	Not Sensitive	Critically Endangered	ROKAMBA;CAMBA; JAMBA
Animalia	Aves	Callocephalon fimbriatum	Gang-gang Cockatoo	Vulnerable	Category 3	Endangered	
Animalia	Aves	Calyptorhynchus banksii samueli	Red-tailed Black- Cockatoo (inland subspecies)	Vulnerable	Category 2	Not Listed	
Animalia	Aves	Calyptorhynchus lathami	Glossy Black- Cockatoo	Vulnerable	Category 2	Vulnerable	
Animalia	Aves	Circus assimilis	Spotted Harrier	Vulnerable	Not Sensitive	Not Listed	
Animalia	Aves	Daphoenositta chrysoptera	Varied Sittella	Vulnerable	Not Sensitive	Not Listed	
Animalia	Aves	Epthianura albifrons	White-fronted Chat	Endangered Population, Vulnerable	Not Sensitive	Not Listed	
Animalia	Aves	Falco hypoleucos	Grey Falcon	Vulnerable	Category 2	Vulnerable	
Animalia	Aves	Falco subniger	Black Falcon	Vulnerable	Not Sensitive	Not Listed	
Animalia	Aves	Gallinago hardwickii	Latham's Snipe	Not Listed	Not Sensitive	Not Listed	ROKAMBA;JAMBA
Animalia	Aves	Geophaps scripta scripta	Squatter Pigeon (southern subspecies)	Critically Endangered	Not Sensitive	Vulnerable	
Animalia	Aves	Glossopsitta pusilla	Little Lorikeet	Vulnerable	Not Sensitive	Not Listed	
Animalia	Aves	Haliaeetus leucogaster	White-bellied Sea-Eagle	Vulnerable	Not Sensitive	Not Listed	
Animalia	Aves	Hieraaetus morphnoides	Little Eagle	Vulnerable	Not Sensitive	Not Listed	
Animalia	Aves	Hirundapus caudacutus	White-throated Needletail	Not Listed	Not Sensitive	Vulnerable	ROKAMBA;CAMBA; JAMBA
Animalia	Aves	Hydroprogne caspia	Caspian Tern	Not Listed	Not Sensitive	Not Listed	JAMBA

Kingdom	Class	Scientific	Common	NSW Conservation Status	NSW Sensitivity Class	Federal Conservation Status	Migratory Species Agreements
Animalia	Aves	Ixobrychus flavicollis	Black Bittern	Vulnerable	Not Sensitive	Not Listed	
Animalia	Aves	Lathamus discolor	Swift Parrot	Endangered	Not Sensitive	Critically Endangered	
Animalia	Aves	Limosa lapponica	Bar-tailed Godwit	Not Listed	Not Sensitive	Not Listed	ROKAMBA;CAMBA; JAMBA
Animalia	Aves	Lophochroa leadbeateri	Major Mitchell's Cockatoo	Vulnerable	Category 2	Not Listed	
Animalia	Aves	Lophoictinia isura	Square-tailed Kite	Vulnerable	Category 3	Not Listed	
Animalia	Aves	Melithreptus gularis gularis	Black-chinned Honeyeater (eastern subspecies)	Vulnerable	Not Sensitive	Not Listed	
Animalia	Aves	Motacilla flava	Yellow Wagtail	Not Listed	Not Sensitive	Not Listed	ROKAMBA;CAMBA; JAMBA
Animalia	Aves	Neophema pulchella	Turquoise Parrot	Vulnerable	Category 3	Not Listed	
Animalia	Aves	Ninox connivens	Barking Owl	Vulnerable	Category 3	Not Listed	
Animalia	Aves	Ninox strenua	Powerful Owl	Vulnerable	Category 3	Not Listed	
Animalia	Aves	Onychoprion fuscata	Sooty Tern	Vulnerable	Not Sensitive	Not Listed	
Animalia	Aves	Pandion cristatus	Eastern Osprey	Vulnerable	Category 3	Not Listed	
Animalia	Aves	Petroica boodang	Scarlet Robin	Vulnerable	Not Sensitive	Not Listed	
Animalia	Aves	Pezoporus wallicus wallicus	Eastern Ground Parrot	Vulnerable	Category 3	Not Listed	
Animalia	Aves	Pluvialis squatarola	Grey Plover	Not Listed	Not Sensitive	Not Listed	ROKAMBA;CAMBA; JAMBA
Animalia	Aves	Polytelis anthopeplus monarchoides	Regent Parrot (eastern subspecies)	Endangered	Category 3	Vulnerable	
Animalia	Aves	Polytelis swainsonii	Superb Parrot	Vulnerable	Category 3	Vulnerable	
Animalia	Aves	Thalasseus bergii	Crested Tern	Not Listed	Not Sensitive	Not Listed	JAMBA
Animalia	Aves	Todiramphus chloris	Collared Kingfisher	Vulnerable	Not Sensitive	Not Listed	
Animalia	Aves	Tringa nebularia	Common Greenshank	Not Listed	Not Sensitive	Not Listed	ROKAMBA;CAMBA; JAMBA
Animalia	Aves	Tyto novaehollandiae	Masked Owl	Vulnerable	Category 3	Not Listed	
Animalia	Aves	Tyto tenebricosa	Sooty Owl	Vulnerable	Category 3	Not Listed	
Animalia	Gastropoda	Meridolum corneovirens	Cumberland Plain Land Snail	Endangered	Not Sensitive	Not Listed	
Animalia	Gastropoda	Pommerhelix duralensis	Dural Land Snail	Endangered	Not Sensitive	Endangered	
Animalia	Mammalia	Cercartetus	Eastern Pygmy- possum	Vulnerable	Not Sensitive	Not Listed	
Animalia	Mammalia	Chalinolobus dwyeri	Large-eared Pied Bat	Vulnerable	Not Sensitive	Vulnerable	
Animalia	Mammalia	Dasyurus	Spotted-tailed	Vulnerable	Not Sensitive	Endangered	
Animalia	Mammalia	maculatus Falsistrellus	Quoll Eastern False	Vulnerable	Not Sensitive	Not Listed	
Animalia	Mammalia	tasmaniensis Micronomus	Pipistrelle Eastern Coastal	Vulnerable	Not Sensitive	Not Listed	
Animalia	Mammalia	norfolkensis Miniopterus	Free-tailed Bat Little Bent-winged	Vulnerable	Not Sensitive	Not Listed	
Animalia	Mammalia	australis Miniopterus orianae	Bat Large Bent- winged Bat	Vulnerable	Not Sensitive	Not Listed	
Animalia	Mammalia	oceanensis Myotis macropus	Southern Myotis	Vulnerable	Not Sensitive	Not Listed	
Animalia	Mammalia	Phascogale	Brush-tailed	Vulnerable	Not Sensitive	Not Listed	

Kingdom	Class	Scientific	Common	NSW Conservation Status	NSW Sensitivity Class	Federal Conservation Status	Migratory Species Agreements
Animalia	Mammalia	Phascolarctos cinereus	Koala	Endangered	Not Sensitive	Endangered	
Animalia	Mammalia	Pteropus poliocephalus	Grey-headed Flying-fox	Vulnerable	Not Sensitive	Vulnerable	
Animalia	Mammalia	Saccolaimus flaviventris	Yellow-bellied Sheathtail-bat	Vulnerable	Not Sensitive	Not Listed	
Animalia	Mammalia	Scoteanax rueppellii	Greater Broad- nosed Bat	Vulnerable	Not Sensitive	Not Listed	
Animalia	Mammalia	Vespadelus troughtoni	Eastern Cave Bat	Vulnerable	Not Sensitive	Not Listed	
Animalia	Reptilia	Aspidites ramsayi	Woma	Vulnerable	Not Sensitive	Not Listed	
Animalia	Reptilia	Caretta caretta	Loggerhead Turtle	Endangered	Not Sensitive	Endangered	
Animalia	Reptilia	Chelonia mydas	Green Turtle	Vulnerable	Not Sensitive	Vulnerable	
Animalia	Reptilia	Uvidicolus sphyrurus	Border Thick- tailed Gecko	Vulnerable	Not Sensitive	Vulnerable	
Plantae	Flora	Acacia pubescens	Downy Wattle	Vulnerable	Not Sensitive	Vulnerable	
Plantae	Flora	Callistemon linearifolius	Netted Bottle Brush	Vulnerable	Category 3	Not Listed	
Plantae	Flora	Cynanchum elegans	White-flowered Wax Plant	Endangered	Not Sensitive	Endangered	
Plantae	Flora	Davidsonia jerseyana	Davidson's Plum	Endangered	Category 2	Endangered	
Plantae	Flora	Diuris aequalis	Buttercup Doubletail	Endangered	Category 2	Vulnerable	
Plantae	Flora	Epacris purpurascens var. purpurascens		Vulnerable	Not Sensitive	Not Listed	
Plantae	Flora	Eucalyptus leucoxylon subsp. pruinosa	Yellow Gum	Vulnerable	Not Sensitive	Not Listed	
Plantae	Flora	Eucalyptus nicholii	Narrow-leaved Black Peppermint	Vulnerable	Not Sensitive	Vulnerable	
Plantae	Flora	Eucalyptus scoparia	Wallangarra White Gum	Endangered	Not Sensitive	Vulnerable	
Plantae	Flora	Grammitis stenophylla	Narrow-leaf Finger Fern	Endangered	Category 3	Not Listed	
Plantae	Flora	Grevillea beadleana	Beadle's Grevillea	Endangered	Category 3	Endangered	
Plantae	Flora	Grevillea juniperina subsp. juniperina	Juniper-leaved Grevillea	Vulnerable	Not Sensitive	Not Listed	
Plantae	Flora	Hibbertia fumana		Critically Endangered	Not Sensitive	Not Listed	
Plantae	Flora	Hibbertia puberula		Endangered	Not Sensitive	Not Listed	
Plantae	Flora	Hibbertia sp. Bankstown		Critically Endangered	Not Sensitive	Critically Endangered	
Plantae	Flora	Isotoma fluviatilis subsp. fluviatilis		Not Listed	Category 3	Extinct	
Plantae	Flora	Macadamia	Macadamia Nut	Not Listed	Not Sensitive	Vulnerable	
Plantae	Flora	Macadamia tetraphylla	Rough-shelled Bush Nut	Vulnerable	Not Sensitive	Vulnerable	
Plantae	Flora	Marsdenia viridiflora subsp. viridiflora	Native Pear	Endangered Population	Not Sensitive	Not Listed	
Plantae	Flora	Persoonia nutans	Nodding Geebung	Endangered	Not Sensitive	Endangered	
Plantae	Flora	Pimelea curviflora var. curviflora	5	Vulnerable	Not Sensitive	Vulnerable	
Plantae	Flora	Pimelea spicata	Spiked Rice- flower	Endangered	Not Sensitive	Endangered	
Plantae	Flora	Pomaderris brunnea	Brown Pomaderris	Endangered	Not Sensitive	Vulnerable	
Plantae	Flora	Pomaderris prunifolia	Plum-leaf Pomaderris	Endangered Population	Not Sensitive	Not Listed	

Kingdom	Class	Scientific	Common	NSW Conservation Status	NSW Sensitivity Class	Federal Conservation Status	Migratory Species Agreements
Plantae	Flora	Pterostylis saxicola	Sydney Plains Greenhood	Endangered	Category 2	Endangered	
Plantae	Flora	Pultenaea parviflora		Endangered	Not Sensitive	Vulnerable	
Plantae	Flora	Pultenaea pedunculata	Matted Bush-pea	Endangered	Not Sensitive	Not Listed	
Plantae	Flora	Rhodamnia rubescens	Scrub Turpentine	Critically Endangered	Not Sensitive	Critically Endangered	
Plantae	Flora	Syzygium paniculatum	Magenta Lilly Pilly	Endangered	Not Sensitive	Vulnerable	
Plantae	Flora	Tetratheca glandulosa		Vulnerable	Not Sensitive	Not Listed	
Plantae	Flora	Triplarina imbricata	Creek Triplarina	Endangered	Not Sensitive	Endangered	
Plantae	Flora	Wahlenbergia multicaulis	Tadgell's Bluebell	Endangered Population	Not Sensitive	Not Listed	
Plantae	Flora	Wilsonia backhousei	Narrow-leafed Wilsonia	Vulnerable	Not Sensitive	Not Listed	

Data does not include NSW category 1 sensitive species.

NSW BioNet: © State of NSW and Office of Environment and Heritage

# **Location Confidences**

Where Lotsearch has had to georeference features from supplied addresses, a location confidence has been assigned to the data record. This indicates a confidence to the positional accuracy of the feature. Where applicable, a code is given under the field heading "LC" or "LocConf". These codes lookup to the following location confidences:

LC Code	Location Confidence
Premise Match	Georeferenced to the site location / premise or part of site
Area Match	Georeferenced to an approximate or general area
Road Match	Georeferenced to a road or rail corridor
Road Intersection	Georeferenced to a road intersection
Buffered Point	A point feature buffered to x metres
Adjacent Match	Land adjacent to a georeferenced feature
Network of Features	Georeferenced to a network of features
Suburb Match	Georeferenced to a suburb boundary
As Supplied	Spatial data supplied by provider

#### **USE OF REPORT - APPLICABLE TERMS**

The following terms apply to any person (End User) who is given the Report by the person who purchased the Report from Lotsearch Pty Ltd (ABN: 89 600 168 018) (Lotsearch) or who otherwise has access to the Report (Terms). The contract terms that apply between Lotsearch and the purchaser of the Report are specified in the order form pursuant to which the Report was ordered and the terms set out below are of no effect as between Lotsearch and the purchaser of the Report.

- 1. End User acknowledges and agrees that:
  - (a) the Report is compiled from or using content (**Third Party Content**) which is comprised of:
    - (i) content provided to Lotsearch by third party content suppliers with whom Lotsearch has contractual arrangements or content which is freely available or methodologies licensed to Lotsearch by third parties with whom Lotsearch has contractual arrangements (**Third Party Content Suppliers**); and
    - (ii) content which is derived from content described in paragraph (i);
  - (b) Neither Lotsearch nor Third Party Content Suppliers takes any responsibility for or give any warranty in relation to the accuracy or completeness of any Third Party Content included in the Report including any contaminated land assessment or other assessment included as part of a Report;
  - (c) the Third Party Content Suppliers do not constitute an exhaustive set of all repositories or sources of information available in relation to the property which is the subject of the Report (**Property**) and accordingly neither Lotsearch nor Third Party Content Suppliers gives any warranty in relation to the accuracy or completeness of the Third Party Content incorporated into the report including any contaminated land assessment or other assessment included as part of a Report;
  - (d) Reports are generated at a point in time (as specified by the date/time stamp appearing on the Report) and accordingly the Report is based on the information available at that point in time and Lotsearch is not obliged to undertake any additional reporting to take into consideration any information that may become available between the point in time specified by the date/time stamp and the date on which the Report was provided by Lotsearch to the purchaser of the Report;
  - (e) Reports must be used or reproduced in their entirety and End User must not reproduce or make available to other persons only parts of the Report;
  - (f) Lotsearch has not undertaken any physical inspection of the property;
  - (g) neither Lotsearch nor Third Party Content Suppliers warrants that all land uses or features whether past or current are identified in the Report;
  - (h) the Report does not include any information relating to the actual state or condition of the Property;
  - (i) the Report should not be used or taken to indicate or exclude actual fitness or unfitness of Land or Property for any particular purpose
  - (j) the Report should not be relied upon for determining saleability or value or making any other decisions in relation to the Property and in particular should not be taken to be a rating or assessment of the desirability or market value of the property or its features; and
  - (k) the End User should undertake its own inspections of the Land or Property to satisfy itself that there are no defects or failures
- 2. The End User may not make the Report or any copies or extracts of the report or any part of it available to any other person. If End User wishes to provide the Report to any other person or make extracts or copies of the Report, it must contact the purchaser of the Report before doing so to ensure the proposed use is consistent with the contract terms between Lotsearch and the purchaser.
- 3. Neither Lotsearch (nor any of its officers, employees or agents) nor any of its Third Party Content Suppliers will have any liability to End User or any person to whom End User provides the Report and End User must not represent that Lotsearch or any of its Third Party Content Suppliers accepts liability to any such person or make any other representation to any such person on behalf of Lotsearch or any Third Party Content Supplier.
- 4. The End User hereby to the maximum extent permitted by law:
  - (a) acknowledges that the Lotsearch (nor any of its officers, employees or agents), nor any of its Third Party Content Supplier have any liability to it under or in connection with the

Report or these Terms;

- (b) waives any right it may have to claim against Third Party Content Supplier in connection with the Report, or the negotiation of, entry into, performance of, or termination of these Terms; and
- (c) releases each Third Party Content Supplier from any claim it may have otherwise had in connection with the Report, or the negotiation of, entry into, performance of, or termination of these Terms.
- 5. The End User acknowledges that any Third Party Supplier shall be entitled to plead the benefits conferred on it under clause 4, despite not being a party to these terms.
- 6. End User must not remove any copyright notices, trade marks, digital rights management information, other embedded information, disclaimers or limitations from the Report or authorise any person to do so.
- 7. End User acknowledges and agrees that Lotsearch and Third Party Content Suppliers retain ownership of all copyright, patent, design right (registered or unregistered), trade marks (registered or unregistered), database right or other data right, moral right or know how or any other intellectual property right in any Report or any other item, information or data included in or provided as part of a Report.
- 8. To the extent permitted by law and subject to paragraph 9, all implied terms, representations and warranties whether statutory or otherwise relating to the subject matter of these Terms other than as expressly set out in these Terms are excluded.
- 9. Subject to paragraph 6, Lotsearch excludes liability to End User for loss or damage of any kind, however caused, due to Lotsearch's negligence, breach of contract, breach of any law, in equity, under indemnities or otherwise, arising out of all acts, omissions and events whenever occurring.
- 10. Lotsearch acknowledges that if, under applicable State, Territory or Commonwealth law, End User is a consumer certain rights may be conferred on End User which cannot be excluded, restricted or modified. If so, and if that law applies to Lotsearch, then, Lotsearch's liability is limited to the greater of an amount equal to the cost of resupplying the Report and the maximum extent permitted under applicable laws.
- 11. Subject to paragraph 9, neither Lotsearch nor the End User is liable to the other for:
  - (a) any indirect, incidental, consequential, special or exemplary damages arising out of or in relation to the Report or these Terms; or
  - (b) any loss of profit, loss of revenue, loss of interest, loss of data, loss of goodwill or loss of business opportunities, business interruption arising directly or indirectly out of or in relation to the Report or these Terms,

irrespective of how that liability arises including in contract or tort, liability under indemnity or for any other common law, equitable or statutory cause of action or otherwise.

12. These Terms are subject to New South Wales law.

# **Appendix B**

Appendix B - Meteorology

### Mean Maximum Temperature (degrees Celsius)

### HORSLEY PARK EQUESTRIAN CENTRE AWS

Station Number: 067119 · State: NSW · Opened: 1997 · Status: Open · Latitude: 33.85°S · Longitude: 150.86°E · Elevation: 100 m

Year	Jan	Feb	Mar	Apr	May	Jun	Jul	Aug	Sep	Oct	Nov	Dec	Annual
1997									20.0	25.3	29.0	31.0	
1998	31.0	32.4	30.6	24.7	19.6	17.4	15.7	17.8	22.5	24.6	23.3	28.5	24.0
1999	30.5	27.5	27.3	22.0	21.3	17.6	17.1	18.8	21.5	23.7	23.7	25.8	23.1
2000	26.2	30.2	26.0	22.6	19.2	16.7	17.6	18.3	23.7	23.4	24.4	29.3	23.1
2001	30.6	28.9	25.4	24.1	19.4	18.9	17.1	18.8	22.7	24.4	24.9	28.9	23.7
2002	29.0	25.8	26.1	24.6	19.6	17.9	17.9	19.8	24.0	26.8	29.3	29.0	24.1
2003	30.9	29.2	25.7	22.7	20.1	18.6	17.0	18.7	22.2	22.1	25.5	26.1	23.2
2004	30.8	30.7	27.0	24.7	21.0	19.4	17.4	19.7	22.4	23.4	26.4	27.6	24.2
2005	29.4	28.8	25.3	26.0	20.9	18.7	18.4	19.8	21.7	25.4	27.1	31.4	24.4
2006	28.8	30.3	27.5	24.7	20.7	16.7	17.5	19.7	23.5	25.8	27.7	27.6	24.2
2007	30.8	28.9	26.8	23.3	22.1	15.9	16.4	19.7	21.5	27.1	25.3	25.9	23.6
2008	28.0	25.2	26.4	21.1	20.3	18.0	16.5	17.2	22.1	24.7	24.9	28.0	22.7
2009	32.0	27.9	26.9	22.3	20.2	17.1	17.3	20.9	23.5	22.3	29.4	28.9	24.1
2010	30.6	28.9	27.2	24.8	20.5	17.4	16.7	17.7	21.0	22.8	25.2	27.3	23.3
2011	30.3	30.5	27.0	22.2	19.1	17.2	16.5	19.1	22.0	22.8	27.0	23.3	23.1
2012	27.2	26.3	25.0	23.4	20.0	16.7	16.7	19.5	23.2	24.8	26.3	28.5	23.1
2013	30.6	27.3	27.0	23.9	20.4	17.0	18.3	20.5	25.2	27.4	25.9	29.1	24.4
2014	30.1	28.0	26.7	23.8	22.0	18.5	18.3	18.2	21.5	26.4	28.2	27.9	24.1
2015	28.8	27.7	27.2	22.6	19.8	17.5	16.4	19.0	21.1	26.9	27.1	28.6	23.6
2016	28.3	29.6	28.8	26.0	23.1	18.0	18.1	18.5	21.1	24.2	28.8	30.8	24.6
2017	32.5	30.8	26.0	23.5	20.8	17.7	18.2	19.0	24.1	25.8	25.8	31.6	24.7
2018	32.6	30.2	28.2	27.6	22.1	17.4	19.4	19.0	22.0	23.2	26.2	29.6	24.8
2019	32.8	29.6	27.8	24.9	21.9	17.9	18.6	19.4	22.6	26.2	29.4	31.4	25.2
2020	31.0	27.9	25.3	23.7	19.5	18.0	17.4	18.4	22.4	25.0	27.3	26.6	23.5
2021	28.4	26.5	25.1	23.7	20.2	17.3	17.3	20.1	22.4	24.4	22.8	26.7	22.9
2022	27.9	26.8	24.7	23.4	20.4	17.4	16.1	19.0	19.9	22.0	24.1	26.3	22.3
2023	27.7	28.9	28.3	22.8	19.8								

Quality control: 12.3 Done & acceptable, 12.3 Not completed or unknown



### Mean Maximum Temperature (degrees Celsius)

### HORSLEY PARK EQUESTRIAN CENTRE AWS

Station Number: 067119 · State: NSW · Opened: 1997 · Status: Open · Latitude: 33.85°S · Longitude: 150.86°E · Elevation: 100 m

	Jan	Feb	Mar	Apr	May	Jun	Jul	Aug	Sep	Oct	Nov	Dec	Annual
Mean	29.9	28.6	26.7	23.8	20.5	17.6	17.4	19.1	22.3	24.7	26.3	28.3	23.8
Lowest	26.2	25.2	24.7	21.1	19.1	15.9	15.7	17.2	19.9	22.0	22.8	23.3	22.3
5th percentile	27.3	25.9	25.0	22.0	19.2	16.7	16.2	17.7	20.2	22.1	23.4	25.8	22.7
10th percentile	27.8	26.4	25.2	22.2	19.5	16.7	16.4	18.0	21.0	22.5	23.9	26.0	23.0
Median	30.4	28.9	26.9	23.7	20.4	17.5	17.3	19.0	22.3	24.6	26.2	28.5	23.7
90th percentile	32.2	30.6	28.2	25.5	22.0	18.7	18.4	20.0	23.9	26.9	29.1	31.2	24.6
95th percentile	32.6	30.8	28.7	26.0	22.1	18.9	18.6	20.4	24.1	27.0	29.4	31.4	24.8
Highest	32.8	32.4	30.6	27.6	23.1	19.4	19.4	20.9	25.2	27.4	29.4	31.6	25.2

### Statistics for this station calculated over all years of data

#### 1) Calculation of statistics

Summary statistics, other than the Highest and Lowest values, are only calculated if there are at least 20 years of data available.

#### 2) Gaps and missing data

Gaps may be caused by a damaged instrument, a temporary change to the site operation, or due to the absence or illness of an observer.

3) Further information

http://www.bom.gov.au/climate/cdo/about/about-airtemp-data.shtml.



Product code: IDCJAC0002 reference: 97207930 Created on Mon 26 Jun 2023 16:46:35 PM AEST

### Monthly Rainfall (millimetres)

### HORSLEY PARK EQUESTRIAN CENTRE AWS

Station Number: 067119 · State: NSW · Opened: 1997 · Status: Open · Latitude: 33.85°S · Longitude: 150.86°E · Elevation: 100 m

Year	Jan	Feb	Mar	Apr	May	Jun	Jul	Aug	Sep	Oct	Nov	Dec	Annual
1997										46.2	297.2	25.2	
1998	122.8	25.2	20.6	150.8	170.4	67.4	74.2	157.0	47.4	23.0	72.4	30.8	962.0
1999	107.2	193.0	48.4	98.2	37.4	36.8	122.2	57.4	22.0	176.4	57.2	111.8	1068.0
2000	28.6	9.0	212.2	68.4	16.6	21.8	18.8	13.0	31.4	49.0	46.8	63.8	579.4
2001	5.2	24.6	2.4	79.4	55.6	1.6	63.0	29.8	22.2	33.2	48.2	13.6	378.8
2002	75.8	263.2	84.2	30.8	46.6	13.6	12.0	3.4	6.2	1.8	9.8	50.2	597.6
2003	25.4	94.4	96.4	64.2	182.0	29.2	25.4	22.2	6.0	85.0	58.6	44.8	733.6
2004	64.2	92.2	30.4	58.0	11.4	12.4	23.2	26.8	38.0	203.2	59.0	81.8	700.6
2005	79.0	72.8	60.8	17.2	33.8	50.2	39.0	1.6	37.0	53.6	32.0	6.8	483.8
2006	111.2	86.8	23.8	3.4	14.6	56.8	36.4	32.6	124.8	4.6	28.8	68.0	591.8
2007	26.8	131.6	104.4	59.0	21.6	298.2	35.0	71.4	19.8	12.2	194.0	97.2	1071.2
2008	106.0	268.2	78.0	67.0	3.2	118.6	26.0	21.8	45.6	34.0	68.4	82.4	919.2
2009	27.4	150.6	53.8	122.8	77.0	52.2	22.6	3.0	13.8	79.8	21.2	65.8	690.0
2010	25.2	133.2	32.4	16.2	63.4	83.6	37.4	26.6	58.8	62.0	95.6	79.2	713.6
2011	<i>39</i> .8	18.4	49.6	67.2	14.0	49.8	76.2	32.4	82.8	64.0	156.2	105.2	755.6
2012	135.0	189.4	187.6	169.0	13.2	102.2	22.6	8.6	19.4	37.0	50.8	39.0	<i>973</i> .8
2013	141.6	155.0	71.8	57.8	42.6	122.4	11.4	8.6	22.0	6.4	146.8	33.6	820.0
2014	16.2	67.8	142.4	45.2	9.2	1.0	9.0	123.0	16.8	63.0	49.6	172.6	715.8
2015	142.4	34.6	39.0	298.2	64.0	58.8	34.8	55.0	14.0	48.4	118.6	59.0	966.8
2016	254.6	28.4	19.8	14.8	12.8	280.4	60.2	78.4	53.0	14.4	14.2	61.4	892.4
2017	37.6	134.8	254.0	38.4	11.8	84.6	0.0	12.0	1.6	50.2	22.6	37.8	685.4
2018	17.6	74.4	25.6	9.6	11.4	49.0	0.8	4.8	54.0	145.8	80.8	129.8	603.6
2019	72.6	32.2	194.0	10.6	10.2	52.0	24.0	20.6	90.8	30.8	22.6	2.4	562.8
2020	34.0	461.8	118.2	53.4	59.2	28.0	135.4	68.6	26.2	142.2	42.8	113.6	1283.4
2021	65.2	97.2	317.6	7.4	46.6	41.4	13.0	60.0	19.4	53.6	176.8	78.8	977.0
2022	97.2	272.6		124.0	88.0	2.8	401.6	11.8	85.2	150.8	40.8	15.4	
2023	97.6	91.0	46.6	62.6	18.0								

Quality control: 12.3 Done & acceptable, 12.3 Not completed or unknown



### Monthly Rainfall (millimetres)

### HORSLEY PARK EQUESTRIAN CENTRE AWS

Station Number: 067119 · State: NSW · Opened: 1997 · Status: Open · Latitude: 33.85°S · Longitude: 150.86°E · Elevation: 100 m

	Jan	Feb	Mar	Apr	May	Jun	Jul	Aug	Sep	Oct	Nov	Dec	Annual
Mean	75.2	123.2	92.6	69.0	43.6	68.6	53.0	38.0	38.3	64.3	77.4	64.2	780.3
Lowest	5.2	9.0	2.4	3.4	3.2	1.0	0.0	1.6	1.6	1.8	9.8	2.4	378.8
5th percentile	16.5	20.0	20.0	7.9	9.4	1.8	2.4	3.1	6.0	5.1	15.9	8.5	495.7
10th percentile	21.4	24.9	21.9	10.1	10.8	6.6	10.0	4.0	9.2	9.3	21.9	14.5	567.8
Median	68.9	93.3	60.8	58.5	27.7	50.2	26.0	26.6	26.2	49.6	54.0	62.6	724.7
90th percentile	138.3	265.7	204.9	137.4	82.5	120.9	103.8	75.6	84.2	148.3	166.5	112.7	1040.7
95th percentile	142.2	271.5	245.6	164.4	149.8	248.8	132.8	114.1	89.7	170.0	189.7	125.8	1070.7
Highest	254.6	461.8	317.6	298.2	182.0	298.2	401.6	157.0	124.8	203.2	297.2	172.6	1283.4

### Statistics for this station calculated over all years of data

1) Calculation of statistics

Summary statistics, other than the Highest and Lowest values, are only calculated if there are at least 20 years of data available.

2) Gaps and missing data

Gaps may be caused by a damaged instrument, a temporary change to the site operation, or due to the absence or illness of an observer.

3) Further information

http://www.bom.gov.au/climate/cdo/about/about-rain-data.shtml.



Product code: IDCJAC0001 reference: 97208027 Created on Mon 26 Jun 2023 16:50:10 PM AEST

© Copyright Commonwealth of Australia 2023, Bureau of Meteorology. Prepared using Climate Data Online, Bureau of Meteorology http://www.bom.gov.au/climate/data. Contact us using details on http://www.bom.gov.au/climate/how/contacts.shtml. We have taken all due care but cannot provide any warranty nor accept any liability for this information. http://www.bom.gov.au/other/copyright.shtml

# **Appendix C**

# Appendix C – Planning Certificates

www.arcadis.com 30178302-R02\_lberdrola\_Smithfield-BESS\_PSI



#### APPLICANT: Ms E Munday 25/100 Mount Street NORTH SYDNEY NSW 2060

#### PLANNING CERTIFICATE

Issued under section 10.7(2) & (5) Environmental Planning and Assessment Act 1979

Property:	6 Herbert Place SMITHFIELD NSW 2164
Title:	Lot 33 DP 850596
Land No:	116002
Certificate No:	PC2023/2691
Certificate Date:	19/06/2023
Applicant's Ref:	LS045045

Welcome Belong Succeed

#### SECTION 10.7(2)

In accordance with the requirements of section 10.7(2) of the Environmental Planning and Assessment Act (1979) ("the Act"), the following prescribed matters relate to the land at the date of this certificate.

#### ITEM 1 - Names of relevant planning instruments and DCPs

# 1. The following environmental planning instruments apply to the carrying out of development on the land:

Cumberland Local Environmental Plan 2021

State Environmental Planning Policy (Biodiversity and Conservation) 2021 State Environmental Planning Policy (Exempt and Complying Development Codes) 2008 State Environmental Planning Policy (Housing) 2021 State Environmental Planning Policy (Industry and Employment) 2021 State Environmental Planning Policy (Planning Systems) 2021 State Environmental Planning Policy (Primary Production) 2021 State Environmental Planning Policy (Resilience and Hazards) 2021 State Environmental Planning Policy (Resource and Energy) 2021 State Environmental Planning Policy (Transport and Infrastructure) 2021 State Environmental Planning Policy No. 65 - Design Quality of Residential Flat Development State Environmental Planning Policy - Building Sustainability Index: BASIX 2004

The following development control plan apply to the carrying out of development on the land:

Cumberland Development Control Plan 2021

2. The following proposed environmental planning instruments and development control plans apply to the carrying out of development on the land and are or have been the subject of community consultation or on public exhibition under the Environmental Planning and Assessment Act 1979:

No proposed environmental planning instruments apply

No proposed development control plans apply

**In this item** - proposed environmental planning instrument means a draft environmental planning instrument and includes a planning proposal for a local environmental plan.

#### ITEM 2 - Zoning and land use under relevant planning instruments

1. (a) Zoning details in the environmental planning instruments identified in ITEM 1(1) above

#### Zone E4 General Industrial

#### 1. Objectives of zone

- To provide a range of industrial, warehouse, logistics and related land uses.
- To ensure the efficient and viable use of land for industrial uses.
- To minimise any adverse effect of industry on other land uses.
- To encourage employment opportunities.
- To enable limited non-industrial land uses that provide facilities and services to meet the needs of businesses and workers.

## 2. Permitted without consent

Nil

#### 3. Permitted with consent

entre-based child care facilities; Depots; Food and drink premises; Freight transport facilities; Garden centres; General industries; Goods repair and reuse premises; Hardware and building supplies; Industrial retail outlets; Industrial training facilities; Kiosks; Landscaping material supplies; Light industries; Liquid fuel depots; Local distribution premises; Markets; Neighbourhood shops; Oyster aquaculture; Plant nurseries; Rural supplies; school based childcare; Take away food and drink premises; Tank-based aquaculture; Timber yards; Warehouse or distribution centres; Any other development not specified in item 2 or 4

#### 4. Prohibited

Agriculture; Air transport facilities; Airstrips; Amusement centres; Animal boarding or training establishments; Boat launching ramps; Boat sheds; Camping grounds; Car parks; Caravan parks; Cemeteries; Charter and tourism boating facilities; Commercial premises; Correctional centres; Crematoria; Early education and care facilities; Eco-tourist facilities; Educational establishments; Entertainment facilities; Environmental facilities; Exhibition homes; Exhibition villages; Extractive industries; Farm buildings; Forestry; Function centres; Health services facilities; Heavy industrial storage establishments; Helipads; Highway service centres; Home businesses; Home occupations; Home occupations (sex services); Industries; Information and education facilities; Jetties; Marinas; Mooring pens; Moorings; Open cut mining; Recreation facilities (major); Registered clubs; Research stations; Residential accommodation; Restricted premises; Rural industries; Tourist and visitor accommodation; Veterinary hospitals; Water recreation structures; Water supply systems; Wharf or boating facilities

#### (b) Additional permitted uses

No additional uses apply

(c) Are there development standards applying to the land, which fix minimum land dimensions for the erection of a dwelling house on the land?

No fixed minimum land dimensions apply to this land

(d) Is the land within an area of outstanding biodiversity value under the Biodiversity Conservation Act 2016?

The land is not within an area of outstanding biodiversity value (Biodiversity Conservation Act 2016).

(e) Is the land within a heritage conservation area?

The land is not within a heritage conservation area

(f) Is there a heritage item situated on the land?

There are no heritage items situated on the land

2. (a) Zoning details in the proposed environmental planning instruments identified in ITEM 1(2) above

No draft zoning applies to the land

#### (b) Additional permitted uses

No draft additional uses apply

(c) Are there development standards applying to the land, which fix minimum land dimensions for the erection of a dwelling house on the land?

No fixed minimum land dimensions apply to the land under a draft environmental planning instrument

(d) Is the land within an area of outstanding biodiversity value under the Biodiversity Conservation Act 2016?

The land is not within an area of outstanding biodiversity value (Biodiversity Conservation Act 2016) under a draft environmental planning instrument.

#### (e) Is the land within a draft heritage conservation area?

The land is not within a draft heritage conservation area

#### (f) Is there a draft heritage item situated on the land?

There are no draft heritage items situated on the land

#### **ITEM 3** - **Contributions plans**

#### 1. The name of the contributions plan applying to the land is:

Cumberland Local Infrastructure Contributions Plan 2020

#### 2. The name of the draft contributions plan applying to the land is:

No draft contributions plan applies.

#### ITEM 4 - Complying Development Exclusions

# Is the land, land on which complying development may be carried out under clauses 1.17A(1)(c) to (e),(2),(3) and (4), 1.18 (1)(c3) and 1.19 of State Environmental Planning Policy (Exempt and Complying Development Codes) 2008?

#### Housing Code

Yes, under the Housing Code complying development may be carried out on the land.

**Note**: Variation to the Housing code apply to the land as it is listed in Schedule 3 of the State Environmental Planning Policy (Exempt and Complying Development Codes) 2008. Please refer to Schedule 3 - Cumberland/Parramatta (formerly Holroyd City).

#### **Rural Housing Code**

Yes, under the Rural Housing Code complying development may be carried out on the land.

#### Low Rise Housing Diversity Code

Yes, under the Low Rise Housing Diversity Code complying development may be carried out on the land.

#### Housing Alterations Code

Yes, under the Housing Alterations Code complying development may be carried out on the land.

#### General Development Code

Yes, under the General Development Code complying development may be carried out on the land.

#### Industrial and Business Alterations Code

Yes, under the General Commercial and Industrial Code complying development may be carried out on the land.

#### Industrial and Business Buildings Code

Yes, under the General Commercial and Industrial (New Buildings and Additions) Code complying development may be carried out on the land.

#### **Container Recycling Facilities Code**

Yes, under the Container Recycling Facilities Code complying development may be carried out on the land.

#### Subdivisions Code

Yes, under the Subdivisions Code complying development may be carried out on the land.

#### Demolition Code

Yes, under the Demolition Code complying development may be carried out on the land.

#### Fire Safety Code

Yes, under the Fire Safety Code complying development may be carried out on the land.

#### Agritourism and Farm Stay Accommodation Code

Yes, under the Agritourism and Farm Stay Accommodation Code complying development may be carried out on the land.

#### ITEM 5 - Exempt Development Exclusions

*Is the land, land on which exempt development may be carried out under clauses 1.16(1)(b1) to (d) and 1.16A of State Environmental Planning Policy (Exempt and Complying Development Codes) 2008?* 

Yes

#### ITEM 6 - Affected building notices and building product rectification orders

1. Is any affected building notice in force in respect of the land?

No

# 2. Is any building product rectification order in force in respect of the land that has not been fully complied with?

No

3. Has a notice of intention to make a building product rectification order been given in respect of that land that is outstanding?

No

In this item -

**affected building notice** has the same meaning as in the Building Products (Safety) Act 2017, Part 4.

**building product rectification** order has the same meaning as in the Building Products (Safety) Act 2017.

#### ITEM 7 - Land reserved for acquisition

Does an environmental planning instrument, or proposed environmental planning instrument referred to in item 1 makes provision in relation to the acquisition of the land by an authority of the State, as referred to in the Act, section 3.15.

No

#### ITEM 8 - Road widening and road realignment

Is the land affected by any road widening or road realignment under:

- (a) Division 2 of Part 3 of the Roads Act 1993; or
- (b) Any environmental planning instrument; or
- (c) Any resolution of the Council?

No

#### ITEM 9 - Flood related development controls information

1. Is development on the land or part of the land located within a flood planning area and subject to flood related development controls.

Yes

2. Is the land or part of the land between the flood planning area and the probable maximum flood (PMF) and subject to flood-related development controls.

No

In this item-

flood planning area has the same meaning as in the Floodplain Development Manual.

**Floodplain Development Manual** means the Floodplain Development Manual (ISBN 0 7347 5476 0) published by the NSW Government in April 2005.

probable maximum flood has the same meaning as in the Floodplain Development Manual.

#### ITEM 10 - Council and other public authority policies on hazard risk restrictions

#### Whether or not the land is affected by a policy adopted by the Council that restricts the (a) development of the land because of the likelihood of:-

(i)	land slip	No
(ii)	bushfire	No
(iii)	tidal inundation	No
(iv)	subsidence	No
(v)	acid sulphate soils	No, see below
(vi)	land contamination	No
(vii)	aircraft noise	No
(viii)	salinity	No, see below
(ix)	coastal hazards	No
(x)	sea level rise	No
(xi)	Other Risk	No

Acid Sulphate Soils: Council has not adopted a policy on Acid Sulphate Soils, however Acid Sulphate Soils have been mapped (refer to Cumberland Local Environmental Plan 2021 Acid Sulphate Soils Maps). Clause 6.1 of the LEP must be addressed if development is proposed where there are Acid Sulphate Soils.

Salinity: Council has not adopted a policy on Salinity, however Salinity have been mapped (refer to Cumberland Local Environmental Plan 2021 Salinity Maps). Clause 6.9 of the LEP states that Salinity must be considered prior to the approval of the development if the land is identified in the Salinity Map.

#### Whether or not the land is affected by a policy adopted by another public authority (if (b) the public authority has notified the council that the policy will be included in a planning certificate issued by the council) that restricts the development of the land because of the likelihood of:-

(i)	land slip	No
(ii)	bushfire	No
(iii)	tidal inundation	No
(iv)	subsidence	No
(v)	acid sulphate soils	No
(vi)	land contamination	No
(vii)	aircraft noise	No
(viii)	salinity	No
(ix)	coastal hazards	No
(x)	sea level rise	No
(xi)	Other Risk	No

#### ITEM 11 - Bush fire prone land

None of the land is bush fire prone land.

#### ITEM 12 - Loose - fill asbestos insulation

Has Council been notified that the land includes any residential premises (within the meaning of Division 1A of Part 8 of the Home Building Act 1989) that are listed on the register that is required to be maintained under that Division?

No. Contact NSW Fair Trading for more information.

#### ITEM 13 - Mine subsidence

Is the land proclaimed to be in a mine subsidence district within the meaning of the Coal Mine Subsidence Compensation Act 2017?

No

#### ITEM 14 - Paper subdivision information

Has a development plan been adopted that applies to the land or that is proposed to be subject to a consent ballot?

No

#### ITEM 15 - Property vegetation plans

Has Council been notified (by the person or body that approved the plan) of the existence of a property vegetation plan approved under Part 4 of the Native Vegetation Act 2003 (and that continues in force) applying to the land?

No

#### ITEM 16 - Biodiversity stewardship sites

Has Council been notified by the Biodiversity Conservation Trust that the land is a biodiversity stewardship site under a biodiversity stewardship agreement under Part 5 of the Biodiversity Conservation Act 2016?

No

**Note** - Biodiversity stewardship agreements include biobanking agreements under the Threatened Species *Conservation Act 1995*, Part 7A that are taken to be biodiversity stewardship agreements under the *Biodiversity Conservation Act 2016*, Part 5.

#### ITEM 17 - Biodiversity certified land

#### Is the land biodiversity certified land under Part 8 of the Biodiversity Conservation Act 2016?

No

**Note** - Biodiversity certified land includes land certified under the *Threatened Species Conservation Act 1995*, Part 7AA that is taken to be certified under the *Biodiversity Conservation Act 2016*, Part 8.

#### ITEM 18 - Orders under Trees (Disputes Between Neighbours) Act 2006

Has Council been notified that an order has been made under the Trees (Disputes Between Neighbours) Act 2006 to carry out work in relation to a tree on the land?

No

# ITEM 19 - Annual charges under Local Government Act 1993 for coastal protection services that relate to existing coastal protection works

Has the owner (or any previous owner) of the land consented in writing to the land being subject to annual charges under section 496B of the Local Government Act 1993 for coastal protection services that relate to existing coastal protection works (within the meaning of section 553B of that Act)?

No

#### ITEM 20 - Western Sydney Aerotropolis

State Environmental Planning Policy (Precincts—Western Parkland City) 2021, Chapter 4 Western Sydney Aerotropolis does not apply to the land.

#### ITEM 21 - Development consent conditions for seniors housing

# If State Environmental Planning Policy (Housing) 2021, Chapter 3, Part 5 applies to the land, are there any conditions from a development consent (granted after 11 October 2007) in relation to the land that are of the kind set out in clause 88(2) of the Policy.

Conditions from a development consent (granted after 11 October 2007) are registered on title if they are of a kind set out in clause 88(2) of the State Environmental Planning Policy (Housing) 2021.

# ITEM 22 - Site compatibility certificates and development consent conditions for affordable rental housing.

1. Is Council aware of a current site compatibility certificate under State Environmental Planning Policy (Housing) 2021, or a former site compatibility certificate in relation to proposed development on the land?

No

2. If of State Environmental Planning Policy (Housing) 2021, Chapter 2, Part 2, Division 1 or 5 applies to the land, are there any conditions from a development consent in relation to the land that are of the kind set out in clause 21(1) or 40(1) of the Policy.

Conditions from a development consent are registered on title if they are of a kind set out in clause 22(1) or 40 (1) of the State Environmental Planning Policy (Housing) 2021.

3. Have any terms of a kind referred to in clause 17(1) or 38(1) of State Environmental Planning Policy (Affordable Rental Housing) 2009 been imposed as a condition of development consent in relation to the land? Conditions from a development consent are registered on title if they are of a kind set out in clause 17(1) or 38(1) of the State Environmental Planning Policy (Affordable Rental Housing) 2009.

#### In this item -

former site compatibility certificate means a site compatibility certificate issued under *State Environmental Planning Policy (Affordable Rental Housing)* 2009.

# Matters arising under Section 59(2) of the Contaminated Land Management Act 1997(CLM Act).

At the date of this certificate, is the land (or part of the land) to which this certificate relates to:

(a) Significantly contaminated land within the meaning of the CLM Act?

No

(b) Subject to a management order within the meaning of the CLM Act?

No

(c) Subject to an approved voluntary management proposal within the meaning of the CLM Act?

No

(d) Subject to an ongoing maintenance order within the meaning of the CLM Act?

No

(e) Subject of a site audit statement and a copy of such a statement has been provided to the Council?

No

**Note:** This information was sourced from the record under section 58 of the Contaminated Land Management Act 1997. If the land does not appear on the record, it may still be affected by contamination. For example: Contamination may be present, but the site has not been regulated by the EPA under the *Contaminated Land Management Act 1997*.

The EPA may be regulating contamination at the site through a license or notice under the Protection of the *Environment Operations Act 1997*.

Contamination at the site may be managed under the *State Environmental Planning Policy No 55-Remediation of Land.* 

#### **SECTION 10.7(5) INFORMATION**

In accordance with section 10.7(5) of the Act the following advice is given on other relevant matters affecting the land.

#### 1. Coastal matters and projected sea level rise

Council has been notified that the Department of Planning has adopted the New South Wales Coastal Planning Guideline: Adapting to Sea Level Rise (August 2010). The guideline can be viewed at www.planning.nsw.gov.au. The applicant should also refer to projected sea level rise low, medium and high scenario maps on http://www.ozcoasts.org.au/climate/Map images/Sydney/mapLevel2.jsp for further information.

#### 2. Acid Sulfate

No, the land is not affected by Acid Sulfate Soils

#### 3. Other Advice

Other advice will be detailed below if applicable.

#### **GENERAL INFORMATION**

The absence of any reference to a matter affecting the land shall not imply that the land is not affected by that matter not referred to in this certificate.

Information provided under section 10.7(2) is in accordance with the matters prescribed under schedule 2 of the Environmental Planning and Assessment Regulation 2021 and is provided only to the extent that the Council has been notified by the Department of Public Works or Department of Planning.

When advice in accordance with section 10.7(5) is requested, the Council is under no obligation to furnish any advice. If advice is provided Council draws your attention to section 10.7(6) and schedule 6 of the *Environmental Planning and Assessment Act* 1979 which have the effect that Council shall not incur any liability in respect of advice provided in good faith pursuant to section 10.7(5), including the furnishing of advice in respect of contaminated land.

Any enquiries regarding State and Regional Environmental Planning Policies should be directed to the Department of Planning at http://www.planning.nsw.gov.au

Please contact Council's Strategic Planning section for further information about this Planning Certificate.

Peter J. Fitzgerald GENERAL MANAGER