



Photo 4.2 Mixed eucalypt open woodland to woodland on hills and lowlands

# 4.2.8.3 Modified Areas Comprising Exotic Pasture, Scattered Mature Eucalypts, Farm Dams and Low Order Waterways

This habitat type comprises large areas of land that have been cleared and modified (historically and recently) for grazing or other anthropogenic purposes. Canopy cover and shrub cover is typically sparse to absent, whilst grass cover varies dependent on pressures present. Several larger paddock trees were noted near the BESS area, comprising *Eucalyptus crebra* and *Angophora leiocarpa*.

Despite the general poor quality of the farm dams and modified wetlands, it is acknowledged that they may still provide a reliable water source for a range of fauna species. Although highly disturbed and subject to ongoing threatening processes, this habitat type supports potential dispersal opportunities for koala and northern quoll, as well potential roosting and foraging habitat for Latham's snipe.



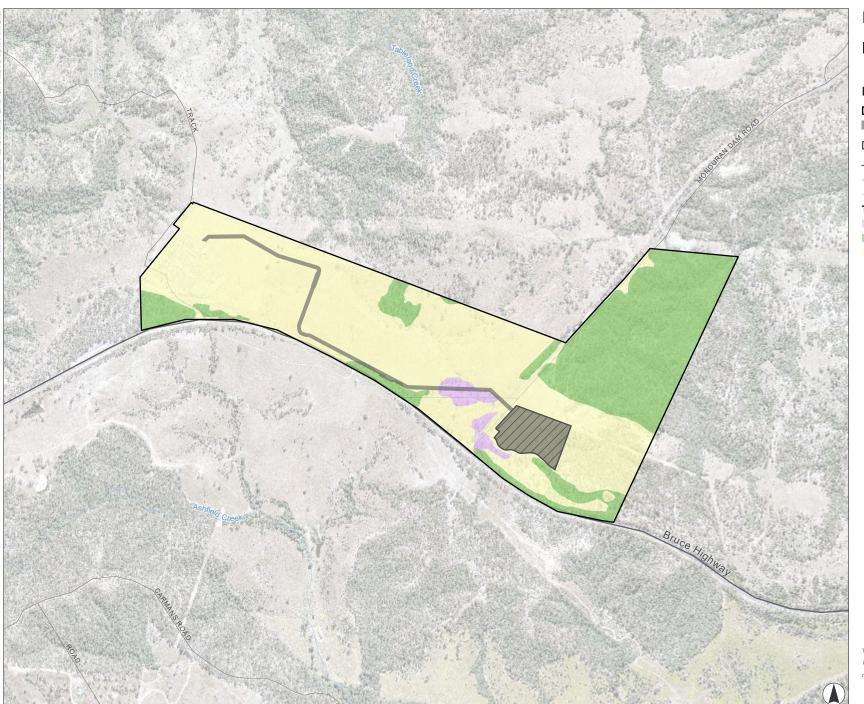
Photo 4.3 Modified habitat of exotic pasture grasses (left) and scattered mature trees (right)





Farm dam (left) and low order waterway (right) Photo 4.4





## FIGURE 4.5

## Fauna Habitat Types

#### Legend

Study Area

Disturbance Footprint

Proposed BESS Facility (existing DA)

---- State Controlled Road

— Local Road

Watercourse

#### Terrestrial Habitat Types

Eucalypt fringing

Mixed Eucalypt

Modified

0.2 Kilometres

Scale 1:15,000 at A4 GDA2020 MGA Zone 56

This document and the information are subject to Terms and Conditions and Umwelt (Australia) Ply Ltd ("Umwelt") Copyright in the drawings, information and data recorded (the information) is the property of Umwelt. This document and the information are solely for the use of the authorized recipient and this document may not be used, copied or reproduced in whole or part for any purpose other than that which it was supplied by Umwelt. Umwelt makes no representation, undertakes no nodly and accepts no responsibility to any third party who may use or rely upon this document or the information.

APPROVED FOR AND ON BEHALF OF Umwelt



## 4.2.9 Protected Plant Flora Trigger Mapping

The Study Area does not contain any 'high risk' areas on the Protected Plants Flora Trigger Map (Version 10.0) (Department of the Environment, Tourism, Science and Innovation, 2024a). The nearest 'high risk' area is located approximately 3 km west from the Study Area (**Figure 4.4**).

#### 4.2.10 Essential Habitat

Essential habitat mapping shown on the Vegetation Management Supporting Map (Department of Natural Resources and Mines, Manufacturing and Regional and Rural Development, 2024b), was reviewed to identify areas delineated as species essential habitat. This review determined that essential habitat is not present within the Study Area. The nearest location in which essential habitat is mapped is approximately 800 m to the south and south-east of the Study Area. Nearby essential habitat is displayed in **Figure 4.6**.

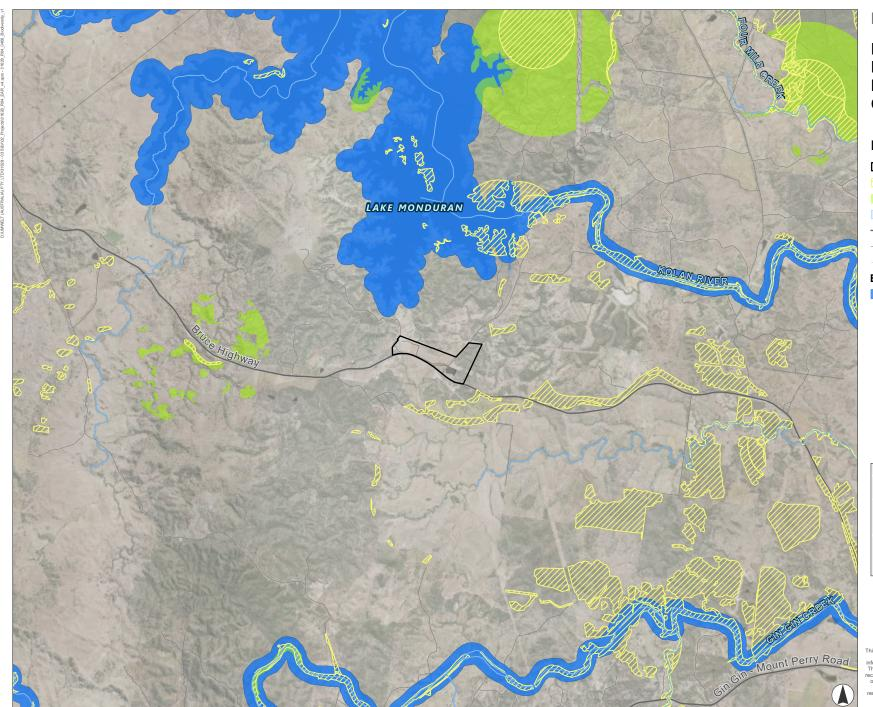
### 4.2.11 Connectivity

The Queensland State government has developed Biodiversity Planning Assessments (BPAs) to identify terrestrial ecological values of conservation significance including biodiversity movement corridors. BPAs use existing data to assess ecological concepts such as rarity, diversity, fragmentation, habitat condition, resilience, threats, and ecosystem processes in a uniform and reliable manner across a bioregion. Movement corridors and areas with special biodiversity value (e.g. centres of endemism or wildlife refugia) are informed by expert knowledge. The biodiversity movement corridors mapped by the Queensland Government are displayed on **Figure 4.6.** The Study Area sits outside a mapped biodiversity corridor.

Although the Study Area is situated within a predominantly cleared landscape, dispersal opportunities to larger patches of vegetation do exist, albeit restricted. The Study Area is a matrix of large areas cleared for agricultural practices interspersed with fragmented patches of remnant vegetation ranging in size. Patches of remnant vegetation are interspersed throughout the Study Area, the most notable of which is a large patch in the north-east which is functionally connected to extensive tracts of remnant vegetation near Lake Monduran to the north and east. This remnant vegetation located in the northeast of the Study Area may provide habitat opportunities for a diverse range of native species including threatened fauna e.g. koala and greater glider (south-eastern). Patches of isolated remnant vegetation within the Study Area represent potential 'steppingstone' habitat for mobile fauna to move across the landscape between surrounding vegetation.

Riparian vegetation communities identified throughout the Study Area were associated with watercourses. Although fragmented, these thin riparian corridors may provide limited movement opportunities for the fauna from the Study Area to the north. Large expanses of modified pasture exist as barriers to fauna movement within these riparian corridors. There is also a network of farm tracks, fences and electrical infrastructure including powerlines within the Study Area, which are likely to hinder or obstruct movement of small fauna groups including cover dependent reptiles, some birds/bats and ground dwelling mammals and reptiles. The Bruce Highway road reserve within the southern extent of the Study Area and Monduran Road within the western extent of the Study Area also both act as a considerable barriers to fauna movement within and beyond the Study Area.





## FIGURE 4.6

## Essential Habitat, Protected Plant Trigger Mapping and Connectivity

#### Legend

- Study Area
- Essential Habitat Map
  - Protected Plants Trigger Map
- Reservoir
- --- State Controlled Road
  - Local Road
  - Watercourse

#### **Biodiversity Corridors**

State





This document and the information are subject to Terms and Conditions and Umwelt (Australia) Pty Ltd ("Umwelt") Copyright in the drawings, information and data recorded ("the information") is the property of Umwelt. This document and the information are solely for the use of the authorized recipient and this document may not be used-copied or reproduced in whole or part for any purpose other than that which it was supplied by Umwelt. Umwelt makes no representation, undertakes no no duy and accepts no responsibility to any third party who may use or rely upon this document or the information.

APPROVED FOR AND ON BEHALF OF Umwelt



#### 4.2.12 Wetlands and Watercourse

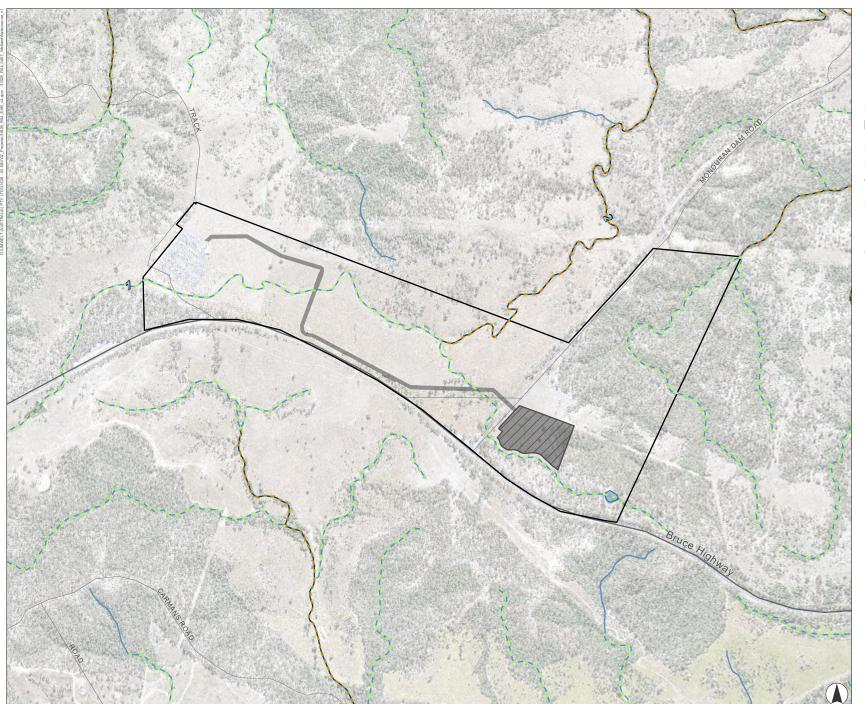
Several unnamed, ephemeral drainage lines meander north from the Study Area to Lake Monduran situated approximately 2 km north and to Kolan River situated approximately 5 km to the north-east of the Study Area. The Disturbance Footprint crosses two watercourses mapped under the VM Act. Both are identified as a stream order one, and both are mapped as having a 'Low' fish passage risk level under the Fisheries Act (**Figure 4.7**).

Due to the small sizes of these watercourses, in-stream aquatic habitat is relatively simple with an absence of rocky substrates including rocks and boulders. Small fallen branches and timber were present with channel beds comprising a stony and sandy substrate in one location. The banks of the watercourses were dominated by exotic/native grasses with fringing Eucalypt woodland of juvenile and mature trees. Aquatic flora species were limited and confined to *Juncus* sp. and *Persicaria* sp. recorded within the watercourses. Other species commonly associated with aquatic flora, i.e. water lilies (Genus *Nymphaea*) were not present.

Whilst the watercourses within the Study Area are largely ephemeral, during brief periods of inundation, the aquatic environments within the Study Area may support assemblages of aquatic fauna species such as native fish, freshwater crustaceans and common amphibians. Small semi-permanent pools which were observed of Lake Monduran Access Road were noted as potentially providing water source refuge for these species. These areas may also provide a source of drinking water for terrestrial fauna species.

A farm dam was present in the southwestern corner of the Study Area (**Figure 4.7**). Exotic pasture species dominated the farm dam and mature Eucalypt trees with small hollows scattered the cleared landscape surrounding the dam. A stag was also present in the dam edge with a small hollow present. Native reed beds fringed the eastern side of the dam and water lilies (Genus *Nymphaea*) were present within the farm dam. The farm dam may also provide suitable habitat for aquatic species and habitat for wetland bird species such as Latham's snipe. No mapped wetlands are present within the Study Area.





## FIGURE 4.7

## Wetlands and Watercourses

#### Legend

Study Area

Disturbance Footprint

Proposed BESS Facility (existing DA)

Farm Dam

---- State Controlled Road

— Local Road

Watercourse stream order

Queensland waterways for waterway barrier works

- - · Moderate

- - Low

0.2 Kilometres

Scale 1:15,000 at A4 GDA2020 MGA Zone 56

This document and the information are subject to Terms and Conditions and Umwelt (Australia) Pty Ltd ("Umwelt) Copyright in the drawings, information and data recorded (the information) is the property of Umwelt. This document and the information are solely for the use of the authorized recipient and this document may not be used, copied or reproduced in whole or part for any purpose other than that which it was supplied by Umwelt. Umwelt makes no representation, undertakes no nod upt and accepts no responsibility to any third party who may use or rely upon this document or the information.

APPROVED FOR AND ON BEHALF OF Umwelt



# 5.0 Potential Impacts

Potential impacts to ecological values may arise throughout all phases of the Project; construction, operation and decommissioning, and may include both direct and indirect impacts.

### 5.1 Construction

The greatest risk of potential impact on ecological values from the Project will occur during the construction phase. The construction activities will involve vegetation clearing, trenching and/or excavation and ground reinstatement. Direct and indirect impacts associated with construction are discussed in **Section 5.1.1** and **Section 5.1.2**.

## **5.1.1** Direct Impacts During Construction

### 5.1.1.1 Vegetation Clearence and Habitat Loss

The most significant direct impacts generally occur during construction phase activities which require the clearance of vegetation and habitat, and associated land disturbance activities (i.e. levelling of ground). Potential impacts resulting from clearing native vegetation can include:

- Reduced patch size of vegetation communities potentially compromising the viability of the community and associated habitat.
- Loss of habitat causing a reduction of biological diversity or loss of local populations and genotypes.
- Loss of or disturbance to microhabitat features such as tree hollows, leaf litter, ground timber, dense shrubs and hollows.
- Loss of floristic diversity and the food resources this provides such as foliage, flowers, nectar, fruit and seeds.
- Fragmentation of habitats resulting in reduced dispersal opportunities for fauna.
- Destruction of abiotic features necessary to support vegetation communities and habitat types.

The vegetation types proposed to be cleared for the Project are detailed in **Table 5.1**. The direct impact to habitat to the threatened species identified as having a moderate or high likelihood of occurring within the Study Area are listed in **Table 5.2**.

Table 5.1 Vegetation Clearing Required for the Project

Value	VM Act Status	Area (ha) within Study Area	Area (ha) within Disturbance Footprint								
Ground-truthed Regional Ecosystem											
RE 12.3.3	Endangered	2.7	0.3								
RE 12.11.6	Least Concern	36.2	0.0								
RE 12.11.14	Of Concern-	4.2	0.2								



Value	VM Act Status	Area (ha) within Study Area	Area (ha) within Disturbance Footprint								
State Mapped Regulated Vegetation											
Category B (remnant)	-	26.7	0.0								
Category R (regrowth watercourse)	-	11.5	0.5 <sup>6</sup>								
Category C (high-value regrowth)	-	0.03	0.0								
Category X (non-remnant)	-	82.4	2.2								

Table 5.2 Habitat Clearing Required for the Project

Value	Habitat Utilisation	Area (ha) within Study Area	Area (ha) within Disturbance Footprint	
Threatened Flora Habitat				
Cycas megacarpa	REs 12.11.6, 12.11.14	29.3	0.0	
Samadera bidwillii	RE 12.11.6	29.3	0.0	
Threatened Fauna Habitat				
White-throated needletail (Hirundapus caudacutus)	REs 12.3.3, 12.11.6, 12.11,14, non-remnant areas	114.5	2.7	
Latham's snipe (Gallinago hardwickii)	RE 12.3.3 and the farm dam	5.2	0.3	
Powerful owl (Ninox strenua)	RE 12.11.6	29.3 0.		
Greater glider (southern and central) ( <i>Petauroides volans</i> )	RE 12.11.6	29.3	0.0	
Yellow-bellied glider (south- eastern) (Petaurus australis australis)	RE 12.11.6	29.3	0.0	
Grey-headed flying-fox (Pteropus poliocephalus)	REs 12.3.3, 12.11.6, 12.11.14	43.0	0.6	
Koala (Phascolarctos cinereus)	RE 12.3.3, 12.11.6, 12.11.14, non-remnant areas	114.5	2.7	
Northern quoll ( <i>Dasyurus</i> hallucatus)	RE 12.11.6, 12.3.3, 12.11.14, non-remnant areas	114.5	2.7	
Dunmall's snake (Furina dunmalli)	RE 12.11.6	29.3	0.0	

<sup>&</sup>lt;sup>6</sup> To comply with the Accepted Development Vegetation Clearing Code, the width of the transmission line within the Category R vegetation has been reduced to a maximum width of 20 m.



#### 5.1.1.2 Fauna Injury and Mortality

Fauna mortality is a direct impact that may occur during the construction phase. Fauna may be injured or killed during construction principally through:

- Strike from moving vehicles/machinery key issue for ground dwelling species, particularly those with poor mobility.
- Entrapment in habitat during removal key issue during tree felling for species that use tree hollows or hollow logs for roosting and denning; or for species which utilise subterranean habitat for refuge.
- Entrapment in trenches/holes key issue for ground dwelling species (reptiles and small mammals), particularly those that are active at night and cannot detect trenches to avoid.

The potential impact of fauna mortality as the result of the Project is likely to be at a very low frequency given the extensive clearing that has been undertaken with the Study Area, the extent and condition of habitat (i.e. cleared pasture and cropping) within areas where vehicles will be regularly traversing and the mitigation measures that will be implemented (spotter-catcher presence during clearing, appropriate speed limits, minimal night works). The impact duration will be limited to the construction period, with the impact magnitude likely to be low (rare occurrence of individuals). However, it is noted that this risk profile does differ between species and broader fauna groups. For example, cryptic species that are more likely to stay still when threatened rather than disperse away from the disturbance will have a higher mortality risk.

#### 5.1.1.3 Loss of Fauna Movement Opportunities

The Disturbance Footprint is compact and largely restricted to non-remnant areas. Patches of remnant vegetation are already fragmented from historical clearing that has been undertaken. No fences or permanent above-ground infrastructure that may impede fauna movement are required for the Project.

## 5.1.2 Indirect Impacts During Construction

Proposed construction activities, including the loss of vegetation and habitat, may result in indirect or secondary impacts to flora, fauna and vegetation.

#### 5.1.2.1 Introduction and/or Exacerbation of Weeds

Construction activities inherently have the potential to introduce and spread weeds and diseases. This can subsequently impact the integrity of remaining vegetation, increase the intensity and/or frequency of fire, as well as threaten the long-term survival of threatened species.

Introduced flora are present throughout the Study Area, including WoNS. The vast majority of introduced flora taxa recorded are common pasture weeds. Given the long disturbance history and current land use practises within the Study Area, construction activities are unlikely to introduce new weed species or exacerbate existing ones.

Nonetheless, best practice construction and operational methods will be implemented, including the development and implementation of a Construction Environmental Management Plan (CEMP), which would include weed management measures.



#### 5.1.2.2 Introduction and/or Exacerbation of Pest Fauna

Pest fauna, such as red fox and feral cat, are likely to be present, whilst cane toads are known throughout the Study Area. These species are known to predate on native fauna. The Project may result in an increase presence of pest fauna as they can often be attracted to construction sites.

#### 5.1.2.3 Noise and Vibration

Construction activities will temporarily result in increased noise and vibration levels in the vicinity of the construction works. These will be intermittent and restricted to when construction works are being undertaken.

The Disturbance Footprint is located primarily on cleared, agricultural land and local fauna will have been subject to intermittent noise and vibration levels associated with this land use in the past. Noise and vibration impacts will be mitigated through development and implementation of a Project CEMP.

### 5.1.2.4 Edge Effects

Edge effects resulting from removal of vegetation can reduce the condition and quality of remaining vegetation communities and habitat types. Primarily, this would occur where larger tracts of remnant vegetation are disturbed. However, most of the vegetation clearing occurs within smaller, isolated patches of vegetation that exhibited signs of existing edge effects impacts. The Project will be predominately within existing modified vegetation types, with only some limited loss of vegetation proposed.

#### 5.1.2.5 Soil Erosion and Sedimentation

Construction of the Project may result in soil exposure resulting in an increased risk of erosion and sedimentation, which in turn, may result in reduction of water quality and degradation of aquatic habitats. Soil erosion and sedimentation impacts will be mitigated through development and implementation of a Project CEMP.

#### 5.1.2.6 Dust Impacts

Earthworks and clearing of vegetation have the potential to increase dust levels. There is the potential for dust to settle on adjacent vegetation, particularly if excessive levels are sustained over extended periods. The majority of the Disturbance Footprint is cleared agricultural land and is unlikely to be adversely impacted by increased dust levels. Nonetheless, best practice dust suppression will be undertaken during construction, in line with the Project CEMP.

## **5.2** Operation and Maintenance Phase

During the Project's operation, it will only be accessed in the event of a fault or issue, with no routine maintenance required. Vegetation within the 20 m transmission line corridor will be cleared throughout the life of the Project to prevent any damage to the transmission cabling, however grass and small shrubs may be grown in this area.

Impacts to flora and fauna during the operation and maintenance phase of the Project are expected to be minimal and relate primarily to vehicle strikes. During operations when local staff may be accessing the site, there will be some limited vehicle activity. This is considered a very limited impact, and negligible in comparison to the existing threat levels associated with the adjacent Bruce Highway.



# 5.3 Decommissioning and Rehabilitation Phase

Decommissioning of the Project will adopt the best practice approach for the removal of infrastructure. Areas of disturbed land will be revegetated with species that were present prior to construction.

Direct impacts associated with the decommissioning and revegetation phase are expected to be minor. The main potential direct impact is vehicle and equipment strike. Indirect impacts associated with decommissioning and rehabilitation are expected to include noise and vibration, and dust generation as a result of increased vehicle and machinery use.



# 6.0 Avoidance, Mitigation and Management

The avoidance, mitigation and management measures to be implemented to reduce the impacts of the Project on vegetation, flora and fauna are identified below. Specific mitigation measures for NC Act and/or EPBC Act listed flora and fauna species that are considered moderate or have a high potential to occur within the Study Area are discussed in **Section 6.2.3.** 

#### 6.1 Avoid and Minimise

## 6.1.1 Site Selection and Design

Iberdrola undertook an initial site selection process to choose an appropriate location for the Project. Avoiding the clearance of native vegetation was a key criterion that was used when selecting the Study Area over other proposed locations. The Study Area has advantages over other feasible sites in relation to potential impacts to biodiversity as:

- It is in close proximity to strong existing energy infrastructure, including the Powerlink controlled Gin Gin Substation. As such, there is only minimal requirements for additional transmission infrastructure, which can predominately be co-located with existing transmission lines, within modified vegetation types.
- The Study Area is predominantly cleared non-remnant land, and as a result there is reduced impact to native vegetation and biodiversity (relative to other heavily vegetated locations).
- The site is large enough to accommodate a 500 MW battery project, without significant constraints or impacts.
- There is good access to the road network, with no requirement to construct new access roads.

The design of the Project has been optimised so that most of the Disturbance Footprint is located within cleared land. Within the Disturbance Footprint, the infrastructure layout has been optimised through an iterative design process. A key consideration in the design concept was to maximise existing non-remnant areas and avoid the clearance of native vegetation. This was informed by the existing ecological report and other early environmental technical studies.

## 6.2 Mitigation and Management

Mitigation and management measures proposed to be implemented to reduce impacts from the Project are discussed in **Section 6.2.1.1** to **Section 6.2.3**.

#### 6.2.1.1 Vegetation Clearing

Mitigation and management measures that relate to vegetation clearing include:

Where vegetation clearing is proposed, boundaries will be clearly demarcated.



- Where trees are to be removed, they will be felled away from areas of retained vegetation, where safe
  and practicable. Where trees unavoidably fall into retained areas, they will be left in-situ to mimic
  natural tree fall and provide habitat for ground-dwelling fauna.
- Micro-siting of transmission line infrastructure will maximise the use of existing breaks in vegetation and areas of previously cleared land as far as practical.
- Fauna spotter-catchers will be present during all vegetation clearing activities.
- A CEMP for the Project will be developed and implemented and will include the measures described in this report, as well as:
  - Appropriate measures will be implemented to minimise indirect impacts to native vegetation adjacent to the Project, including control of runoff and erosion.
  - A site induction so that all staff and contractors are aware of site environmental values and controls.
  - o Management measures to limit the spread of State Restricted weed, Lantana camara\*.

#### 6.2.1.2 Fauna

Mitigation and management measures relating to fauna include:

- Micro-siting of Project infrastructure will aim to retain habitat trees where possible.
- Where habitat features such as hollow logs cannot be retained in-situ, they will be relocated to adjacent areas of suitable habitat if safe and practical.
- Construction personnel will be educated (through site inductions and toolbox talks) on the potential presence of fauna.
- Where encountered, personnel shall keep their distance from fauna and not harm or trap them.
- Where injured fauna are encountered, a wildlife carer or vet will be contacted.

#### 6.2.1.3 Weeds and Pests

Mitigation and management measures related to weeds and pests include:

- Weed and hygiene control measures will be in place during construction in accordance with a Project CEMP.
- Prior to entering the Study Area, the origin of construction materials, machinery and equipment will be determined and certified where applicable.
- During construction and operation, waste will be contained within fauna proof bins so as not to attract pest species.



## 6.2.2 General Mitigation Measures

General mitigation and management measures include:

- Erosion and sediment control devices will be implemented in accordance with IECA Best Practice
  Erosion and Sediment Control documents during construction, to minimise the risk of potential
  sedimentation to sensitive receptors. Relevant measures may be captured in the Project's CEMP, or a
  dedicated plan.
- To minimise dust impacts, vegetation clearing will not be undertaken in high wind conditions unless dust suppression measures such as water tanks are being used.
- Hot/hazardous works will not to be undertaken during a Total Fire Ban or on a day with a Fire Danger Rating of 'Extreme' or 'Catastrophic'.
- Firefighting water hydrants and a dedicated firefighting water tank will be installed.

## **6.2.3** Species-specific Mitigation Measures

Mitigation and management measures specific to the potentially (high and moderate) occurring threatened and near-threatened species within the Study Area are detailed in **Table 6.1** below.

Key threatening processes are detailed in the made/adopted National Recovery Plans, SPRAT database, Approved Conservation or Conservation Listings. These documents have been reviewed to ensure the mitigation measures are appropriate and relevant.

**Table 6.1** Species-Specific Mitigation Measures

Relevant MNES	Mitigation Measures				
All threatened and near-threatened species	• In the very unlikely event that a flora or fauna individual listed under the NC Act and/or EPBC Act is damaged, removed or killed as a result of Project activities, the relevant regulating body for that species will be notified within a maximum period of 2 business days.				
Cycas megacarpa	Avoid all mapped habitat for Cycas megacarpa and Samadera bidwillii.				
Samadera bidwillii					
Greater glider (southern and central)	No clearing is proposed in potential greater glider (southern and central), yellow-bellied glider (south-eastern) or powerful owl habitat. Despite this, pre-clearance surveys must include canopy searches and inspections of tree hollows. Where inspection of hollows				
Yellow-bellied glider (south- eastern)	cannot be safely undertaken prior to felling, the hollow-bearing tree will be slow felled to minimise the chances of injury or death and will be inspected by a qualified fauna spotter.				



Relevant MNES	Mitigation Measures
Powerful owl	Every effort will be made to retain suitable hollow bearing trees. The retention of trees     >30 cm DBH on patch edges will be prioritised next. Trees to be retained within the     Disturbance Footprint must be clearly demarcated and avoided. If deemed necessary, a     Tree Protection Zone (TPZ) may be established.
	<ul> <li>In the unlikely event that an individual is found to be present, it will be inspected for injury and if healthy, relocated to an adjacent area of suitable habitat after dusk. If the individual is injured, it will be transported to a local wildlife carer and rehabilitated prior to releasing in a suitable area adjacent to the location in which it was found.</li> </ul>
	No barbed wire fencing will be installed as part of the Project.
Grey-headed flying-fox	• In the event that a grey-headed flying-fox congregation is identified within the Disturbance Footprint, an exclusion zone will be established. A suitably qualified person will refer to the Interim Policy for Determining When a Flying-fox Congregation is Regarding as flying-fox Roost under Section 88C of the Nature Conservation Act 1991 (Queensland Parks and Wildlife Service, 2021) to determine if the congregation could be considered a roost. If determined that the congregation constitutes a roost, impacts to the grey-headed flying-fox congregation will be managed in accordance with the Code of practice — Ecologically Sustainable Management of Flying-fox Roosts (Department of Environment and Science, 2020).
Koala	Pre-clearance surveys will include canopy searches for koalas. If a koala is located during pre-clearance surveys or during clearing activities:
	The individual must not be forcibly relocated.
	<ul> <li>Any tree which houses a koala as well as any tree with a crown that overlaps that tree will not be cleared until the koala vacates the tree on its own volition.</li> </ul>
	<ul> <li>Allow a clearing buffer surrounding the tree, equal to the height of the tree or deemed suitable by the fauna spotter-catcher.</li> </ul>
	<ul> <li>Any injured koala (and fauna in general) should be transported to a vet or recognised wildlife carer.</li> </ul>
	<ul> <li>Requirements for koalas subject to handling to be examined and if suspected of Chlamydia infection will be taken to a predesignated veterinarian/wildlife care facility for treatment prior to release.</li> </ul>
	<ul> <li>Clearing must be carried out in a way that ensures any koala present has time to move out of the clearing site without human intervention.</li> </ul>
Latham's snipe	Water extraction activities will not be undertaken from areas of potential habitat.
Northern quoll	No clearing is proposed in potential denning habitat (RE 12.11.6).
	<ul> <li>Where pits, voids or trenches are required, include appropriate cover to prevent extended water retention in these spaces and/or subsequent breeding opportunities for cane toads.</li> </ul>
	<ul> <li>Construction areas that may inadvertently provide potential denning opportunities through stockpiling of materials will have fauna exclusion fencing installed around the perimeter.</li> </ul>



Relevant MNES	Mitigation Measures
Dunmall's snake	<ul> <li>No clearing is proposed in potential Dunmall's snake habitat.</li> <li>Micro-siting of Project infrastructure will aim to retain terrestrial habitat features including fallen timber (logs), bark and other coarse woody debris. Habitat features that can be avoided will be demarcated. Where they cannot be retained in situ, features will be relocated to adjacent areas of suitable habitat if safe and practical (i.e. the relocation of habitat features must not cause unnecessary disturbance) and at the discretion of the fauna-spotter-catcher.</li> <li>Any open excavations will be checked regularly.</li> <li>Clearing extents will be demarcated to avoid unintentional clearing outside of approved disturbance limits.</li> </ul>

## 6.3 Waterway Rehabilitation

To minimise impacts and enhance the restoration of the waterways proposed to be crossed by the Disturbance Footprint, the below measures will be followed:

- Other than spoil deliberately used for re-profiling to restore bed and banks to natural profiles, spoil from excavation is removed from waterways.
- Excavated material that is not removed as waste is spread evenly within the bed and banks of the watercourse so that it does not interfere with the flow of water.
- All fill placed in the bed of the stream must not redirect flow into an adjacent bank.
- Where vegetation removal is required, vegetation will be cut no lower than ground level and the root will be left in the ground to aid in stabilisation (where possible). If deep excavation is required during construction, the roots should only be removed within the demarcated Disturbance Footprint.
- All disturbed areas will be revegetated with trees, shrub and grasses endemic to the area, sufficient to re-establish a riparian environment and protect bed and banks from erosion.
- The area of land disturbed or compacted will be minimised to the greatest extent possible.
- Waterway bed and banks are restored and/or rehabilitated so that:
  - stability and profiles of the bed and banks are re-instated to natural stream profiles and stability following the completion of the works
  - the waterway bed is retained with natural substrate or reconstructed with substrate comparable to the natural substrate size and consistency
  - site conditions allow the rapid re-establishment of native vegetation and cover.



# 7.0 Conclusion

The aim of this report was to provide a summary of the ecological values and potential impacts that may result from the Project to support the DA.

Using a combination of desktop information, field-validated data and extrapolated field survey results, the potential presence and habitat extent of ecological values within the Study Area was determined. A total of 11 threatened and near-threatened species were considered to have a moderate or high likelihood of occurring, including two flora species and nine fauna species.

Potential impacts on potentially occurring species were determined. Both direct and indirect impacts may occur as a result of the Project, with the greatest risk occurring during the construction phase, as a result of vegetation clearing and associated habitat loss.

An assessment against the BRC Biodiversity Areas Overlay Code is provided in **Appendix D.** The assessment found that the Project complies with all 13 POs.



# 8.0 References

Atlas of Living Australia (2024) *Atlas of Living Australia*, *Atlas of Living Australia*. Available at: http://www.ala.org.au.

Brown, G.K. and Bostock, P.D. (2023) *Introduction to the Census of the Queensland flora 2023*. Queensland Department of Environment and Science. Available at: https://data.qld.gov.au/dataset/census-of-the-queensland-.

Cropper, S. (1993) Management of Endangered Plants. Melbourne: CSIRO Publications.

Department of Agriculture and Fisheries (2023) 'Qld Waterways for Waterway Barrier Works'. Department of Agriculture and Fisheries.

Department of Climate Change, Energy, the Environment and Water (2024a) *Protected Matters Search Tool*. Available at: http://www.environment.gov.au/epbc/protected-matters-search-tool.

Department of Climate Change, Energy, the Environment and Water (2024b) 'Species Profiles and Threats Database'. Available at: http://www.environment.gov.au/cgi-bin/sprat/public/sprat.pl.

Department of Environment and Science (2020) *Code of practice – Ecologically Sustainable Management of Flying-fox Roosts*.

Department of Environment, Science and Innovation (2013) 'Kolan drainage basin'. Queensland Government. Available at: https://wetlandinfo.des.qld.gov.au/wetlands/facts-maps/basin-kolan/.

Department of Environment, Water, Heritage and the Arts (2010) *Survey guidelines for Australia's threatened birds: guidelines for detecting birds listed as threatened under the Environment Protection and Biodiversity Conservation Act 1999*. Canberra, ACT: Department of the Environment, Water, Heritage and the Arts, p. 278.

Department of Natural Resources and Mines, Manufacturing, and Regional and Rural Development (2023) Vegetation management watercourse and drainage feature map (1:100000 and 1:250000) - Queensland except South East Queensland Version 7.00. Department of Resources. Available at: http://qldspatial.information.qld.gov.au/catalogue/custom/search.page?q=%22Vegetation%20managemen t%20watercourse%20and%20drainage%20feature%20map%20(1:100000%20and%201:250000)%20-%20Queensland%20except%20South%20East%20Queensland%20Version%207.00%22.

Department of Natural Resources and Mines, Manufacturing and Regional and Rural Development (2024a) *Vegetation management regional ecosystem map - Version 13*. Department of Resources. Available at: http://qldspatial.information.qld.gov.au/catalogue/custom/search.page?q=%22Vegetation%20managemen t%20regional%20ecosystem%20map%20-%20version%2013.00%20-%20By%20Area%20Of%20Interest%22.

Department of Natural Resources and Mines, Manufacturing and Regional and Rural Development (2024b) 'Vegetation management regulated vegetation management map - version 7.04'.

Department of Sustainability, Environment, Water, Population and Communities (2011) *Survey guidelines for Australia's threatened mammals: guidelines for detecting mammals listed as threatened under the Environment Protection and Biodiversity Conservation Act 1999*. Canberra, ACT: Australian Government.



Department of the Environment, Tourism, Science and Innovation (2024a) Flora Survey Trigger Map for Clearing Protected Plants in Queensland - Version 10.0.

Department of the Environment, Tourism, Science and Innovation (2024b) Wildlife Online Species List, Wildlife Online Dataset.

Eyre, T.J. et al. (2022) Terrestrial Vertebrate Fauna Survey Guidelines for Queensland version 4. Version 4.0. Department of Environment and Science. Available at:

https://www.qld.gov.au/\_\_data/assets/pdf\_file/0022/68224/fauna-survey-guidelines.pdf.

Neldner et. al. (2024) 'Methodology for surveying and mapping regional ecosystems and vegetation communities in Queensland Version 7.0'. Queensland Government. Available at: https://www.qld.gov.au/\_\_data/assets/pdf\_file/0033/459186/methodology-mapping-surveying-v7.pdf.

New South Wales Government (2021) 'South East Queensland bioregion'. Available at: https://www.environment.nsw.gov.au/topics/animals-and-plants/biodiversity/bioregions/bioregions-of-nsw/south-east-queensland.

Queensland Globe (2024) *Queensland Globe, Queensland Government*. Available at: https://qldglobe.information.qld.gov.au/.

Queensland Herbarium (2024) Regional Ecosystem Description Database (REDD) Version 13.1. Brisbane, QLD: Department of Environment and Science. Available at: https://www.qld.gov.au/environment/plants-animals/plants/ecosystems/descriptions/download.

Queensland Herbarium and Bean, T. (2016) *Collection and preserving plant specimens, a manual*. Brisbane: Queensland Herbarium, p. 22.


Queensland Parks and Wildlife Service (2021) *Interim policy for determining when a flying-fox congregation is regarded as a flying-fox roost under section 88C of the Nature Conservation Act 1992*. Department of Environment and Science.

Sattler, P. and Williams, R. (1999) *The Conservation Status of Queensland's Bioregional Ecosystems*. Edited by R. Sattler, P., Williams. Brisbane: Environmental Protection Agency, Queensland Government.

Specht, R.L. (1970) Australian Environment. 4th edn. Melbourne, VIC: Melbourne University Pres.

Wilson, P.R. and Taylor, P.M. (2012) Land Zones of Queensland. Queensland Herbarium, p. 79.

Youngentob, K., Marsh, K. and Skewes, J. (2021) *A review of koala habitat assessment criteria and methods*. Department of Agriculture, Water and the Environment.





## WildNet species list

Search Criteria: Species List for a Specified Point

Species: All

Type: All

Queensland status: All

Records: All

Date: All

Latitude: -24.9076 Longitude: 151.8330

Distance: 20

Email: jgui@umwelt.com.au

Date submitted: Tuesday 20 Aug 2024 16:18:44 Date extracted: Tuesday 20 Aug 2024 16:20:02

The number of records retrieved = 801

### **Disclaimer**

Information presented on this product is distributed by the Queensland Government as an information source only. While every care is taken to ensure the accuracy of this data, the State of Queensland makes no statements, representations or warranties about the accuracy, reliability, completeness or suitability of any information contained in this product.

The State of Queensland disclaims all responsibility for information contained in this product and all liability (including liability in negligence) for all expenses, losses, damages and costs you may incur as a result of the information being inaccurate or incomplete in any way for any reason. Information about your Species lists request is logged for quality assurance, user support and product enhancement purposes only. The information provided should be appropriately acknowledged as being derived from WildNet database when it is used. As the WildNet Program is still in a process of collating and vetting data, it is possible the information given is not complete. Go to the WildNet database webpage (https://www.qld.gov.au/environment/plants-animals/species-information/wildnet) to find out more about WildNet and where to access other WildNet information products approved for publication. Feedback about WildNet species lists should be emailed to wildlife.online@des.gld.gov.au.

Kingdom	Class	Family	Scientific Name	Common Name	l	Q	Α	Records
animals	amphibians	Bufonidae	Rhinella marina	cane toad	Υ			8/1
animals	amphibians	Hylidae	Cyclorana alboguttata	greenstripe frog		С		1/1
animals	amphibians	Hylidae	Cyclorana brevipes	superb collared frog		С		2/1
animals	amphibians	Hylidae	Cyclorana novaehollandiae	eastern snapping frog		С		1/1
animals	amphibians	Hylidae	Litoria caerulea	common green treefrog		С		5/2
animals	amphibians	Hylidae	Litoria fallax	eastern sedgefrog		С		6/1
animals	amphibians	Hylidae	Litoria gracilenta	graceful treefrog		С		2
animals	amphibians	Hylidae	Litoria inermis	bumpy rocketfrog		С		2/1
animals	amphibians	Hylidae	Litoria latopalmata	broad palmed rocketfrog		С		3/1
animals	amphibians	Hylidae	Litoria nasuta	striped rocketfrog		С		4/1
animals	amphibians	Hylidae	Litoria peronii	emerald spotted treefrog		С		1/1
animals	amphibians	Hylidae	Litoria rothii	eastern laughing treefrog		С		5
animals	amphibians	Hylidae	Litoria rubella	ruddy treefrog		С		12/2
animals	amphibians	Hylidae	Litoria wilcoxii	eastern stony creek frog		С		5/1
animals	amphibians	Limnodynastidae	Adelotus brevis	tusked frog		V		2/1
animals	amphibians	Limnodynastidae	Limnodynastes peronii	striped marshfrog		С		3/1
animals	amphibians	Limnodynastidae	Limnodynastes salmini	salmon striped frog		С		1
animals	amphibians	Limnodynastidae	Limnodynastes tasmaniensis	spotted grassfrog		С		4
animals	amphibians	Limnodynastidae	Limnodynastes terraereginae	scarlet sided pobblebonk		С		4/1
animals	amphibians	Limnodynastidae	Platyplectrum ornatum	ornate burrowing frog		C		5
animals	amphibians	Myobatrachidae	Crinia parinsignifera	beeping froglet		С		1
animals	amphibians	Myobatrachidae	Mixophyes fasciolatus	great barred frog		С		2
animals	amphibians	Myobatrachidae	Pseudophryne major	great brown broodfrog		С		5/2
animals	amphibians	Myobatrachidae	Uperoleia laevigata	eastern gungan		С		1
animals	amphibians	Myobatrachidae	Úperoleia rugosa	chubby gungan		С		1
animals	amphibians	Myobatrachidae	Úperoleia sp.	, 0 0		С		1
animals	birds	Acanthizidae	Acanthiza lineata	striated thornbill		C		1
animals	birds	Acanthizidae	Acanthiza pusilla	brown thornbill		С		1
animals	birds	Acanthizidae	Gerygone olivacea	white-throated gerygone		С		8
animals	birds	Acanthizidae	Gerygone palpebrosa	fairy gerygone		C		4
animals	birds	Acanthizidae	Pyrrholaemus sagittatus	speckled warbler		С		1
animals	birds	Acanthizidae	Sericornis frontalis	white-browed scrubwren		С		4
animals	birds	Acanthizidae	Sericornis magnirostra	large-billed scrubwren		С		1
animals	birds	Acanthizidae	Smicrornis brevirostris	weebill		С		1
animals	birds	Accipitridae	Accipiter cirrocephalus	collared sparrowhawk		С		2
animals	birds	Accipitridae	Accipiter fasciatus	brown goshawk		С		2 3
animals	birds	Accipitridae	Accipiter novaehollandiae	grey goshawk		С		2
animals	birds	Accipitridae	Aquila audax	wedge-tailed eagle		С		9
animals	birds	Accipitridae	, Aviceda subcristata	Pacific baza		С		2
animals	birds	Accipitridae	Circus approximans	swamp harrier		С		1
animals	birds	Accipitridae	Circus assimilis	spotted harrier		С		1
animals	birds	Accipitridae	Elanus axillaris	black-shouldered kite		C		2
animals	birds	Accipitridae	Erythrotriorchis radiatus	red goshawk		Е	Е	2
animals	birds	Accipitridae	Haliaeetus leucogaster	white-bellied sea-eagle		С		5
animals	birds	Accipitridae	Haliastur indus	brahminy kite		Č		5 2
animals	birds	Accipitridae	Haliastur sphenurus	whistling kite		Č		17

Kingdom	Class	Family	Scientific Name	Common Name	l	Q	Α	Records
animals	birds	Accipitridae	Hieraaetus morphnoides	little eagle		С		1
animals	birds	Accipitridae	Lophoictinia isura	square-tailed kite		С		3
animals	birds	Accipitridae	Milvus migrans	black kite		С		2
animals	birds	Aegothelidae	Aegotheles cristatus	Australian owlet-nightjar		С		8
animals	birds	Alaudidae	Mirafra javanica	Horsfield's bushlark		Ċ		1
animals	birds	Alcedinidae	Ceyx azureus	azure kingfisher		C C C		5
animals	birds	Alcedinidae	Dacelo leachii	blue-winged kookaburra		Č		1
animals	birds	Alcedinidae	Dacelo novaeguineae	laughing kookaburra		С		47
animals	birds	Alcedinidae	Todiramphus macleayii	forest kingfisher		C		16
animals	birds	Alcedinidae	Todiramphus pyrrhopygius	red-backed kingfisher		C C		1
animals	birds	Alcedinidae	Todiramphus sanctus	sacred kingfisher		Ċ		7
animals	birds	Anatidae	Anas gracilis	grey teal		C		8
animals	birds	Anatidae	Anas superciliosa	Pacific black duck		C C C		18
animals	birds	Anatidae	Aythya australis	hardhead		С		3
animals	birds	Anatidae	Chenonetta jubata	Australian wood duck		C		14
animals	birds	Anatidae	Cygnus atratus	black swan		C C		6
animals	birds	Anatidae	Dendrocygna arcuata	wandering whistling-duck		Č		2
animals	birds	Anatidae	Dendrocygna eytoni	plumed whistling-duck		C C C		3
animals	birds	Anatidae	Nettapus coromandelianus	cotton pygmy-goose		Č		3
animals	birds	Anatidae	Spatula rhynchotis	Australasian shoveler		Č		2
animals	birds	Anhingidae	Anhinga novaehollandiae	Australasian darter		С		12
animals	birds	Apodidae	Apus pacificus	fork-tailed swift		SL		1
animals	birds	Apodidae	Hirundapus caudacutus	white-throated needletail		V	V	4
animals	birds	Ardeidae	Ardea alba modesta	eastern great egret		С		10
animals	birds	Ardeidae	Ardea intermedia	intermediate egret		С		2
animals	birds	Ardeidae	Ardea pacifica	white-necked heron		С		9
animals	birds	Ardeidae	Bubulcus ibis	cattle egret		С		6
animals	birds	Ardeidae	Butorides striata	striated heron		C C C		4
animals	birds	Ardeidae	Egretta garzetta	little egret		C C C		1
animals	birds	Ardeidae	Egretta novaehollandiae	white-faced heron		С		17
animals	birds	Ardeidae	Ixobrychus flavicollis	black bittern		С		1
animals	birds	Ardeidae	Nycticorax caledonicus	nankeen night-heron		C		1
animals	birds	Artamidae	Artamus cyanopterus	dusky woodswallow		С		2
animals	birds	Artamidae	Artamus leucorynchus	white-breasted woodswallow		С		7
animals	birds	Artamidae	Artamus minor	little woodswallow		C C		1
animals	birds	Artamidae	Artamus personatus	masked woodswallow		С		1
animals	birds	Artamidae	Cracticus nigrogularis	pied butcherbird		С		33
animals	birds	Artamidae	Cracticus torquatus	grey butcherbird		С		20
animals	birds	Artamidae	Gymnorhina ṫibicen	Australian magpie		С		45
animals	birds	Artamidae	Strepera graculina	pied currawong		С		22
animals	birds	Burhinidae	Burhinus grallarius	bush stone-curlew		С		3
animals	birds	Cacatuidae	Cacatua galerita	sulphur-crested cockatoo		CCC		3
animals	birds	Cacatuidae	Calyptorhynchus banksii	red-tailed black-cockatoo				6
animals	birds	Cacatuidae	Calyptorhynchus lathami	glossy black-cockatoo		V		1
animals	birds	Cacatuidae	Eolophus roseicapilla	galah		С		8
animals	birds	Cacatuidae	Nymphicus hollandicus	cockatiel		С		2

Kingdom	Class	Family	Scientific Name	Common Name	1 (	Q /	Α	Records
animals	birds	Cacatuidae	Zanda funerea	yellow-tailed black-cockatoo	(			6
animals	birds	Campephagidae	Coracina lineata	barred cuckoo-shrike	(			1
animals	birds	Campephagidae	Coracina novaehollandiae	black-faced cuckoo-shrike	(			26
animals	birds	Campephagidae	Coracina papuensis	white-bellied cuckoo-shrike	(			5
animals	birds	Campephagidae	Edolisoma tenuirostre	common cicadabird	(			4
animals	birds	Campephagidae	Lalage leucomela	varied triller	(			1
animals	birds	Campephagidae	Lalage tricolor	white-winged triller	(			1
animals	birds	Caprimulgidae	Caprimulgus macrurus	large-tailed nightjar	( E			2
animals	birds	Charadriidae	Charadrius mongolus	lesser sand plover	E	E 1	E	1
animals	birds	Charadriidae	Charadrius ruficapillus	red-capped plover	(			1
animals	birds	Charadriidae	Elseyornis melanops	black-fronted dotterel	(			2
animals	birds	Charadriidae	Erythrogonys cinctus	red-kneed dotterel	(			1
animals	birds	Charadriidae	Vanellus miles	masked lapwing	(			3
animals	birds	Charadriidae	Vanellus miles novaehollandiae	masked lapwing (southern subspecies)	(			13
animals	birds	Charadriidae	Vanellus tricolor	banded lapwing	(			1
animals	birds	Ciconiidae	Ephippiorhynchus asiaticus	black-necked stork	(			4
animals	birds	Cisticolidae	Cisticola exilis	golden-headed cisticola	(			7
animals	birds	Climacteridae	Climacteris picumnus	brown treecreeper	(			2
animals	birds	Climacteridae	Cormobates leucophaea	white-throated treecreeper	Ċ			1
animals	birds	Climacteridae	Cormobates leucophaea metastasis	white-throated treecreeper (southern)	Ċ			8
animals	birds	Columbidae	Chalcophaps longirostris	Pacific emerald dove	Ċ			1
animals	birds	Columbidae	Geopelia humeralis	bar-shouldered dove	Č			24
animals	birds	Columbidae	Geopelia placida	peaceful dove	Č			24
animals	birds	Columbidae	Leucosarcia melanoleuca	wonga pigeon	(			3
animals	birds	Columbidae	Lopholaimus antarcticus	topknot pigeon	Č			1
animals	birds	Columbidae	Ocyphaps lophotes	crested pigeon	Ċ			12
animals	birds	Columbidae	Phaps chalcoptera	common bronzewing	Č			2
animals	birds	Columbidae	Ptilinopus regina	rose-crowned fruit-dove	Ċ			1
animals	birds	Coraciidae	Eurystomus orientalis	dollarbird	Ċ			9
animals	birds	Corcoracidae	Corcorax melanorhamphos	white-winged chough	(			8
animals	birds	Corcoracidae	Struthidea cinerea	apostlebird	Č			8
animals	birds	Corvidae	Corvus orru	Torresian crow	Ċ			48
animals	birds	Corvidae	Corvus sp.		Č			1
animals	birds	Cuculidae	Cacomantis flabelliformis	fan-tailed cuckoo	Ċ			8
animals	birds	Cuculidae	Cacomantis pallidus	pallid cuckoo	Ċ			2
animals	birds	Cuculidae	Cacomantis variolosus	brush cuckoo	Č			2
animals	birds	Cuculidae	Centropus phasianinus	pheasant coucal	Č			13
animals	birds	Cuculidae	Chalcites basalis	Horsfield's bronze-cuckoo	Ċ			1
animals	birds	Cuculidae	Chalcites lucidus	shining bronze-cuckoo	Ċ			2
animals	birds	Cuculidae	Chalcites minutillus barnardi	Eastern little bronze-cuckoo	Ċ			3
animals	birds	Cuculidae	Cuculus optatus	oriental cuckoo		SL		6
animals	birds	Cuculidae	Eudynamys orientalis	eastern koel	Č			10
animals	birds	Cuculidae	Scythrops novaehollandiae	channel-billed cuckoo	Č			11
animals	birds	Dicaeidae	Dicaeum hirundinaceum	mistletoebird	Č			13
animals	birds	Dicruridae	Dicrurus bracteatus	spangled drongo	Č			17
animals	birds	Estrildidae	Lonchura castaneothorax	chestnut-breasted mannikin	Č			5

Kingdom	Class	Family	Scientific Name	Common Name	l_	Q	Α	Records
animals	birds	Estrildidae	Neochmia temporalis	red-browed finch		С		2
animals	birds	Estrildidae	Taeniopygia bichenovii	double-barred finch		С		23
animals	birds	Eurostopodidae	Eurostopodus mystacalis	white-throated nightjar		С		2
animals	birds	Falconidae	Falco berigora	brown falcon		С		6
animals	birds	Falconidae	Falco cenchroides	nankeen kestrel		С		10
animals	birds	Falconidae	Falco longipennis	Australian hobby		С		1
animals	birds	Falconidae	Falco peregrinus macropus	Australian peregrine falcon		С		2
animals	birds	Falconidae	Falco subniger	black falcon		С		1
animals	birds	Gruidae	Antigone rubicunda	brolga		С		2
animals	birds	Hirundinidae	Hirundo neoxena	welcome swallow		С		20
animals	birds	Hirundinidae	Petrochelidon ariel	fairy martin		С		126
animals	birds	Hirundinidae	Petrochelidon nigricans	tree martin		С		13
animals	birds	Jacanidae	Irediparra gallinacea	comb-crested jacana		С		9
animals	birds	Laridae	Chlidonias hybrida	whiskered tern		С		1
animals	birds	Laridae	Chlidonias leucopterus	white-winged black tern		SL		1
animals	birds	Laridae	Chroicocephalus novaehollandiae	silver gull		С		1
animals	birds	Laridae	Gelochelidon macrotarsa	Australian tern		SL		1
animals	birds	Laridae	Hydroprogne caspia	Caspian tern		SL		2
animals	birds	Locustellidae	Cincloramphus cruralis	brown songlark		С		1
animals	birds	Locustellidae	Cincloramphus mathewsi	rufous songlark		C		1
animals	birds	Locustellidae	Cincloramphus timoriensis	tawny grassbird		C C		6
animals	birds	Locustellidae	Poodytes gramineus	little grassbird		Č		2
animals	birds	Maluridae	Malurus cyaneus	superb fairy-wren		C		1
animals	birds	Maluridae	Malurus lamberti	variegated fairy-wren		C		2
animals	birds	Maluridae	Malurus melanocephalus	red-backed fairy-wren		Č		16
animals	birds	Megapodiidae	Alectura lathami	Australian brush-turkey		C		4
animals	birds	Meliphagidae	Acanthorhynchus tenuirostris	eastern spinebill		C		1
animals	birds	Meliphagidae	Caligavis chrysops	yellow-faced honeyeater		C		1
animals	birds	Meliphagidae	Conopophila rufogularis	rufous-throated honeyeater		С		3
animals	birds	Meliphagidae	Entomyzon cyanotis	blue-faced honeyeater		C		31
animals	birds	Meliphagidae	Lichenostomus melanops	yellow-tufted honeyeater		C		2
animals	birds	Meliphagidae	Lichmera indistincta	brown honeyeater		С		21
animals	birds	Meliphagidae	Manorina melanocephala	noisy miner		C		22
animals	birds	Meliphagidae	Meliphaga lewinii <sup>'</sup>	Lewin's honeyeater		С		13
animals	birds	Meliphagidae	Melithreptus albogularis	white-throated honeyeater		С		21
animals	birds	Meliphagidae	Melithreptus gularis	black-chinned honeyeater		С		7
animals	birds	Meliphagidae	Melithreptus lunatus	white-naped honeyeater		С		1
animals	birds	Meliphagidae	Myzomela obscura	dusky honeyeater		С		3
animals	birds	Meliphagidae	Myzomela sanguinolenta	scarlet honeyeater		С		18
animals	birds	Meliphagidae	Philemon citreogularis	little friarbird		С		13
animals	birds	Meliphagidae	Philemon corniculatus	noisy friarbird		С		28
animals	birds	Meliphagidae	Plectorhyncha lanceolata	striped honeyeater		C		1
animals	birds	Meliphagidae	Ptilotula fusca	fuscous honeyeater		С		2
animals	birds	Meropidae	Merops ornatus	rainbow bee-eater		Č		18
animals	birds	Monarchidae	Grallina cyanoleuca	magpie-lark		C		29
animals	birds	Monarchidae	Monarcha melanopsis	black-faced monarch		SL		1

Kingdom	Class	Family	Scientific Name	Common Name	I	Q	Α	Records
animals	birds	Monarchidae	Myiagra cyanoleuca	satin flycatcher		SL		2
animals	birds	Monarchidae	Myiagra inquieta	restless flycatcher		С		7
animals	birds	Monarchidae	Myiagra rubecula	leaden flycatcher		С		8
animals	birds	Monarchidae	Symposiachrus trivirgatus	spectacled monarch		SL		1
animals	birds	Motacillidae	Anthus novaeseelandiae	Australasian pipit		С		6
animals	birds	Neosittidae	Daphoenositta chrysoptera	varied sittella		С		8
animals	birds	Oriolidae	Oriolus sagittatus	olive-backed oriole		С		7
animals	birds	Oriolidae	Sphecotheres vieilloti	Australasian figbird		С		19
animals	birds	Pachycephalidae	Colluricincla harmonica	grey shrike-thrush		С		10
animals	birds	Pachycephalidae	Colluricincla megarhyncha	little shrike-thrush		С		3
animals	birds	Pachycephalidae	Pachycephala pectoralis	golden whistler		С		4
animals	birds	Pachycephalidae	Pachycephala rufiventris	rufous whistler		С		18
animals	birds	Pandionidae	Pandion haliaetus cristatus	eastern osprey		SL		7
animals	birds	Pardalotidae	Pardalotus striatus	striated pardalote		С		32
animals	birds	Passeridae	Passer domesticus	house sparrow	Υ			3
animals	birds	Pelecanidae	Pelecanus conspicillatus	Australian pelican		С		10
animals	birds	Petroicidae	Eopsaltria australis	eastern yellow robin		С		3
animals	birds	Petroicidae	Microeca fascinans	jacky winter		С		5
animals	birds	Petroicidae	Petroica goodenovii	red-capped robin		С		1
animals	birds	Petroicidae	Petroica rosea	rose robin		С		4
animals	birds	Phalacrocoracidae	Microcarbo melanoleucos	little pied cormorant		С		14
animals	birds	Phalacrocoracidae	Phalacrocorax carbo	great cormorant		С		5
animals	birds	Phalacrocoracidae	Phalacrocorax sulcirostris	little black cormorant		С		10
animals	birds	Phalacrocoracidae	Phalacrocorax varius	pied cormorant		С		3
animals	birds	Phasianidae	Coturnix pectoralis	stubble quail		С		2
animals	birds	Phasianidae	Synoicus ypsilophorus	brown quail		С		7
animals	birds	Pittidae	Pitta versicolor	noisy pitta		Č		1
animals	birds	Podargidae	Podargus ocellatus plumiferus	plumed frogmouth		V		1
animals	birds	Podargidae	Podargus strigoides	tawny frogmouth		С		8
animals	birds	Podicipedidae	Poliocephalus poliocephalus	hoary-headed grebe		Č		1
animals	birds	Podicipedidae	Tachybaptus novaehollandiae	Australasian grebe		Č		8
animals	birds	Pomatostomidae	Pomatostomus temporalis	grey-crowned babbler		Č		18
animals	birds	Psittaculidae	Alisterus scapularis	Australian king-parrot		Č		28
animals	birds	Psittaculidae	Aprosmictus erythropterus	red-winged parrot		Č		1
animals	birds	Psittaculidae	Glossopsitta concinna	musk lorikeet		С		1
animals	birds	Psittaculidae	Parvipsitta pusilla	little lorikeet		Č		10
animals	birds	Psittaculidae	Platycercus adscitus	pale-headed rosella		Č		20
animals	birds	Psittaculidae	Platycercus eximius	eastern rosella		Č		7
animals	birds	Psittaculidae	Psephotus haematonotus	red-rumped parrot		Č		1
animals	birds	Psittaculidae	Trichoglossus chlorolepidotus	scaly-breasted lorikeet		Č		20
animals	birds	Psittaculidae	Trichoglossus moluccanus	rainbow lorikeet		Č		46
animals	birds	Psophodidae	Psophodes olivaceus	eastern whipbird		č		4
animals	birds	Ptilonorhynchidae	Sericulus chrysocephalus	regent bowerbird		č		1
animals	birds	Rallidae	Amaurornis moluccana	pale-vented bush-hen		Č		2
animals	birds	Rallidae	Fulica atra	Eurasian coot		č		2
animals	birds	Rallidae	Gallinula tenebrosa	dusky moorhen		Č		19
a	245	- Camado	Idia (011001004	addity intollion		_		

Kingdom	Class	Family	Scientific Name	Common Name	I	Q	Α	Records
animals	birds	Rallidae	Gallirallus philippensis	buff-banded rail		С		1
animals	birds	Rallidae	Porphyrio melanotus	purple swamphen		С		3
animals	birds	Recurvirostridae	Himantopus leucocephalus	pied stilt		С		3
animals	birds	Recurvirostridae	Recurvirostra novaehollandiae	red-necked avocet		С		1
animals	birds	Rhipiduridae	Rhipidura albiscapa	grey fantail		С		21
animals	birds	Rhipiduridae	Rhipidura leucophrys	willie wagtail		С		30
animals	birds	Rhipiduridae	Rhipidura rufifrons	rufous fantail		SL		1
animals	birds	Scolopacidae	Actitis hypoleucos	common sandpiper		SL		1
animals	birds	Scolopacidae	Arenaria interpres	ruddy turnstone		SL	V	1
animals	birds	Scolopacidae	Calidris acuminata	sharp-tailed sandpiper		SL	V	1
animals	birds	Scolopacidae	Gallinago hardwickii	Latham's snipe		SL	V	1
animals	birds	Scolopacidae	Tringa nebularia	common greenshank		SL	E	1
animals	birds	Scolopacidae	Tringa stagnatilis	marsh sandpiper		SL		1
animals	birds	Strigidae	Ninox boobook	southern boobook		С		10
animals	birds	Strigidae	Ninox connivens	barking owl		С		5
animals	birds	Strigidae	Ninox strenua	powerful owl		V		2
animals	birds	Threskiornithidae	Platalea regia	royal spoonbill		С		2
animals	birds	Threskiornithidae	Plegadis falcinellus	glossy ibis		SL		1
animals	birds	Threskiornithidae	Threskiornis molucca	Australian white ibis		С		7
animals	birds	Threskiornithidae	Threskiornis spinicollis	straw-necked ibis		С		9
animals	birds	Turnicidae	Turnix melanogaster	black-breasted button-quail		V	V	4
animals	birds	Turnicidae	Turnix varius	painted button-quail		С		1
animals	birds	Tytonidae	Tyto javanica	eastern barn owl		С		2
animals	birds	Tytonidae	Tyto longimembris	eastern grass owl		С		2
animals	birds	Zosteropidae	Zosterops lateralis	silvereye		С		7
animals	insects	Hesperiidae	Telicota ancilla ancilla	greenish darter				1
animals	insects	Nymphalidae	Charaxes sempronius sempronius	tailed emperor				1
animals	insects	Papilionidae	Papilio anactus	dainty swallowtail				1
animals	lobe-finned fishes	Ceratodontidae	Neoceratodus forsteri	Australian lungfish			V	13
animals	mammals	Acrobatidae	Acrobates pygmaeus	feathertail glider		С		2
animals	mammals	Bovidae	Bos taurus	European cattle	Υ			2
animals	mammals	Canidae	Canis familiaris (dingo)	dingo				1
animals	mammals	Dasyuridae	Planigale maculata	common planigale		С		2
animals	mammals	Dasyuridae	Sminthopsis murina	common dunnart		С		1
animals	mammals	Equidae	Equus caballus	horse	Υ			1
animals	mammals	Felidae	Felis catus	cat	Υ			1
animals	mammals	Leporidae	Lepus europaeus	European brown hare	Υ			2
animals	mammals	Leporidae	Oryctolagus cuniculus	rabbit rabbit	Υ			1
animals	mammals	Macropodidae	Macropus giganteus	eastern grey kangaroo		С		2
animals	mammals	Macropodidae	Notamacropus dorsalis	black-striped wallaby		С		1
animals	mammals	Macropodidae	Notamacropus parryi	whiptail wallaby		С		5
animals	mammals	Macropodidae	Notamacropus rufogriseus	red-necked wallaby		С		4
animals	mammals	Macropodidae	Thylogale stigmatica	red-legged pademelon		С		1
animals	mammals	Macropodidae	Wallabia bicolor	swamp wallaby		С		2
animals	mammals	Miniopteridae	Miniopterus australis	little bent-wing bat		C		5/4
animals	mammals	Miniopteridae	Miniopterus orianae oceanensis	eastern bent-wing bat		С		12/10

Kingdom	Class	Family	Scientific Name	Common Name	I	Q	Α	Records
animals	mammals	Muridae	Hydromys chrysogaster	water rat		С		2
animals	mammals	Muridae	Melomys cervinipes	fawn-footed melomys		С		1
animals	mammals	Muridae	Mus musculus	house mouse	Υ			1
animals	mammals	Muridae	Rattus sordidus	canefield rat		С		1
animals	mammals	Muridae	Rattus tunneyi	pale field-rat		С		1
animals	mammals	Ornithorhynchidae	Ornithorhynchus anatinus	platypus		SL		2
animals	mammals	Peramelidae	Isoodon macrourus	northern brown bandicoot		С		1
animals	mammals	Petauridae	Petaurus australis australis	yellow-bellied glider (southern subspecies)		V	V	1
animals	mammals	Petauridae	Petaurus norfolcensis	squirrel glider		С		1
animals	mammals	Petauridae	Petaurus notatus	Krefft's glider		С		1
animals	mammals	Phalangeridae	Trichosurus vulpecula	common brushtail possum		Ċ		3
animals	mammals	Phascolarctidae	Phascolarctos cinereus	koala		C E	Е	4
animals	mammals	Potoroidae	Aepyprymnus rufescens	rufous bettong		С		3/1
animals	mammals	Pseudocheiridae	Petauroides volans volans	southern greater glider			Е	3
animals	mammals	Pteropodidae	Pteropus poliocephalus	grey-headed flying-fox		E C	V	1
animals	mammals	Pteropodidae	Pteropus scapulatus	little red flying-fox		Č		1
animals	mammals	Pteropodidae	Pteropus sp.	flying-fox		С		1
animals	mammals	Tachyglossidae	Tachyglossus aculeatus	short-beaked echidna		ŠL		3
animals	mammals	Vespertilionidae	Vespadelus troughtoni	eastern cave bat		Č		2/2
animals	ray-finned fishes	Eleotridae	Hypseleotris galii	firetail gudgeon				1
animals	ray-finned fishes	Poeciliidae	Gambusia holbrooki	mosquitofish	Υ			1
animals	ray-finned fishes	Terapontidae	Leiopotherapon unicolor	spangled perch				2/2
animals	reptiles	Agamidae	Chlamydosaurus kingii	frilled lizard		С		2
animals	reptiles	Agamidae	Diporiphora australis	tommy roundhead		С		1
animals	reptiles	Agamidae	Intellagama lesueurii	eastern water dragon		С		3/1
animals	reptiles	Agamidae	Pogona barbata	bearded dragon		Č		3
animals	reptiles	Boidae	Morelia spilota	carpet python		C		2
animals	reptiles	Carphodactylidae	Saltuarius salebrosus	rough-throated leaf-tailed gecko		С		1
animals	reptiles	Chelidae	Chelodina expansa	broad-shelled river turtle		Č		3
animals	reptiles	Chelidae	Chelodina longicollis	eastern snake-necked turtle		C		1
animals	reptiles	Chelidae	Elseya albagula	white-throated snapping turtle		CR	CE	6
animals	reptiles	Chelidae	Emydura macquarii krefftii	Krefft's river turtle		C	_	6
animals	reptiles	Chelidae	Wollumbinia latisternum	saw-shelled turtle		C		3
animals	reptiles	Colubridae	Boiga irregularis	brown tree snake		С		2/1
animals	reptiles	Colubridae	Dendrelaphis punctulatus	green tree snake		С		2
animals	reptiles	Colubridae	Tropidonophis mairii	freshwater snake		C		1
animals	reptiles	Diplodactylidae	Oedura tryoni	southern spotted velvet gecko		C		1
animals	reptiles	Elapidae	Cryptophis nigrescens	eastern small-eyed snake				1
animals	reptiles	Elapidae	Demansia psammophis	yellow-faced whipsnake		C C		1
animals	reptiles	Elapidae	Demansia vestigiata	lesser black whipsnake		Č		2
animals	reptiles	Elapidae	Furina diadema	red-naped snake		Ċ		1
animals	reptiles	Elapidae	Hoplocephalus bitorquatus	pale-headed snake		C C C		1
animals	reptiles	Elapidae	Pseudechis porphyriacus	red-bellied black snake		С		2
animals	reptiles	Elapidae	Pseudonaja textilis	eastern brown snake		Ċ		2
animals	reptiles	Elapidae	Vermicella annulata	bandy-bandy		C C		1

Kingdom	Class	Family	Scientific Name	Common Name	I	Q	Α	Records
animals	reptiles	Gekkonidae	Gehyra versicolor			С		1
animals	reptiles	Gekkonidae	Hemidactylus frenatus	house gecko	Υ			1/1
animals	reptiles	Gekkonidae	Heteronotia binoei	Bynoe's gecko		С		1
animals	reptiles	Pygopodidae	Lialis burtonis	Burton's legless lizard		Č		1
animals	reptiles	Scincidae	Anomalopus verreauxii	three-clawed worm-skink		Č		1
animals	reptiles	Scincidae	Calyptotis scutirostrum	scute-snouted calyptotis		Č		1
animals	reptiles	Scincidae	Carlia pectoralis sensu lato	oddio oriodiod caryptolio		č		1
animals	reptiles	Scincidae	Carlia schmeltzii	robust rainbow-skink		č		2/1
animals	reptiles	Scincidae	Carlia vivax	tussock rainbow-skink		Č		1
animals	reptiles	Scincidae	Concinnia tenuis	bar-sided skink		Č		1
animals	reptiles	Scincidae	Cryptoblepharus pulcher pulcher	elegant snake-eyed skink		Č		2
animals	reptiles	Scincidae		straight-browed ctenotus		C C		1
		Scincidae	Ctenotus spaldingi			Ċ		1
animals	reptiles		Ctenotus taeniolatus	copper-tailed skink		C		1
animals	reptiles	Scincidae	Cyclodomorphus gerrardii	pink-tongued lizard		C		1
animals	reptiles	Scincidae	Eremiascincus richardsonii	broad-banded sand swimmer		С		1
animals	reptiles	Scincidae	Eulamprus quoyii	eastern water skink		С		2
animals	reptiles	Scincidae	Lampropholis adonis	diamond-shielded sunskink		С		1
animals	reptiles	Scincidae	Lampropholis delicata	dark-flecked garden sunskink		С		1
animals	reptiles	Scincidae	Lygisaurus foliorum	tree-base litter-skink		С		1
animals	reptiles	Scincidae	Ophioscincus ophioscincus	yolk-bellied snake-skink		С		1
animals	reptiles	Scincidae	Tiliqua scincoides scincoides	eastern bluetongue		C		1
animals	reptiles	Typhlopidae	Anilios ligatus	robust blind snake		С		1
animals	reptiles	Varanidae	Varanus gouldii	sand monitor		С		1
animals	reptiles	Varanidae	Varanus tristis	black-tailed monitor		С		1
animals	reptiles	Varanidae	Varanus varius	lace monitor		С		1
plants	land plants	Acanthaceae	Dyschoriste depressa		Υ			1/1
plants	land plants	Acanthaceae	Pseuderanthemum tenellum			С		3/1
plants	land plants	Acanthaceae	Pseuderanthemum variabile	pastel flower		С		1
plants	land plants	Acanthaceae	Thunbergia alata	black-eyed Susan	Υ			1
plants	land plants	Amaranthaceae	Achyranthes aspera	•		С		1
plants	land plants	Amaranthaceae	Amaranthus interruptus			С		2/2
plants	land plants	Amaranthaceae	Amaranthus spinosus	needle burr	Υ			1/1
plants	land plants	Amaranthaceae	Nyssanthes diffusa	barbed-wire weed		С		1/1
plants	land plants	Anacardiaceae	Mangifera indica	mango	Υ			1
plants	land plants	Anacardiaceae	Pleiogynium timorense	Burdekin plum		С		2/1
plants	land plants	Anacardiaceae	Rhodosphaera rhodanthema	tulip satinwood		Č		1
plants	land plants	Annonaceae	Fitzalania bidwillii	tanp dammodd		Č		2/2
plants	land plants	Annonaceae	Fitzalania heteropetala			Č		1
	Taradásta se a	Annonaceae	Huberantha nitidissima			č		1
plants plants	land plants	Annonaceae	Melodorum leichhardtii			č		2
plants	land plants	Apiaceae	Cyclospermum leptophyllum		Υ	O		1/1
plants	land plants	Apiaceae	Platysace linearifolia		I	C		1/1
	land plants		Alstonia constricta	bitterbark		C		
plants	•	Apocynaceae	Alyxia ruscifolia	Dillerbark		C		2
plants	land plants	Apocynaceae	,	rad band asttanbuch	V	C		4
plants	land plants	Apocynaceae	Asclepias curassavica	red-head cottonbush	Υ	_		2/1
plants	land plants	Apocynaceae	Carissa ovata	currantbush		С		4/1

Kingdom	Class	Family	Scientific Name	Common Name	1	Q	Α	Records
plants	land plants	Apocynaceae	Catharanthus roseus	pink periwinkle	Υ			1
plants	land plants	Apocynaceae	Gymnanthera oblonga	·		С		1/1
plants	land plants	Apocynaceae	Hoya australis			С		1
plants	land plants	Apocynaceae	Leichhardtia brevis			С		2/2
plants	land plants	Apocynaceae	Leichhardtia racemosa			С		1/1
plants	land plants	Apocynaceae	Melodinus australis	southern melodinus		CCC		1
plants	land plants	Apocynaceae	Parsonsia eucalyptophylla	gargaloo		С		1/1
plants	land plants	Apocynaceae	Parsonsia leichhardtii	black silkpod		С		1
plants	land plants	Apocynaceae	Parsonsia rotata	veinless silkpod		С		2
plants	land plants	Apocynaceae	Parsonsia velutina	hairy silkpod		0000000		3/1
plants	land plants	Apocynaceae	Secamone elliptica			С		2
plants	land plants	Apocynaceae	Tabernaemontana pandacaqui	banana bush		С		2
plants	land plants	Apocynaceae	Vincetoxicum grandiflorum			С		1
plants	land plants	Apocynaceae	Vincetoxicum ovatum			С		1
plants	land plants	Araceae	Alocasia brisbanensis			С		1
plants	land plants	Araliaceae	Hydrocotyle acutiloba			С		1/1
plants	land plants	Araliaceae	Hydrocotyle elegans			С		1/1
plants	land plants	Araliaceae	Polyscias elegans	celery wood		С		3
plants	land plants	Araucariaceae	Araucaria cunninghamii	hoop pine		С		1
plants	land plants	Aristolochiaceae	Aristolochia elegans	calico-flower	Υ			1
plants	land plants	Asparagaceae	Asparagus plumosus	feathered asparagus fern	Υ			1
plants	land plants	Aspleniaceae	Asplenium attenuatum	walking fern		С		2
plants	land plants	Aspleniaceae	Asplenium attenuatum var. attenuatum			С		2/2
plants	land plants	Aspleniaceae	Asplenium paleaceum	scaly asplenium		С		1/1
plants	land plants	Asteraceae	Ageratum houstonianum	blue billygoat weed	Υ			1
plants	land plants	Asteraceae	Bidens pilosa		Υ			1
plants	land plants	Asteraceae	Cirsium vulgare	spear thistle	Υ			1
plants	land plants	Asteraceae	Glossocardia bidens	native cobbler's pegs		С		1/1
plants	land plants	Asteraceae	Peripleura hispidula var. setosa			С		1/1
plants	land plants	Asteraceae	Praxelis clematidea		Υ			2/1
plants	land plants	Asteraceae	Pterocaulon redolens			С		1/1
plants	land plants	Asteraceae	Senecio quadridentatus	cotton fireweed		С		1/1
plants	land plants	Asteraceae	Sigesbeckia orientalis	Indian weed		С		1/1
plants	land plants	Asteraceae	Sphaeromorphaea subintegra			С		2/2
plants	land plants	Asteraceae	Symphyotrichum subulatum		Υ			1
plants	land plants	Asteraceae	Xanthium occidentale		Υ			1/1
plants	land plants	Bignoniaceae	Dolichandra unguis-cati	cat's claw creeper	Υ			7/2
plants	land plants	Bignoniaceae	Pandorea jasminoides	·		С		1
plants	land plants	Bignoniaceae	Pandorea pandorana	wonga vine		С		2
plants	land plants	Bignoniaceae	Tecoma stans var. stans	•	Υ			1/1
plants	land plants	Blechnaceae	Blechnum neohollandicum			С		1
plants	land plants	Blechnaceae	Blechnum spinulosum			SL		1
plants	land plants	Boraginaceae	Heliotropium amplexicaule	blue heliotrope	Υ			2/1
plants	land plants	Campanulaceae	Lobelia membranacea	·		NT		2/2
plants	land plants	Campanulaceae	Lobelia purpurascens	white root		SL		1/1
plants	land plants	Campanulaceae	Lobelia quadrangularis			SL		1/1

Kingdom	Class	Family	Scientific Name	Common Name	Ī	Q	Α	Records
plants	land plants	Cannabaceae	Aphananthe philippinensis			С		4/1
plants	land plants	Cannabaceae	Trema tomentosa var. tomentosa			С		1/1
plants	land plants	Capparaceae	Capparis arborea	brush caper berry		С		3
plants	land plants	Capparaceae	Capparis sarmentosa	scrambling caper		С		2
plants	land plants	Caryophyllaceae	Stellaria media	chickweed	Υ			1/1
plants	land plants	Casuarinaceae	Casuarina cristata	belah		С		1
plants	land plants	Casuarinaceae	Casuarina cunninghamiana			С		1
plants	land plants	Celastraceae	Celastrus subspicata	large-leaved staffvine		С		2
plants	land plants	Celastraceae	Denhamia disperma	-		C C		2
plants	land plants	Celastraceae	Pleurostylia opposita			С		1
plants	land plants	Celastraceae	Siphonodon australis	ivorywood		С		3
plants	land plants	Commelinaceae	Commelina lanceolata	•		C C		1/1
plants	land plants	Commelinaceae	Murdannia graminea	murdannia		С		1/1
plants	land plants	Commelinaceae	Murdannia nudiflora		Υ			1/1
plants	land plants	Convolvulaceae	Polymeria calycina	pink bindweed		С		1/1
plants	land plants	Cornaceae	Alangium polyosmoides subsp. polyosmoides	•		С		1
plants	land plants	Cornaceae	Alangium polyosmoides subsp. tomentosum			С		1
plants	land plants	Cucurbitaceae	Cucumis metuliferus	prickly cucumber	Υ			1
plants	land plants	Cucurbitaceae	Diplocyclos palmatus	, ,		С		1
plants	land plants	Cycadaceae	Cycas megacarpa			Ε	Е	11/10
plants	land plants	Cyperaceae	Abildgaardia ovata			С		1/1
plants	land plants	Cyperaceae	Bulbostylis barbata			С		1/1
plants	land plants	Cyperaceae	Cyperus aggregatus		Υ			1/1
plants	land plants	Cyperaceae	Cyperus bowmanni			С		1/1
plants	land plants	Cyperaceae	Cyperus brevifolius	Mullumbimby couch	Υ			1/1
plants	land plants	Cyperaceae	Cyperus compressus	,	Υ			2/2
plants	land plants	Cyperaceae	Cyperus cuspidatus			С		1/1
plants	land plants	Cyperaceae	Cyperus cyperoides			С		1/1
plants	land plants	Cyperaceae	Cyperus distans					1/1
plants	land plants	Cyperaceae	Cyperus exaltatus	tall flatsedge		С		1
plants	land plants	Cyperaceae	Cyperus flavidus	<b>G</b>		С		1/1
plants	land plants	Cyperaceae	Cyperus fulvus			С		3/3
plants	land plants	Cyperaceae	Cyperus gracilis			000000		1/1
plants	land plants	Cyperaceae	Cyperus leiocaulon			С		1/1
plants	land plants	Cyperaceae	Cyperus leptocarpus			C C		1/1
plants	land plants	Cyperaceae	Cyperus nervulosus			С		1/1
plants	land plants	Cyperaceae	Cyperus polystachyos			С		1
plants	land plants	Cyperaceae	Cyperus procerus			С		1/1
plants	land plants	Cyperaceae	Cyperus rotundus	nutgrass	Υ			1/1
plants	land plants	Cyperaceae	Cyperus sculptus	Č		С		1/1
plants	land plants	Cyperaceae	Cyperus sesquiflorus		Υ			1/1
plants	land plants	Cyperaceae	Cyperus squarrosus	bearded flatsedge		С		1/1
plants	land plants	Cyperaceae	Fimbristylis acicularis	3		С		1/1
plants	land plants	Cyperaceae	Fimbristylis cinnamometorum			С		1/1
plants	land plants	Cyperaceae	Fimbristylis dichotoma	common fringe-rush		Č		2/2
plants	land plants	Cyperaceae	Fimbristylis microcarya	3		C		1/1

Kingdom	Class	Family	Scientific Name	Common Name	I	Q	Α	Records
plants	land plants	Cyperaceae	Gahnia aspera			С		1
plants	land plants	Cyperaceae	Gahnia sieberiana	sword grass		C C		1
plants	land plants	Cyperaceae	Lepidosperma laterale	_		С		2/2
plants	land plants	Cyperaceae	Lepidosperma longitudinale	pithy swordsedge		С		1
plants	land plants	Cyperaceae	Schoenoplectus tabernaemontani			С		1
plants	land plants	Cyperaceae	Schoenus brevifolius			C C C		1
plants	land plants	Cyperaceae	Scleria brownii			С		1/1
plants	land plants	Dioscoreaceae	Dioscorea transversa	native yam		С		1
plants	land plants	Droseraceae	Drosera spatulata			SL		1
plants	land plants	Dryopteridaceae	Lastreopsis decomposita	trim shield fern		SL		1
plants	land plants	Dryopteridaceae	Lastreopsis tenera			SL		1/1
plants	land plants	Ebenaceae	Diospyros australis	black plum		C C		4/1
plants	land plants	Ebenaceae	Diospyros fasciculosa	grey ebony		С		3
plants	land plants	Ebenaceae	Diospyros geminata	scaly ebony		000000		2
plants	land plants	Ebenaceae	Diospyros pentamera	myrtle ebony		С		2
plants	land plants	Elaeocarpaceae	Elaeocarpus obovatus	blueberry ash		С		1
plants	land plants	Erpodiaceae	Solmsiella solmsiellacea			С		1/1
plants	land plants	Erythroxylaceae	Erythroxylum australe	cocaine tree		С		1
plants	land plants	Euphorbiaceae	Alchornea ilicifolia	native holly		С		2
plants	land plants	Euphorbiaceae	Baloghia inophylla	scrub bloodwood		C C C		1/1
plants	land plants	Euphorbiaceae	Croton acronychioides	thick-leaved croton		С		2/1
plants	land plants	Euphorbiaceae	Croton insularis	Queensland cascarilla		С		1
plants	land plants	Euphorbiaceae	Croton stigmatosus	white croton		C C		1
plants	land plants	Euphorbiaceae	Mallotus claoxyloides	green kamala		С		2/1
plants	land plants	Euphorbiaceae	Mallotus discolor	white kamala		С		2
plants	land plants	Euphorbiaceae	Mallotus philippensis	red kamala		С		3
plants	land plants	Euphorbiaceae	Ricinus communis	castor oil bush	Υ			1
plants	land plants	Euphorbiaceae	Tragia novae-hollandiae	stinging-vine		С		1
plants	land plants	Frullaniaceae	Frullania rubella			С		4/4
plants	land plants	Goodeniaceae	Goodenia rotundifolia			С		1/1
plants	land plants	Haloragaceae	Myriophyllum					1
plants	land plants	Haloragaceae	Myriophyllum verrucosum	water milfoil		С		1/1
plants	land plants	Hemerocallidaceae	Dianella caerulea var. petasmatodes			C C		1/1
plants	land plants	Hemerocallidaceae	Geitonoplesium cymosum	scrambling lily		С		4
plants	land plants	Hydrocharitaceae	Egeria densa	dense waterweed	Υ			1
plants	land plants	Juncaceae	Juncus continuus			С		1
plants	land plants	Lamiaceae	Anisomeles moschata			С		2/2
plants	land plants	Lamiaceae	Callicarpa pedunculata	velvet leaf		С		1/1
plants	land plants	Lamiaceae	Clerodendrum floribundum			С		1
plants	land plants	Lamiaceae	Clerodendrum longiflorum var. glabrum			С		1/1
plants	land plants	Lamiaceae	Coleus graveolens			С		1/1
plants	land plants	Lamiaceae	Glossocarya hemiderma			С		1
plants	land plants	Lamiaceae	Leucas lavandulifolia		Υ			2/2
plants	land plants	Lamiaceae	Mentha satureioides	native pennyroyal		С		2/2
plants	land plants	Lamiaceae	Mesosphaerum suaveolens		Υ			1/1
plants	land plants	Lamiaceae	Vitex lignum-vitae			С		2

Kingdom	Class	Family	Scientific Name	Common Name	I	Q	Α	Records
plants	land plants	Lamiaceae	Vitex melicopea			С		2
plants	land plants	Lauraceae	Cryptocarya hypospodia	north Queensland purple laurel		С		1
plants	land plants	Lauraceae	Cryptocarya microneura	murrogun		С		1
plants	land plants	Lauraceae	Cryptocarya triplinervis	, and the second		С		2
plants	land plants	Lauraceae	Endiandra muelleri			С		1
plants	land plants	Laxmanniaceae	Eustrephus latifolius	wombat berry		C C		2
plants	land plants	Laxmanniaceae	Lomandra beaniana	•		C C		1/1
plants	land plants	Laxmanniaceae	Lomandra filiformis subsp. filiformis			С		1/1
plants	land plants	Laxmanniaceae	Lomandra longifolia			С		1
plants	land plants	Leguminosae	Acacia aulacocarpa			С		2
plants	land plants	Leguminosae	Acacia conferta			С		2/2
plants	land plants	Leguminosae	Acacia crassa subsp. longicoma			С		4/4
plants	land plants	Leguminosae	Acacia disparrima subsp. disparrima			С		4/4
plants	land plants	Leguminosae	Acacia harpophylla	brigalow		00000		1
plants	land plants	Leguminosae	Acacia leiocalyx subsp. leiocalyx	-		С		1/1
plants	land plants	Leguminosae	Acacia maidenii	Maiden's wattle		С		2/1
plants	land plants	Leguminosae	Acacia melanoxylon	blackwood		С		1
plants	land plants	Leguminosae	Acacia penninervis var. longiracemosa			C C		1/1
plants	land plants	Leguminosae	Acacia penninervis var. penninervis			С		1/1
plants	land plants	Leguminosae	Austrosteenisia blackii	bloodvine		С		3
plants	land plants	Leguminosae	Castanospermum australe	black bean		С		3/1
plants	land plants	Leguminosae	Chamaecrista rotundifolia var. rotundifolia		Υ			1/1
plants	land plants	Leguminosae	Crotalaria calycina			С		1/1
plants	land plants	Leguminosae	Crotalaria incana subsp. incana		Υ			1/1
plants	land plants	Leguminosae	Crotalaria spectabilis	showy rattlepod	Υ			1/1
plants	land plants	Leguminosae	Ctenodon falcatus		Υ			1/1
plants	land plants	Leguminosae	Cullen tenax	emu-foot		С		1
plants	land plants	Leguminosae	Desmodium tortuosum	Florida beggar-weed	Υ			1/1
plants	land plants	Leguminosae	Desmodium triflorum		Υ			1/1
plants	land plants	Leguminosae	Erythrina vespertilio subsp. vespertilio			С		1/1
plants	land plants	Leguminosae	Galactia tenuiflora var. lucida			С		1/1
plants	land plants	Leguminosae	Hardenbergia violacea			С		1/1
plants	land plants	Leguminosae	Indigofera suffruticosa		Υ			1/1
plants	land plants	Leguminosae	Indigofera trifoliata			С		1/1
plants	land plants	Leguminosae	Macrotyloma axillare var. axillare		Υ			1/1
plants	land plants	Leguminosae	Mezoneuron nitens			С		1/1
plants	land plants	Leguminosae	Pararchidendron pruinosum			С		1
plants	land plants	Leguminosae	Pycnospora lutescens	pycnospora		С		1/1
plants	land plants	Leguminosae	Senna					1
plants	land plants	Leguminosae	Senna gaudichaudii			С		2/2
plants	land plants	Leguminosae	Tephrosia astragaloides			C C		2/2
plants	land plants	Leguminosae	Tephrosia juncea			С		1/1
plants	land plants	Leguminosae	Tephrosia rufula			С		1/1
plants	land plants	Leguminosae	Vachellia bidwillii			С		2/1
plants	land plants	Leguminosae	Zornia floribunda			С		1/1
plants	land plants	Leguminosae	Zornia muriculata subsp. muriculata			С		1/1

Kingdom	Class	Family	Scientific Name	Common Name	l	Q	Α	Records
plants	land plants	Linderniaceae	Artanema fimbriatum			С		1/1
plants	land plants	Linderniaceae	Torenia crustacea			С		1/1
plants	land plants	Lindsaeaceae	Lindsaea ensifolia			С		1
plants	land plants	Loganiaceae	Strychnos psilosperma	strychnine tree		С		2
plants	land plants	Lygodiaceae	Lygodium microphyllum	snake fern		С		1
plants	land plants	Lythraceae	Cuphea carthagenensis		Υ			1/1
plants	land plants	Malvaceae	Abutilon auritum	Chinese lantern		С		2/1
plants	land plants	Malvaceae	Abutilon grandifolium		Υ			1
plants	land plants	Malvaceae	Hibiscus divaricatus			С		1
plants	land plants	Malvaceae	Malvastrum coromandelianum subsp. coromar	ndelianum	Υ			2/1
, plants	land plants	Malvaceae	Sida cordifolia		Υ			2/1
, plants	land plants	Meliaceae	Melia azedarach	white cedar		С		2
plants	land plants	Meliaceae	Owenia venosa	crow's apple		C		1
plants	land plants	Meliaceae	Turraea pubescens	native honeysuckle		C		2
plants	land plants	Menispermaceae	Hypserpa decumbens			С		1
plants	land plants	Menispermaceae	Legnephora moorei			Č		3
plants	land plants	Menispermaceae	Pleogyne australis	wiry grape		Č		3
plants	land plants	Menispermaceae	Stephania japonica	) 9p		Č		1
plants	land plants	Menyanthaceae	Nymphoides indica	water snowflake		C SL		1
plants	land plants	Monimiaceae	Wilkiea macrophylla	large-leaved wilkiea		Č_		1
plants	land plants	Moraceae	Ficus coronata	creek sandpaper fig		C C		1
plants	land plants	Moraceae	Ficus fraseri	white sandpaper fig		Č		1
plants	land plants	Moraceae	Ficus macrophylla forma macrophylla	Moreton Bay fig		č		2
plants	land plants	Moraceae	Ficus opposita	e.e.e.e. zayg		00000000000		1
plants	land plants	Moraceae	Ficus racemosa var. racemosa			Č		3
plants	land plants	Moraceae	Maclura cochinchinensis	cockspur thorn		Č		2
plants	land plants	Moraceae	Malaisia scandens subsp. scandens	ookopur mem		Č		4
plants	land plants	Moraceae	Streblus brunonianus	whalebone tree		C		6/2
plants	land plants	Myrsinaceae	Embelia australiana	embelia		Ċ		2
plants	land plants	Myrsinaceae	Myrsine variabilis	Chibolia		C		2
plants	land plants	Myrtaceae	Angophora subvelutina			C		1
plants	land plants	Myrtaceae	Corymbia citriodora subsp. citriodora			C		2
plants	land plants	Myrtaceae	Corymbia clarksoniana			C		1/1
plants	land plants	Myrtaceae	Corymbia eightsoinana Corymbia erythrophloia	variable-barked bloodwood		Č		2/2
plants	land plants	Myrtaceae	Corymbia intermedia	pink bloodwood		Č		3
plants	land plants	Myrtaceae	Corymbia tressellaris	Moreton Bay ash		C		1
plants	land plants	Myrtaceae	Corymbia tessellaris Corymbia trachyphloia subsp. trachyphloia	Moreton bay asin		Č		1
•	•		Eucalyptus acmenoides			C		2
plants	land plants	Myrtaceae		narrow-leaved red ironbark		Č		3/1
plants	land plants	Myrtaceae	Eucalyptus crebra			Č		2
plants	•	Myrtaceae	Eucalyptus exserta	Queensland peppermint		V	V	4
plants	land plants	Myrtaceae	Eucalyptus hallii	Goodwood gum			V	1
plants	land plants	Myrtaceae	Eucalyptus melanophloia	gum topped boy		C		   1/4
plants	land plants	Myrtaceae	Eucalyptus moluccana	gum-topped box		C		1/1
plants	land plants	Myrtaceae	Eucalyptus portuensis			C		1/1
plants	land plants	Myrtaceae	Eucalyptus siderophloia			$\mathcal{C}$		1/1
plants	land plants	Myrtaceae	Eucalyptus tereticornis			С		4

Kingdom	Class	Family	Scientific Name	Common Name	İ	Q	Α	Records
plants	land plants	Myrtaceae	Gossia bidwillii			С		3
plants	land plants	Myrtaceae	Lophostemon confertus	brush box		С		5/3
plants	land plants	Myrtaceae	Melaleuca bracteata			С		1
plants	land plants	Myrtaceae	Melaleuca cheelii			NT		1
plants	land plants	Myrtaceae	Melaleuca trichostachya			С		2
plants	land plants	Myrtaceae	Melaleuca viminalis			С		2
plants	land plants	Myrtaceae	Psidium guajava	guava	Υ			1/1
plants	land plants	Myrtaceae	Rhodamnia dumicola	rib-fruited malletwood		Е		1
plants	land plants	Myrtaceae	Syzygium australe	scrub cherry		С		2
plants	land plants	Myrtaceae	Syzygium francisii	giant watergum		С		2
plants	land plants	Myrtaceae	Waterhousea floribunda	weeping lilly pilly		С		3/1
, plants	land plants	Oleaceae	Jasminum simplicifolium subsp. australiense	1 3 71 7		С		3/1
plants	land plants	Oleaceae	Notelaea microcarpa			C		2
plants	land plants	Onagraceae	Ludwigia peploides subsp. montevidensis			C		1
plants	land plants	Ophioglossaceae	Ophioglossum reticulatum			C		1/1
plants	land plants	Orchidaceae	Bulbophyllum schillerianum	red rope orchid		ŠL		1/1
plants	land plants	Orchidaceae	Cymbidium canaliculatum			SL		1/1
plants	land plants	Orchidaceae	Dendrobium monophyllum			SL		1/1
plants	land plants	Orchidaceae	Dendrobium speciosum subsp. grandiflorum			SL		2/2
plants	land plants	Orchidaceae	Dendrobium tetragonum	tree spider orchid		SL		1
plants	land plants	Orchidaceae	Dockrillia bowmanii	scrub pencil orchid		SL		1/1
plants	land plants	Orchidaceae	Dockrillia linguiformis	tongue orchid		SL		1/1
plants	land plants	Orchidaceae	Oberonia complanata	torigue erema		SL		1/1
plants	land plants	Orchidaceae	Sarcochilus ceciliae	fairy bells		SL		1/1
plants	land plants	Orthotrichaceae	Macromitrium aurescens	rany bono		C		1/1
plants	land plants	Oxalidaceae	Oxalis corniculata		Υ	Ū		1
plants	land plants	Papaveraceae	Argemone ochroleuca subsp. ochroleuca	Mexican poppy	Ý			i
plants	land plants	Passifloraceae	Passiflora aurantia	moxical poppy	•	С		i
plants	land plants	Passifloraceae	Passiflora aurantia var. aurantia			Č		2/2
plants	land plants	Passifloraceae	Passiflora foetida		Υ	Ü		2/2
plants	land plants	Passifloraceae	Passiflora pallida		Ý			1/1
plants	land plants	Passifloraceae	Passiflora subpeltata	white passion flower	Y			1
plants	land plants	Petiveriaceae	Rivina humilis	winto passion nower	Ý			i
plants	land plants	Phyllanthaceae	Actephila mooreana		•	С		1
plants	land plants	Phyllanthaceae	Breynia oblongifolia			Č		3/1
plants	land plants	Phyllanthaceae	Bridelia exaltata			č		1
plants	land plants	Phyllanthaceae	Bridelia leichhardtii			Č		1
plants	land plants	Phyllanthaceae	Cleistanthus cunninghamii	omega		Č		3
plants	land plants	Phyllanthaceae	Glochidion ferdinandi var. ferdinandi	omega		C		1/1
plants	land plants	Phyllanthaceae	Phyllanthus novae-hollandiae			Č		1/ 1
plants	land plants	Phyllanthaceae	Phyllanthus subcrenulatus			Č		2/1
plants	land plants	Phyllanthaceae	Phyllanthus virgatus			C		۷/ ۱ 1
plants	land plants	Phyllanthaceae	Synostemon albiflorus			Č		1/1
plants	land plants	Pinaceae	Pinus elliottii	slash pine	Υ	C		1/ 1
plants	land plants	Piperaceae	Peperomia leptostachya	σιαστι μιπο	1	C		1/1
plants	land plants	Pittosporaceae	Bursaria incana			C		1/ 1
ριαιτιδ	ianu pianis	rillosporaceae	שנו שמו שנו שנו שנו שנו שנו שנו שנו שנו שנו שנ			C		į

Kingdom	gdom Class Family		ass Family Scientific Name Com		l	Q	Α	Records
plants	land plants	Pittosporaceae	Pittosporum revolutum	yellow pittosporum		С		2
plants	land plants	Pittosporaceae	Pittosporum spinescens			С		1
plants	land plants	Pittosporaceae	Pittosporum tinifolium			С		1/1
plants	land plants	Pittosporaceae	Pittosporum viscidum	black-fruited thornbush		С		1
plants	land plants	Plantaginaceae	Bacopa monnieri			С		1
plants	land plants	Plantaginaceae	Mecardonia procumbens		Υ			1/1
plants	land plants	Poaceae	Ancistrachne uncinulata	hooky grass		С		1
plants	land plants	Poaceae	Aristida gracilipes	, 0		С		1/1
plants	land plants	Poaceae	Aristida queenslandica var. queenslandica			С		1/1
plants	land plants	Poaceae	Bothriochloa bladhii subsp. bladhii			C C		1/1
plants	land plants	Poaceae	Bothriochloa decipiens var. cloncurrensis			С		1/1
plants	land plants	Poaceae	Chloris divaricata var. divaricata	slender chloris		С		1/1
plants	land plants	Poaceae	Chrysopogon filipes			C C		1
plants	land plants	Poaceae	Chrysopogon sylvaticus			C		4/4
plants	land plants	Poaceae	Cynodon dactylon var. dactylon		Υ			1
plants	land plants	Poaceae	Dichanthium sericeum subsp. sericeum			С		1/1
plants	land plants	Poaceae	Digitaria			_		1/1
plants	land plants	Poaceae	Digitaria diminuta			С		1/1
plants	land plants	Poaceae	Digitaria divaricatissima	spreading umbrella grass		Č		1/1
plants	land plants	Poaceae	Digitaria longiflora	op commig anner on a grand		Č		1/1
plants	land plants	Poaceae	Digitaria ramularis			Č		1/1
plants	land plants	Poaceae	Dinebra decipiens var. decipiens			C C		2/2
plants	land plants	Poaceae	Enteropogon unispiceus			Č		1/1
plants	land plants	Poaceae	Eragrostis sororia			Č		1/1
plants	land plants	Poaceae	Eragrostis spartinoides			Č		1/1
plants	land plants	Poaceae	Eragrostis tenuifolia	elastic grass	Υ	•		1/1
plants	land plants	Poaceae	Hemarthria uncinata var. spathacea	olabilo grabo	•	С		1/1
plants	land plants	Poaceae	Heteropogon contortus	black speargrass		Č		1/1
plants	land plants	Poaceae	Imperata cylindrica	blady grass		Č		1
plants	land plants	Poaceae	Ischaemum australe var. villosum	blady grade		Č		1/1
plants	land plants	Poaceae	Melinis minutiflora	molasses grass	Υ	Ū		1/1
plants	land plants	Poaceae	Microlaena stipoides var. stipoides	molacoco graco	•	С		1/1
plants	land plants	Poaceae	Oplismenus aemulus	creeping shade grass		č		4/1
plants	land plants	Poaceae	Panicum effusum	ordoping orlado grado		č		1/1
plants	land plants	Poaceae	Panicum simile			Č		1/1
plants	land plants	Poaceae	Paspalidium distans	shotgrass		č		1/1
plants	land plants	Poaceae	Sarga leiocladum	3110191433		č		1/1
plants	land plants	Poaceae	Schizachyrium fragile	firegrass		Č		1/1
plants	land plants	Poaceae	Sehima nervosum	mograss		Č		1/1
plants	land plants	Poaceae	Setaria incrassata		Υ	O		1/1
plants	land plants	Poaceae	Sorghum nitidum forma aristatum		'	С		2/2
plants	land plants	Poaceae	Sporobolus africanus	Parramatta grass	Υ	O		1/1
plants	land plants	Poaceae	Sporobolus creber	i airailialla grass	'	С		2/2
plants	land plants	Poaceae	Sporobolus elongatus			Č		2/2
plants	land plants	Poaceae	Sporobolus laxus			Č		1/1
plants	land plants	Poaceae	Sporobolus laxus Themeda quadrivalvis	arader arass	Υ	C		2/2
ριαιτιδ	ianu piants	FUALEAE	rnemeua quaunvaivis	grader grass	ı			Z1 Z

Kingdom	,		ass Family Scientific Name Common Name			Q	Α	Records
plants			Tripogon Ioliiformis	five minute grass		С		1/1
plants	land plants	Poaceae	Urochloa foliosa	9		С		1/1
plants	land plants	Poaceae	Urochloa mutica		Υ			1
plants	land plants	Poaceae	Urochloa whiteana			С		1/1
plants	land plants	Polygalaceae	Polygala triflora			С		1/1
plants	land plants	Polygonaceae	Persicaria decipiens	slender knotweed		С		1/1
plants	land plants	Polygonaceae	Persicaria lapathifolia	pale knotweed		С		2/2
plants	land plants	Polygonaceae	Rumex	•				1
plants	land plants	Polygonaceae	Rumex brownii	swamp dock		С		1/1
plants	land plants	Polypodiaceae	Drynaria rigidula	•		SL		1/1
plants	land plants	Polypodiaceae	Microsorum punctatum			SL		2/2
plants	land plants	Polypodiaceae	Pyrrosia confluens			SL		1
plants	land plants	Polypodiaceae	Pyrrosia rupestris	rock felt fern		SL		1/1
plants	land plants	Potamogetonaceae	Potamogeton tepperi			SL		1/1
plants	land plants	Proteaceae	Xylomelum salicinum			C		1/1
plants	land plants	Pteridaceae	Adiantum aethiopicum			ŠL		2
plants	land plants	Pteridaceae	Adiantum atroviride			SL		_ 1/1
plants	land plants	Pteridaceae	Adiantum formosum			C		1
plants	land plants	Pteridaceae	Adiantum hispidulum			ŠL		3
plants	land plants	Pteridaceae	Adiantum hispidulum var. hispidulum			SL		1/1
plants	land plants	Pteridaceae	Adiantum hispidulum var. minus			SL		1/1
plants	land plants	Pteridaceae	Cheilanthes distans	bristly cloak fern		C_		1/1
plants	land plants	Pteridaceae	Cheilanthes nudiuscula	andly cream rem		Č		1/1
plants	land plants	Pteridaceae	Cheilanthes tenuifolia	rock fern		Č		1/1
plants	land plants	Pteridaceae	Doryopteris concolor	1001(1011)		ŠL		1/1
plants	land plants	Pteridaceae	Pellaea falcata			SL		2
plants	land plants	Pteridaceae	Pellaea nana			SL		_ 1/1
plants	land plants	Ptychomitriaceae	Ptychomitrium australe			Č		1/1
plants	land plants	Ptychomniaceae	Garovaglia elegans subsp. dietrichiae			Č		1/1
plants	land plants	Putranjivaceae	Drypetes deplanchei	grey boxwood		Č		3/1
plants	land plants	Restionaceae	Baloskion pallens	g.cy zemecu		C C		1
plants	land plants	Rhamnaceae	Alphitonia excelsa	soap tree		Č		3
plants	land plants	Ripogonaceae	Ripogonum brevifolium	small-leaved supplejack		Č		1
plants	land plants	Rubiaceae	Atractocarpus chartaceus	oman roar ou oupprojuon		C C		4/1
plants	land plants	Rubiaceae	Cyclophyllum coprosmoides			Č		1
plants	land plants	Rubiaceae	Everistia vacciniifolia var. nervosa			Č		2
plants	land plants	Rubiaceae	Gynochthodes canthoides			C C		1
plants	land plants	Rubiaceae	Gynochthodes jasminoides			Č		1
plants	land plants	Rubiaceae	Ixora beckleri	brown coffeewood		Č		2
plants	land plants	Rubiaceae	Mitracarpus hirtus	brown concowood	Υ	O		1/1
plants	land plants	Rubiaceae	Pavetta australiensis		•	С		3
						O		1/1
				hairy psychotria		С		1, 1
•				Han'y poyonotha				1/1
						Ċ		2
						Ċ		1
plants plants plants plants plants	land plants land plants land plants land plants land plants	Rubiaceae Rubiaceae Rubiaceae Rubiaceae Rubiaceae	Psychotria Psychotria loniceroides Psychotria sp. (Shute Harbour L.J.Webb+ 7916) Psydrax odorata Psydrax odorata forma buxifolia	hairy psychotria		CCCC		

Kingdom	gdom Class Family		Scientific Name	Common Name	I	Q	Α	Records
plants	land plants	Rutaceae	Acronychia laevis	glossy acronychia		С		2/1
plants	land plants	Rutaceae	Bosistoa transversa	three-leaved bosistoa		С	V	1
plants	land plants	Rutaceae	Citrus x limon		Υ			1
plants	land plants	Rutaceae	Flindersia australis	crow's ash		С		2
plants	land plants	Rutaceae	Flindersia schottiana	bumpy ash		С		1
plants	land plants	Rutaceae	Geijera salicifolia	brush wilga		С		2
plants	land plants	Rutaceae	Micromelum minutum	clusterberry		C		1
plants	land plants	Rutaceae	Murraya paniculata 'Exotica'	•	Υ			1
plants	land plants	Rutaceae	Sarcomelicope simplicifolia subsp. simplicifolia	yellow aspen		С		2/1
plants	land plants	Salicaceae	Casearia multinervosa	casearia		C		1
plants	land plants	Salicaceae	Xylosma terrae-reginae	xylosma		С		2/2
plants	land plants	Salviniaceae	Azolla pinnata	ferny azolla		С		1
plants	land plants	Santalaceae	Exocarpos latifolius	,		Ċ		2
plants	land plants	Sapindaceae	Alectryon subdentatus			Ċ		1
plants	land plants	Sapindaceae	Alectryon tomentosus			00000		3
plants	land plants	Sapindaceae	Arytera divaricata	coogera		Č		3
plants	land plants	Sapindaceae	Arytera microphylla	223		Č		3/1
plants	land plants	Sapindaceae	Atalaya salicifolia			Č		3
plants	land plants	Sapindaceae	Cardiospermum grandiflorum	heart seed vine	Υ			2
plants	land plants	Sapindaceae	Cardiospermum halicacabum var. halicacabum	a oodao	Y Y			_ 1/1
plants	land plants	Sapindaceae	Cupaniopsis anacardioides	tuckeroo	•	С		2
plants	land plants	Sapindaceae	Cupaniopsis parvifolia	small-leaved tuckeroo		C		1
plants	land plants	Sapindaceae	Cupaniopsis shirleyana	wedge-leaf tuckeroo		V	V	1
plants	land plants	Sapindaceae	Cupaniopsis sp. (Watalgan A.R.Bean 8611)	mougo roan taonoro		Ċ	•	4/4
plants	land plants	Sapindaceae	Dodonaea lanceolata var. subsessilifolia			Č		1/1
plants	land plants	Sapindaceae	Dodonaea triquetra	large-leaved hop bush		Č		1
plants	land plants	Sapindaceae	Elattostachys bidwillii	large leaved hep buch		Č		2/2
plants	land plants	Sapindaceae	Elattostachys xylocarpa	white tamarind		C		1
plants	land plants	Sapindaceae	Guioa semiglauca	guioa		Č		1
plants	land plants	Sapindaceae	Harpullia hillii	guiou		Č		1
plants	land plants	Sapindaceae	Harpullia pendula			Č		2/1
plants	land plants	Sapindaceae	Jagera pseudorhus			Č		3
plants	land plants	Sapindaceae	Mischocarpus anodontus	veiny pearfruit		000000		1
plants	land plants	Sapindaceae	Mischocarpus pyriformis	romy poaman		Č		1
plants	land plants	Sapindaceae	Sarcopteryx stipata	steelwood		Č		1
plants	land plants	Sapotaceae	Planchonella cotinifolia	0.00111000		Č		1
plants	land plants	Sapotaceae	Planchonella cotinifolia var. pubescens			C C		1
plants	land plants	Sapotaceae	Planchonella pohlmaniana			Č		2/1
plants	land plants	Sematophyllaceae	Sematophyllum subpinnatum			Č		<u> </u>
plants	land plants	Smilacaceae	Smilax australis	barbed-wire vine		Č		3
plants	land plants	Solanaceae	Capsicum frutescens		Υ			1/1
plants	land plants	Solanaceae	Cestrum parqui	green cestrum	Ý			1
plants	land plants	Solanaceae	Physalis angulata	g. 55 555 5	Ý			1
plants	land plants	Solanaceae	Solanum ellipticum	potato bush	•	С		1/1
plants	land plants	Solanaceae	Solanum erianthum	potato tree	Υ	Ŭ		1/1
plants	land plants	Solanaceae	Solanum seaforthianum	Brazilian nightshade	Ϋ́			2

Kingdom	gdom Class Family		Scientific Name	Common Name	I	Q	Α	Records
plants	land plants	Solanaceae	Solanum stelligerum	devil's needles		С		3/1
plants	land plants	Solanaceae	Solanum torvum	devil's fig	Υ	_		1
plants	land plants	Sparrmanniaceae	Triumfetta rhomboidea	chinese burr	Υ			1/1
plants	land plants	Sterculiaceae	Argyrodendron sp. (Kin Kin W.D.Francis AQ81198)	rusty tulip oak		С		1
plants	land plants	Sterculiaceae	Argyrodendron trifoliolatum	booyong		Č		2
plants	land plants	Sterculiaceae	Brachychiton bidwillii	little kurrajong		SL		1/1
plants	land plants	Sterculiaceae	Sterculia quadrifida	peanut tree		C		1
plants	land plants	Thelypteridaceae	Christella dentata	creek fern		SL		2
plants	land plants	Typhaceae	Typha			_		1
plants	land plants	Urticaceae	Dendrocnide photiniphylla	shiny-leaved stinging tree		С		1
plants	land plants	Urticaceae	Pipturus argenteus	white nettle		Č		1/1
plants	land plants	Verbenaceae	Lantana camara	lantana	Υ			5
plants	land plants	Verbenaceae	Verbena					1
plants	land plants	Verbenaceae	Verbena rigida		Υ			1
plants	land plants	Vitaceae	Apocissus antarctica			С		1
plants	land plants	Vitaceae	Apocissus oblonga			Č		1
plants	land plants	Vitaceae	Causonis clematidea			Č		2
plants	land plants	Vitaceae	Clematicissus opaca			Č		1
plants	land plants	Vitaceae	Tetrastigma nitens	shining grape		Č		1
plants	land plants	Zamiaceae	Macrozamia macleayi	3 3 12 -		ŠL		4/4

## CODES


- I Y indicates that the taxon is introduced to Queensland and has naturalised.
- Q Indicates the Queensland conservation status of each taxon under the *Nature Conservation Act 1992*.

  The codes are Extinct (EX), Extinct in the Wild (PE), Critically Endangered (CR), Endangered (E), Vulnerable (V), Near Threatened (NT), Special Least Concern (SL) and Least Concern (C).
- A Indicates the Australian conservation status of each taxon under the *Environment Protection and Biodiversity Conservation Act 1999.*The values of EPBC are Extinct (EX), Extinct in the Wild (XW), Critically Endangered (CE), Endangered (E), Vulnerable (V) and Conservation Dependent (CD).

Records - The first number indicates the total number of records of the taxon (wildlife records and species listings for selected areas).

This number is output as 99999 if it equals or exceeds this value. A second number located after a / indicates the number of specimen records for the taxon.

This number is output as 999 if it equals or exceeds this value.



Scientific Name	Common Name	EPBC Act	NC Act	Habitat	Likelihood of Occurrence
Threatened Ecolog	ical Communities	;			
Poplar Box Grassy Woodland on Alluvial Plains		Endangered	-	The Poplar Box Grassy Woodland on Alluvial Plains ecological community is typically a grassy woodland with a canopy dominated by <i>Eucalyptus populnea</i> and understorey mostly of grasses and other herbs. The ecological community mostly occurs in gently undulating to flat landscapes and occasionally on gentle slopes on a wide range of soil types of alluvial and depositional origin. Corresponding REs in the Southeast Queensland bioregion include: 12.3.10. Key diagnostic criteria and condition thresholds must be assessed during field surveys to conclusively determine if analogous REs meet TEC status.	No All areas of the Study Area were validated as part of field surveys. Eucalyptus populnea was not recorded in the Study Area and thus, no analogous vegetation communities are present.
Subtropical eucalyp forest and woodlar South Wales North South East Queens	nd of the New Coast and	Endangered		The structure of the ecological community, in its undisturbed state, varies from tall open forest to woodland, although partial clearing may have reduced the canopy to scattered trees in some areas. The tree canopy is dominated by eucalypts and/or other myrtaceous trees (specifically from the <i>Angophora</i> , <i>Corymbia</i> , <i>Lophostemon</i> and <i>Syncarpia</i> genera), often as a mixture of species. The ecological community is found on alluvial landforms, including floodplains, the riparian zones of parent rivers and other order tributaries, alluvial flats, floodplain/alluvial terraces and periodically flooded depressions. It generally occurs below 50 m ASL, although it can occur up to 250 m ASL. Corresponding REs in the Southeast Queensland bioregion include: 12.3.3/12.3.3a/12.3.3d, 12.3.19, 12.3.10 and 12.3.18. Key diagnostic criteria and condition thresholds must be assessed during field surveys to conclusively determine if analogous REs meet TEC status.	No All areas of the Study Area were validated as part of field surveys. One analogous RE (RE 12.3.3) was recorded, associated with a drainage line that runs along the southern boundary. Targeted assessments of patches of RE 12.3.3 patches were completed, and it was concluded that no patches met the key diagnostic characteristics and minimum condition thresholds of the TEC.
Coastal Swamp Sclerophyll Forest of New South Wales and South East Queensland		Endangered	-	This TEC often has a layered canopy, dominated by melaleucas and/or <i>Eucalyptus robusta</i> . The ecological community typically occurs in low-lying coastal alluvial areas with minimal relief, such as swamps, floodplain pockets, depressions, alluvial flats, back-barrier flats,	No All areas of the Study Area were validated as part of field surveys. No areas of vegetation consistent with

Scientific Name	Common Name	EPBC Act	NC Act	Habitat	Likelihood of Occurrence
				fans, terraces, and behind fore-dunes. Corresponding REs in the Southeast Queensland bioregion include: 12.2.7, 12.3.4/12.3.4a, 12.3.5, 12.3.6 and 12.3.20. Key diagnostic criteria and condition thresholds must be assessed during field surveys to conclusively determine if analogous REs meet TEC status.	the description of the community were identified during the field assessment.
Lowland Rainforest Australia	of Subtropical	Critically Endangered	-	The ecological community is generally a moderately tall (≥20 m) to tall (≥30 m) closed forest (canopy cover ≥70%). Tree species with compound leaves are common and leaves are relatively large (notophyll to mesophyll). Typically, there is a relatively low abundance of species from the genera <i>Eucalyptus, Melaleuca</i> and <i>Casuarina</i> . The ecological community occurs on basalt and alluvial soils, including sand and old/elevated alluvial soils as well as floodplain alluvia. It also occurs occasionally on historically enriched rhyolitic soils and basal enriched metasediments. Lowland Rainforest mostly occurs in areas. Corresponding REs in the Southeast Queensland bioregion include:  12.3.1, 12.5.13, 12.8.3, 12.8.4, 12.8.13, 12.11.1, 12.11.10, 12.12.1 and 12.12.16. Key diagnostic criteria and condition thresholds must be assessed during field surveys to conclusively determine if analogous REs meet TEC status.	All areas of the Study Area were validated as part of field surveys. No areas of vegetation consistent with the description of the community were identified during the field assessment. Vine forest / rainforest communities were not present within the Study Area.

Scientific Name	Common Name	EPBC Act	NC Act	Habitat	Likelihood of Occurrence
Coastal Swamp Oak (Casuarina glauca) Forest of New South Wales and South East Queensland ecological community		Endangered	-	This TEC is characterised by the dominant presence of Casuarina glauca (swamp oak) within the canopy layer. It is often associated with other vegetation types such as coastal saltmarsh, mangroves, freshwater wetlands, littoral rainforests or swamp sclerophyll. This TEC generally occurs on unconsolidated sediment and where groundwater is saline or brackish. Corresponding REs in the Southeast Queensland bioregion include: 12.1.1 and 12.3.20. Key diagnostic criteria and condition thresholds must be assessed during field surveys to conclusively determine if analogous REs meet TEC status.	No All areas of the Study Area were validated as part of field surveys. Casuarina glauca was not recorded within the Study area.  No areas of vegetation consistent with the description of the community were identified during the field assessment.
Arthraxon hispidus	Hairy-joint grass	Vulnerable	Vulnerable	This species occurs in or on the edges of rainforest and in wet eucalypt forest, often near creeks or swamps, as well as woodland. In the South-East Qld Bioregion, this species has also been recorded growing around freshwater springs on coastal foreshore dunes, in shaded small gullies, on creek banks, and on sandy alluvium in creek beds in open forests, and with bog mosses in mound springs.	Low Identified on the PMST search, with mapped areas of 'may occur' in the search extent. The nearest record of the species is 73 km west of the Study Area, near Cynthia State Forest. Habitat within the Study Area is considered marginal, with rainforest, wet eucalypt forest, swamps and mound springs not present.
Bosistoa transversa	Three-leaved bosistoa	Vulnerable	-	The species grows in lowland subtropical rainforest up to 300 m above sea level. In Queensland, the species has been found in a variety of habitats including complex notophyll vine forest with emergent <i>Lophostemon confertus</i> on reddish loam over basalt; complex notophyll vine forest with <i>Excoecaria dallachyana</i> and <i>Dissiliaria baloghioides</i> on brown loamy soils; and remnant vine forest pockets within highly disturbed and weed infested habitats.	Low  The species has not been recorded within 20 km of the Study Area. The nearest record is 23 km south-east of the Study Area (ALA). Suitable habitat, comprising notophyll vine forest, is not present within the Study Area.

Scientific Name	Common Name	EPBC Act	NC Act	Habitat	Likelihood of Occurrence
Bulbophyllum globuliforme	miniature moss-orchid	Vulnerable	Near Threatened	The species is host-specific, only growing on the hoop pine, where it colonises the upper branches of mature trees. The hoop pine occurs in upland (usually 100-900 m ASL) subtropical rainforest communities. Hoop pines must be over 100 years old. The species SPRAT profile identifies this species from four known locations, including Puzzle Creek near Paluma (north-east Queensland), Krombit Tops near Calliope (Central Queensland), Cainbable Creek in Lamington National Park (south-east Queensland) and Levers Plateau (north-east New South Wales).	No Identified on the PMST search, with mapped areas of 'likely occur' in the search extent. The nearest record of the species is 100 km north of the Study Area, associated with Kroombit Tops National Park. No hoop pine or subtroprical rainforest communities are present in the Study Area.
Cossinia australiana	Cossinia	Endangered	Endangered	The species occurs in relict patches of araucarian vine forests or vine thickets on fertile soils in central and southern Qld.	No Identified on the PMST search, with mapped areas of 'likely occur' in the search extent. Numerous records exist within 40-50 km of the Study Area, including within protected estate. Suitable habitat in the form of vine forest or vine thickets are absent from the Study Area.
Cryptostylis hunteriana	Leafless tongue- orchid	Vulnerable	Special least concern	Across its range, the species occupies a range of habitats, including heathlands, heathy woodland, sedgelands, Xanthorrhoea spp. Plains, dry sclerophyll forests, forested wetlands, freshwater wetlands, grasslands, grassy woodlands, rainforests and wet sclerophyll forests. In Qld, this species is found from the Tin Can Bay area and along the coast to the Glasshouse Mountains, and populations have been recorded from sandy heathlands.	No Identified on the PMST search, with mapped areas of 'may occur' in the search extent. The nearest records exist 100 km south east of the Study Area, and the range of known habitat types are largely absent from the Study Area.

Scientific Name	Common Name	EPBC Act	NC Act	Habitat	Likelihood of Occurrence
Cupaniopsis shirleyana	Wedge-leaf tuckeroo	Vulnerable	Vulnerable	The species occurs in a variety of dry rainforest vegetation types, including vine thicket communities on hillsides, stream beds and along riverbanks at altitudes up to 550 m asl. This species is also likely to occur on the margins of native vegetation in scrubby urbanised areas. It is predominately found on dark brown sandy loams and sandy clay loams (pH 5 - 7.5) and rocky scree slopes.	The species has been previously recorded within approximately 9.4 km north of the Study Area in 1989 (ALA), however, the record has a spatial uncertainty of 10 km. There are no other records within 20 km of the Study Area. Suitable habitat, comprising vine thicket communities, is not present within the Study Area. Due to the age and the spatial uncertainty of the existing record, and absence of suitable habitat, it is considered a low likelihood of occurring.
Cycas megacarpa	-	Endangered	Endangered	The species is found in woodland, open woodland, and open forests, often in conjunction with a grassy understory. This species is found in habitat dominated by <i>Eucalyptus crebra</i> and <i>Corymbia citriodora</i> as well as <i>C. erythrophloia</i> , <i>E. melanophloia</i> and <i>Lophostemon confertus</i> . There are also reports that it can be found in or on the edge of rainforest habitat. According to the Queensland Herbarium (2007), the species occurs in the following REs within the South East Queensland bioregion: 12.1.3, 12.5.5, 12.11.2, 12.11.6, 12.11.7, 12.12.3, 12.12.4, 12.12.5, 12.12.7, 12.12.9, 12.12.11, 12.12.12, 12.12.16, 12.12.23, 12.12.27.	Records for the species are protected due to the threat of illegal collection by specialist collectors. There is an ALA records within 2 km west of the Study Area, however, this record has a spatial uncertainty of 2 km (ALA). The Study Area is within the known distribution of the species.  Suitable habitat is present within Study Area, specifically RE 12.11.6, which is identified as by the Queensland Herbarium as suitable habitat.  The field surveys targeted patches of suitable habitat, with no records of Cycas megacarpa detected.
Dichanthium setosum	Bluegrass	Vulnerable	-	The species occurs on heavy soils (predominantly cracking clays or alluvium, often in gilgai) in woodland or open woodland usually dominated by <i>Acacia</i> and/or <i>Eucalyptus</i> spp. Associated climate is tropical to subtropical and seasonal, with the habitat drying out for part of the year.	Low  Identified on the PMST search, with mapped areas of 'likely occur' in the search extent. The nearest records exist over 100 km from the Study Area. Habitat within the Study Area is marginal, being highly degraded as a result of exotic pasture species. Cracking clays and gilgai are absent from the Study Area.
Eucalyptus hallii	Goodwood gum	Vulnerable	Vulnerable	The species is found in open eucalypt forest or woodland in coastal areas on low, flat to undulating terrain with gentle slopes to broad rises. It occurs up to 60 m ASL. It grows on acidic, grey silty or white sandy soils. It is endemic to coastal lowlands between Bundaberg and Maryborough.	Low The species has been recorded approximately 23 km south-east of the Study Area from 1994. The record has a spatial uncertainty of 2 km. The Study Area occurs outside the known species distribution. Woodland communities within the Study

Scientific Name	Common Name	EPBC Act	NC Act	Habitat	Likelihood of Occurrence
					Area are not considered suitable habitat as they are not coastal and typically occur between 135–180 m ASL.
Eucalyptus raveretiana	Black ironbox	Vulnerable	-	Eucalyptus raveretiana grows along watercourses and occasionally on river flats. It occurs in open forest or woodland communities. The species prefers sites with moderately fertile soil and adequate sub-soil moisture. The alluvial soils in which it grows are sands, loams, light clays or cracking clays.	Low Identified on the PMST search, with mapped areas of 'may occur' overlapping the Study Area. The nearest records exist far beyond the Study Area (greater than 250 km). Suitable alluvial habitat is marginal, heavily degraded with habitat clearance and impacts from Lantana camara. The conspicuous species was not detected during field surveys.
Fontainea venosa	-	Vulnerable	Vulnerable	Fontainea venosa occurs in notophyll vine forest and vine thicket with a mean annual rainfall of 1000-1100 mm on soils derived from and containing abundant andesitic rocks, often on rocky outcrops or along creeks.  Associated species include Backhousia citriodora, Actephila lindleyi, Bosistoa medicinalis, Diospyros fasciculosa, Barkly syringifolia, Araucaria cunninghamii, Owenia venosa, Aphananthe philippinensis, Argyrodendron trifoliolatum, Croton acronychioides, Pentaceras austral and Planchonella myrsinoides.	No Identified on the PMST search, with mapped areas of 'may occur' in the search extent. Numerous records exist within 80 km of the Study Area, near Biloela, Qld. Suitable habitat in the form of vine forest or vine thickets are absent from the Study Area.
Leuzea australis	Austral cornflower	Vulnerable	Vulnerable	The species is often found in woodland and grassland and in association with Eucalyptus crebra, E. orgadophila, E. populnea, E. tereticornis, E. melanophloia, Angophora subvelutina, A. floribunda, Cirsium vulgare, Dichanthium sericeum and Themeda triandra. Populations are often confined to roadsides and cultivation headlands. It usually grows on heavy black or red-brown clay, or clay loams derived from basalt.	No The species was identified on the PMST search as 'may occur', with nearest records beyond 50 km west of the Study area. Suitable grasslands or grassy woodlands on heavy clay soils are not present within the Project Boundary.
Lobelia membranacea	-	-	Near Threatened	This species grows on the edges of lakes, pools and slow-moving streams.	Low Habitat in the Study Area is considered marginal. A 2000 record occurs in the Littabella South Forest Reserve, 12 km northeast of the Study Area. Records also occur in the Monduran State Forest, dated 2003 and located 10 km northeast.

Scientific Name	Common Name	EPBC Act	NC Act	Habitat	Likelihood of Occurrence
Macadamia integrifolia	Macadamia nut	Vulnerable	Vulnerable	This species is distributed along the foothills and coastal ranges of southeast Qld from the NSW border to Mt Bauple near Maryborough. It is more widespread and frequent in the northern half of its range. The largest number of recorded populations and individuals are located in an area centred on the Amamoor Valley, southwest of Gympie, this area may contain up to 90% of the total extant number of individuals, potentially more than 10,000. The species is generally found within lowland warm complex notophyll vine forest and Araucarian notophyll vine forest on metamorphosed sediments and interbedded volcanics, or alluvia in higher rainfall areas. This species occupies all topographic positions including ridges, scree slopes, foot slopes, gullies, benches and riverine terraces. Habitat critical for this species is a range of vegetation communities comprising complex and simple notophyll vine forests, simple microphyll-notophyll vine forests with emergent Araucaria spp., and Argyrodendron sp., and sclerophyll forests where rainforest is subdominant, and its presence is mediated by fire. The REs in which it is known to occur are REs 12.3.1, 12.8.3, 12.11.10 and 12.12.16.	No The PMST identifies areas of 'may occur' and 'likely occur' within the search extent, however not overlapping the Study Area. Suitable habitat critical for this species, such as complex and simple notophyll vine forests, simple microphyll-notophyll vine forests with emergent Araucaria spp., and Argyrodendron sp., and sclerophyll forests where rainforest is subdominant, and its presence is mediated by fire are absent from the Study Area. The species was not detected during survey and the majority of the Study Area has been historically cleared and subject to active grazing disturbance.
Melaleuca cheelii	-	-	Near Threatened	This melaleuca occurs in wallum country near Bundaberg including in Burrum Coast National Park and the Meadowvale Nature Park in Bundaberg.	No suitable habitat occurs within the Study Area. The closest record occurs 18 km southeast of the Study Area south of Gin, dated 1994. All other records occur near State Forests and National Parks, over 30 km southeast of the Study Area.

Scientific Name	Common Name	EPBC Act	NC Act	Habitat	Likelihood of Occurrence
Polianthion minutiflorum		Vulnerable	Vulnerable	This species has a scattered distribution across five locations in eastern Qld. Ranging approximately 800 km, records exist from Redcliffe Vale (west of Mackay) south to the Kingaroy area. These areas typically have skeletal soil or deeper soils near weathered laterite. Specific documented locations include Redcliffe Vale, near Blackwater, the Callide Range, East Boogalgopal, and the Kingaroy area. While the extent of its occurrence is unknown, herbarium records suggest varying population densities across its range, from rare to common. This species falls within the Burdekin, Fitzroy, and Burnett Mary (Qld) Natural Resource Management Regions. This species is usually found in forest and woodland on sandstone slopes and gullies with skeletal soil, or sometimes deeper sands adjacent to deeply weathered laterite. Associated species and vegetation include open woodland of Acacia shirleyi, Lysicarpus angustifolius, Corymbia aureola; woodland of Eucalyptus corynodes, Corymbia trachyphloia, E. cloeziana on sandy soil over sandstone.; sandstone plateau with Eucalyptus dura, E. fibrosa, Angophora leiocarpa, E. major.	Identified on the PMST search, with mapped areas of 'may occur' in the search extent. The nearest records exist beyond 80 km west of the Study Area, associated with Coominglah State Forest. Habitat in the Study Area appears marginal, with Sandstone slopes present however skeletal soils and laterite absent, along with the slopes being largely cleared, degraded or not supporting relevant associated species.
Samadera bidwillii	Quassia	Vulnerable	Vulnerable	Quassia is endemic to Qld and is known to occur in several localities between Scawfell Island, near Mackay, and Goomboorian, north of Gympie. The species commonly occurs in lowland rainforest or on rainforest margins, but it can also be found in other forest types, such as open forest and woodland. It is commonly found in areas adjacent to both temporary and permanent watercourses in locations up to 510 m altitude. The species occurs on lithosols, skeletal soils, loam soils, sands, silts, and sands with clay subsoils. Commonly associated tree species include <i>Corymbia citriodora</i> , <i>Eucalyptus propinqua</i> , <i>E. acmenoides</i> , <i>E. tereticornis</i> , <i>C. intermedia</i> , <i>E. siderophloia</i> , <i>E. moluccana</i> , <i>E. cloeziana</i> and <i>E. fibrosa</i> .	Moderate Identified on the PMST as intersecting habitat mapping of 'likely to occur'. Nearest records are within 45 km south east, associated with Cordalba State Forest. Whilst rainforest is not present, suitable forest and woodlands associated with the single large vegetation patch of 12.11.6 could support the species. All other patches are considered too small, highly degraded and flora surveys did not detect the species.

Scientific Name	Common Name	EPBC Act	NC Act	Habitat	Likelihood of Occurrence
Sophora fraseri	-	Vulnerable	Vulnerable	The species normally grows in wet sclerophyll forest and a range of rainforest types. It has been reported growing in hilly terrain on hillslopes at altitudes at altitudes from 60 to 660 m ASL, mostly shallow stony to shaly soils, of loam to clay texture derived from sandstone or basalt rocks. Associated species include: Corymbia citriodora, Eucalyptus carnea, E. microcorys, E. acmenoides, E. propinqua and Lophostemon confertus. The shrub appears to prefer growing along rainforest margins, in eucalypt forests in the vicinity of rainforests or in large canopy gaps in closed forest communities.	Low Identified on the PMST search, with mapped areas of 'may occur' in the search extent. The nearest records exist within 85 km of the Study Area, near Kroombit Top National Park, Qld. Suitable habitat in the form of wet sclerophylly forest, rainforest or closed forest are absent from the Study Area. Large remnant patches of 12.11.6 may be considered as marginal habitat. The species was not detected during the field survey.
Birds					
Arenaria interpres	Ruddy turnstone	Vulnerable	Special Least Concern	This bird can be found along rocky shores, sandy beaches, and mudflats, often near estuaries, inlets, and coastal lagoons.	No The species is primarily distributed along coastlines, with scattered records inland typically near larger waterways. The Study Area is over 50 km west of the coastline. The farm dams and highly disturbed ponds along drainage lines are not considered suitable for the species.
Calidris acuminata	Sharp-tailed sandpiper	Vulnerable	Special Least Concern	The species prefers muddy edges of shallow fresh or brackish wetlands, with inundated or emergent sedges, grass, saltmarsh, or other low vegetation. This includes lagoons, swamps, lakes and pools near the coast, and dams, waterholes, soaks, bore drains and bore swamps, saltpans, and hypersaline salt lakes inland. They also occur in salt works and sewage farms.	Low This species was identified in the WildNet search, with historical records (ALA) 18 km north west and south east of the Study Area. Of these records, the most recent is 2013, situated east of Gin Gin, Qld. Habitat is limited in the Study Area and immediate surrounds, confined to farm dams and highly disturbed ponds along drainage lines. These areas are frequented regularly by cattle. Habitat is therefore regarded as marginal habitat.
Calidris ferruginea	Curlew sandpiper	Critically Endangered	Critically Endangered	The species mainly occurs on intertidal mudflats in sheltered coastal areas such as estuaries, bays, inlets and lagoons, and around non-tidal swamps, lakes and lagoons near the coast, and ponds in saltworks and sewage farms. They are also recorded less often inland, including around ephemeral and permanent lakes, dams,	Low  The distribution of the species is considered more coastal, with the Study Area situated west, although overlapping with PMST areas of 'habitat may occur'.  The species is infrequently recorded inland. Potential habitat is limited in the Study Area and immediate

Scientific Name	Common Name	EPBC Act	NC Act	Habitat	Likelihood of Occurrence
				waterholes and bore drains, usually with bare edges of mud or sand, occurring in both fresh and brackish waters.	surrounds, confined to farm dams and highly disturbed ponds along drainage lines. These areas are frequented regularly by cattle. Habitat is therefore regarded as marginal habitat.
Calyptorhynchus Iathami lathami	Glossy black- cockatoo	Vulnerable	Vulnerable	The species prefers habitat dominated by Allocasuarina, or open sclerophyll forests and woodlands with a stratum of Allocasuarina beneath a canopy of myrtaceous species. They are known to feed in Casuarina cristata and Allocasuarina luehmannii forests. This species feeds almost exclusively on Casuarina and Allocasuarina seeds. Requires tree hollows, usually mature Eucalyptus for breeding.	No The species was identified in the WildNet search and did not return on the PMST. The species distribution as provided by SPRAT does not overlap with the Study Area.
Charadrius Ieschenaultii	Greater sand plover	Vulnerable	Vulnerable	The species is almost entirely coastal, inhabiting littoral and coastal wetlands. Occurs in a variety of sheltered coastal habitat including beaches, mudflats and sand banks. Roosts on sand spits and banks usually above the high tide mark.	No Identified on the WildNet and not returned on the PMST. The species is entirely coastal, of which the Study Area is over 50 km west. No supporting habitat is present.
Charadrius mongolus	Lesser sand plover	Endangered	Endangered	This species can be found in several habitats such as beaches, mudflats, saltmarshes, and lagoons, which provide the necessary resources of food, shelter, and nesting sites. The species is known to occur in Queensland, specifically in the far north at Roebuck Bay, along the coastline of Cape York Peninsula, and in the Gulf of Carpentaria. These regions are significant stopover locations during the bird's migration and serve as essential wintering places for the species.	Low Returned on the PMST within the search area. The species is primarily distributed along coastlines, with scattered records inland typically near larger waterways. The Study Area is over 50 km west of the coastline. The farm dams and highly disturbed ponds along drainage lines are not considered suitable for the species.

Scientific Name	Common Name	EPBC Act	NC Act	Habitat	Likelihood of Occurrence
Cyclopsitta diophthalma coxeni	Coxen's fig- parrot	Critically Endangered	Critically Endangered	The species occurs in rainforest habitats including subtropical, dry, littoral and vine forest types. Within these habitats, the species is likely to favour alluvial areas that support figs and other trees with fleshy fruits. The species has also been recorded in sub-littoral mixed scrub; corridors of riparian vegetation in woodland, open woodland, or other types of cleared habitat; and isolated stands of fig or other trees on urban, agricultural, or cleared land.	Low  The Study Area occurs within the mapped distribution, identified from the PMST. Nearest records are approximately 45 km north associated with Bulburin National Park. Within the Study Area there is limited suitable habitat present, with no rainforest or vine forest vegetation. Fig trees were noted within riparian woodland types, although rare.
Erythrotriorchis radiatus	Red goshawk	Endangered	Endangered	The species occurs in coastal and sub-coastal tall open forests and woodlands, preferring areas with a mosaic of vegetation types, permanent water, and abundant small birds. Associated with gorge and escarpment country in partially cleared country in eastern Queensland. In eastern Australia, populations seem to move from inland nest sites to coastal plains in winter, thus occupying home ranges of 50–220 km².	This species was identified from the PMST search results and the Study Area occurs within an area mapped as 'species or species habitat likely to occur' within the PMST. A species historical record is noted within the Study Area and immediately east (approximately 4 km) both from 1992. Spatial accuracy is generalised to 1,800 m. The Study Area does not occur within the species breeding range and the species is thought to have become locally extinct since 2010 in Southeast Qld. Given this species has been documented as being locally extinct, it has a Low likelihood of occurrence based on the presence of suitable habitat.

Scientific Name	Common Name	EPBC Act	NC Act	Habitat	Likelihood of Occurrence
Falco hypoleucos	Grey falcon	Vulnerable	Vulnerable	The species occurs in arid and semi-arid Australia, including the Murray-Darling Basin, Eyre Basin, central Australia and Western Australia. The species is mainly found where annual rainfall is less than 500 mm, except when wet years are followed by drought when the species might become marginally more widespread, although it is essentially confined to the arid and semi-arid zones at all times.  The species frequents timbered lowland plains, particularly Acacia shrublands that are crossed by treelined water courses. It has been observed hunting in treeless areas and frequents tussock grassland and open woodland, especially in winter.	The Project Area occurs within the species 'likely to occur' distribution extent as per SPRAT. The Project Area does not support Acacia shrubland however does comprise open woodland, although fragmented and comprising both regrowth and remnant patches. The Project Area location and surrounding region is not considered arid or semi-arid. Additionally, the species is mainly found where annual rainfall is less than 500 mm and the Project Area has a mean annual rainfall of approximately 1,000 mm (Gin Gin Post Office BoM Station #039040). As such, the potential habitat present is unlikely to be suitable. The nearest record is over 100 km south of the Study Area.
Gallinago hardwickii	Latham's snipe	Vulnerable	Special Least Concern	In Australia, the species occurs in permanent and ephemeral wetlands up to 2,000 m asl. They usually inhabit open, freshwater wetlands with low, dense vegetation such as swamps, flooded grasslands or heathlands, around bogs and other water bodies.	Moderate Returned from both the PMST and WildNet desktop search. Study area is within area of 'likely to occur' based on PMST. A recent record (2023) is located approximately 8 km west of the Study Area, centred on a lacustrine wetland / large farm dam associated with Bucandy Creek. The farm dams and highly disturbed ponds along drainage lines may occasionally support the species. Aquatic vegetation associated with the farm dam within the Study Area may provide some marginal shelter opportunities.

Scientific Name	Common Name	EPBC Act	NC Act	Habitat	Likelihood of Occurrence
Geophaps scripta scripta	Squatter pigeon (southern)	Vulnerable	Vulnerable	The known distribution of the squatter pigeon (southern) extends south from the Burdekin-Lynd divide in the southern region of Cape York Peninsula to the Border Rivers region of northern NSW, and from the east coast to Hughenden, Longreach and Charleville, Qld. Overall, the subspecies' known distribution is estimated to occur within the latitudes, 17° to 30° S, and the longitudes, 141° to 153° 30' E.  The species occurs in open, dry woodland with a grassy understorey in proximity to permanent water. Prefers areas of sandy soil with sparser cover of low grasses; and less common on heavier soils with dense grass cover. In Qld, squatter pigeon (southern) foraging and breeding habitat is known to occur on well-draining, sandy or loamy soils on low, gently sloping, flat to undulating plains and foothills (i.e. Qld Regional Ecosystem land zone 5), and lateritic (duplex) soils on low 'jump-ups' and escarpments (i.e. Land zone 7), as well as alluvial (i.e. Land zone 3).	Returned on the PMST and WildNet searches. Study Area is situated within an area of 'May occur'. Historical records exist beyond the search area, with the nearest records (35 km) centred on Bulburin National Park to the north west. Permanent water is present in the Study Area, although disturbed by cattle egress. Woodlands exist within the Study Area however in alluvial areas, grass cover is very high and dominated by exotic species ( <i>Hyparrhenia rufa</i> and <i>Megathyrsus maximus</i> ). Other woodland types are on situated on unsuitable land zones. The species is easily detected when present, however not recorded during field surveys.  Based on marginal habitat within alluvial woodlands as well as a paucity of nearby records, a low likelihood rating is justified.
Hirundapus caudacutus	White- throated needletail	Vulnerable	Vulnerable	The species is found across a range of habitats, more often over wooded areas, where it is almost exclusively aerial, though it roosts in tree hollows and the foliage canopy. It forages for insects aerially, flying anywhere between "cloud level" and "ground level", often forming mixed feeding flocks with other species. The species roosts in tall trees at night, mainly in forests.	High The Study Area is situated within the migratory flight path along eastern Australia. There are numerous records in the surrounding region, the closest situated approximately 8 km northwest of the Study Area. The species is wide-ranging and has potential to overfly and forage within the Study Area. Habitat is unlikely to represent roosting habitat, given suitability of higher elevation woodlands elsewhere in the region.
Neochmia ruficauda ruficauda	Star finch (eastern)	Endangered	Endangered	The distribution of the star finch (eastern) is very poorly known. The subspecies occurs only in central Qld. Recent records have been obtained only from scattered sites in central Qld (i.e. between 21°S and 25°S, and 141°E and 150°E) and consequently, the star finch (eastern) now appears to be extinct in both south-eastern Qld and northern NSW.	Low The Study Area occurs within the species 'likely to occur' distribution extent as per SPRAT, although near the mapped southern boundary. The Study Area supports limited habitat associated with eucalypt woodlands near permanent water sources. This habitat typically supports marginal foraging habitat, dominated by pasture grasses. No ALA records occur in the

Scientific Name	Common Name	EPBC Act	NC Act	Habitat	Likelihood of Occurrence
				It occurs mainly in grasslands and grassy woodlands that are located close to bodies of fresh water.	desktop search extent or wider local area. The nearest ALA record of the species (not subspecies) occurs greater than 150 km to the southeast. The subspecies is presumed extinct (Pizzey & Knight, 2024). No contemporary records of star finch (eastern) are available.
Ninox strenua	Powerful owl	-	Vulnerable	The powerful owl is found in coastal areas, rarely more than 200 km inland.  Habitat includes open forests and woodlands, sheltered gullies in wet forests with dense understoreys, and open areas near forests such as farmland, parks, and suburban areas.	Moderate Within the Study Area, only larger, remnant patches of 12.11.6 exhibited habitat features suitable for the species. Whilst riparian woodlands (12.3.3) supported large hollows, they are highly fragmented and small in total area (1-2 ha). The closest record occurs along Gin Gin Main Channel, 8 km east of the Study Area (undated). Other records occur at Gin Gin, one undated and one from 1977.
Numenius madagascariensis	Eastern curlew	Critically Endangered	Critically Endangered	The species occurs in sheltered coasts, especially estuaries, bays, harbours, inlets and coastal lagoons, with large intertidal mudflats or sandflats, often with beds of seagrass. The species occurs on ocean beaches (often near estuaries), and coral reefs, rock platforms, or rocky islets. They are often recorded among saltmarsh and on mudflats fringed by mangroves, sometimes within the mangroves. They are also found in coastal saltworks and sewage farms.	The distribution of the species is considered more coastal, with the Study Area situated 50 km west. The Study Area does not overlap with PMST mapped areas of habitat, although is immediately adjacent to Lake Monduran, for which the species has been historically recorded. Contemporary records are associated with the Bundaberg coastal zones and coastal reaches of the Burnett River. Potential habitat is limited in the Study Area and immediate surrounds, confined to farm dams and highly disturbed ponds along drainage lines. These areas are frequented regularly by cattle. Habitat is conservatively regarded as marginal habitat and a Low likelihood due to proximity to Lake Monduran.
Podargus ocellatus plumiferus	Plumed frogmouth	-	Vulnerable	The Conondale ranges in Queensland's Sunshine Coast is considered a stronghold for the plumed frogmouth; notable populations are within the Conondale National Park.  The plumed frogmouth lives in subtropical rainforests and vineforests at altitudes of 50–800 meters. It's most	Low  No suitable habitat is found within the Study Area. The closest record occurs 13 km southeast towards Gin Gin and is dated from 1960.

Scientific Name	Common Name	EPBC Act	NC Act	Habitat	Likelihood of Occurrence
				active at dawn and dusk, and hunts for insects and frogs in the mid-canopy.	
Rostratula australis	Australian painted snipe	Endangered	Endangered	The species occurs in shallow freshwater wetlands or saltmarshes, including inundated grasslands, dams and bore drains, generally with good cover of grasses or low scrub.	No Only returned on the PMST search results, with no records within 20 km. Contemporary records for the species exist within Bundaberg, Qld approximately 50 km east of the Study Area. These records are centred around the Burnett River system. Within the Study Area, the farm dams and highly
					disturbed ponds along drainage lines are unlikely to represent suitable habitat due to their size, cattle disturbance and lack of vegetated cover.
Stagonopleura guttata	Diamond firetail	Vulnerable	Vulnerable	Diamond firetail occur in lightly timbered habitats such as eucalypt, acacia or casuarina woodlands, open forests, including farmland, heath and grassland that have scattered trees. The species preference is high grass cover, few large logs, low tree density, and little litter cover. The species occur on the Australian south-east coast and extends 300 km inland. The range extends from south-east Qld to Eyre Peninsula, South Australia. In Qld their range occur only in the very south of the state however, this range once extended to Cardwell in north Qld.	Returned on the PMST search, with the Study Area overlapping areas mapped as 'May occur'. No species records occur within the search extent, although recent records (2019) exist approximately 35 km north west, centred around Kalpowar, Qld locality. The Queensland distribution of the species is largely further south, from Toowoomba.  The woodlands and permanent water within the Study Area broadly align with the habitat definition of the species, however dense exotic grasses are unlikely to be favoured. The species would be an infrequent visitor, if at all present.
Turnix melanogaster	Black- breasted button-quail	Vulnerable	Vulnerable	The species is restricted to rainforests and forests, mostly in areas with 770-1,200 mm rainfall per annum. They prefer drier low closed forests, particularly semi-evergreen vine thicket, low microphyll vine forest, Araucarian microphyll vine forest and Araucarian notophyll vine forest. They may also be found in low, dense acacia thickets and, in littoral areas, in vegetation behind sand dunes.	Returned on both the WildNet and PMST search results. The Study Area intersects areas mapped as 'May Occur' on the PMST. Historical records (1930) exist within 2 km of the Study Area, near Lake Monduran. Contemporary records (2010, 2019) exist approximately 50 km north west, centred around Kalpowar State Forest and Bulburin National Park. No rainforest or vine thickets exist within the Study Area, however dense gullies are present within select

Scientific Name	Common Name	EPBC Act	NC Act	Habitat	Likelihood of Occurrence
					remnant woodlands. Leaf litter was typically not dense, only comprising a thin layer. Cattle egress is present throughout, although impacts are likely reduced in the denser gullies. For this reason, habitat is likely to be marginal for the species and confined to remnant vegetation north of the existing powerline only.
Tringa nebularia	Common greenshank	Endangered	Endangered	The species is found in a wide variety of inland wetlands and sheltered coastal habitats of varying salinity. It occurs in sheltered coastal habitats, typically with large mudflats and saltmarsh, mangroves or seagrass. Habitats include embankments, harbours, river estuaries, deltas and lagoons.	Returned on both the WildNet and PMST search results. The Study Area does not overlap with a mapped area of habitat as per the PMST. Lake Monduran is mapped as 'May occur' on the PMST, positioned 2 km north of the Study Area. Typically, the mapped distribution of the species overlaps coastal habitat areas, with inland wetlands represented to a lesser extent. Within the region historical records exist within 30 km south, associated with reaches of the Burnett River. Habitat within the Study Area is limited to the farm dam and small pools associated with cleared drainage lines. These areas are considered marginal habitat for the species.
Fish					
Neoceratodus forsteri	Australian lungfish	Vulnerable	Vulnerable	The species occurs in the Mary, Burnett and Brisbane River systems and possibly the Pine River system. It occurs in a number of water body types, ranging from relatively undisturbed streams to highly altered environments, such as Lake Samsonvale and Lake Wivenhoe. It requires still or slow-flowing, shallow, vegetated pools with clear or turbid water in which to spawn and feed and is restricted to areas of permanent water.	No This species is exclusively known to the Burnett and Mary Rivers. The Burnett River is situated approximately 30 km south of the Study Area.
Frog					
Adelotus brevis	Tusked frog	-	Vulnerable	This species is found from the mid north coast of NSW to Eungella in mid north QLD along the coast, and extending inland to the ranges. Habitat includes wet eucalypt forest, rainforest, and sometimes dry eucalypt forest,	Low  Marginal suitable habitat is found within the Study Area, in the form of permanent water ponds. However, the closest record is from 1936 and occurs 15 km

Scientific Name	Common Name	EPBC Act	NC Act	Habitat	Likelihood of Occurrence
				where it can be found in close proximity to suitable breeding habitat such as ponds and slow-moving sections of streams. Also recorded from dams and garden ponds in urban and peri-urban areas.	northwest along Takilberan Creek. No other nearby records occur within 30 km.
Reptiles					
Elseya albagula	White- throated snapping turtle	Critically endangered	Critically endangered	The species is only found in the Burnett, Fitzroy, Raglan and Mary River drainages of south-east Queensland. It prefers permanent flowing water habitats where there are suitable shelters and refuges.	Returned on the PMST and WildNet searches. The species prefers permanent flowing water habitats where there are suitable shelters and refuges. This habitat is absent from the Project.  Records of the species, since 1998, are noted throughout the broader catchment, along the Kolan River, Burnett River and Gin Gin Creek. Whilst habitat within the Study Area is not suitable to directly support the species, downstream impacts on suitable habitat should be considered.
Delma torquata	Collared delma	Vulnerable	Vulnerable	The species is typically found in eucalypt dominated woodlands and open forests in Qld Regional Ecosystem Land Zones 3 (alluvium), 9 (undulating country on finegrained sedimentary rocks), and 10 (sandstone ranges). The presence of rocks, logs, coarse woody debris, and leaf litter are essential characteristics of its microhabitat.	Low The PMST has mapped areas of 'likely occur' and 'may occur' within the search extent. The Study Area intersects areas of 'may occur'. Recent records (1997) were collected near Bullyard, Qld which is south-east of the Study Area and Gin Gin, Qld. Habitat is considered marginal, with surface rocks interspersed with leaf litter largely absent. One select area of surface rocks (total area 10 m²) on land zone 11 was searched during the field survey, but the species was not detected. Larger areas of 12.11.6 in the north of the Study Area were assessed and surface rocks with leaf litter were not recorded.
Egernia rugosa	Yakka skink	Vulnerable	Vulnerable	The species occurs in a variety of drier forests and woodlands, usually on well-drained, gritty soils, including <i>Eucalyptus populnea</i> on alluvial soils, <i>Callitris glaucophylla</i> on sands, <i>Allocasuarina luehmannii</i> , <i>Acacia harpophylla</i> , <i>A. catenulata</i> and <i>A. aneura</i> . The species inhabits burrows, abandoned rabbit warrens, and hollow	Low  The desktop search extent and Study Area is mapped in the PMST as areas of 'may occur'. Records for the species are predominately much further west, in the Brigalow below. A record of the species is noted from Bundaberg, 50 km east (undated).

Scientific Name	Common Name	EPBC Act	NC Act	Habitat	Likelihood of Occurrence
				logs or in deep rock crevices. The core habitat of this species is within the Mulga Lands and Brigalow Belt South Bioregions.	Within the Study Area, land zone 3 woodlands offer marginal habitat, however existing disturbance and fragmentation render them mostly unsuitable. Extensive searches within these small patches did not detection the species or evidence of the species. Woodlands on Land zone 11 are not considered to provide suitable habitat.
Furina dunmalli	Dunmall's snake	Vulnerable	Vulnerable	The species has been found in a broad range of habitats, including forests and woodlands on black alluvial cracking clay/ clay loams dominated by including Acacia harpophylla and other Acacia spp., Callitris spp. or Allocasuarina luehmannii, and various Corymbia citriodora, Eucalyptus crebra and E. melanophloia and Callitris glaucophylla open forest and woodland associations on sandstone derived soils.	Moderate The PMST has mapped areas of 'likely occur' and 'may occur' within the search extent. The Study Area intersects areas of 'may occur', whilst the nearest records exist 30 km north (undated), 82 km south (undated) and 90 km west (2013). The Study Area does not include cracking clay soils, however large remnant Eucalypt woodland on sandstone soils (12.11.6) may offer suitable habitat for this cryptic species.
Hemiaspis damelii	Grey snake	Endangered	Endangered	In Qld, grey snake habitat is Brigalow (Acacia harpophylla) and Belah (Casuarina cristata) woodlands on heavy, dark brown to black cracking clay soils, particularly in association with water bodies, areas with small gullies and ditches, and floodplain environments where the species shelters beneath logs, rocks and soil cracks. Habitat in Qld also includes Qld bluegrass Dichanthium sericeum and/or Mitchell grass Astrebla spp. grassland on alluvial plains with cracking clay soils. Key attributes of grey snake habitat are the floodplains and ephemeral wetlands which provide breeding habitat for the frog species that are its main prey, the presence of the frog species themselves, and the heavy clay soils which provide and cracks and crevices that the species uses in its hunting strategy and for shelter.	No The PMST has identified areas of 'likely to occur' and 'may occur' within the search extent. The Study Area intersects areas of 'may occur'. The nearest records of the species are over 145 km south west, near the Barakula State Forest. Key habitat features such as black cracking clays, wetlands and gilgai are absent from the Study Area.
Phyllurus caudiannulatus	Ringed thin- tail Gecko	Endangered	Endangered	This species can be found in subtropical vine forest, adjacent wet sclerophyll forest and hoop pine plantation between 180–600 m. The geology where P. caudiannulatus occurs is quartz-syenite and granite.	No Returned on the PMST, with habitat mapped as 'may occur' within the extremities of the desktop search

Scientific Name	Common Name	EPBC Act	NC Act	Habitat	Likelihood of Occurrence
					extent. Habitat mapping is correlated with records associated with Bulburin National Park (55 km north). Given the absence of dense vegetation including subtropical vine forest, wet eucalypt forest and hoop pine the species is an unlikely inhabitant of the Study Area.
Mammals					
Dasyurus hallucatus	Northern quoll	Endangered	Endangered	The species occupies a diversity of habitats including rocky areas, eucalypt forest and woodlands, rainforests, sandy lowlands, and beaches, shrubland, grasslands and desert. The species is also known to occupy non-rocky lowland habitats such as beach scrub communities in central Queensland. The species generally encompasses some form of rocky area for denning purposes, with surrounding vegetated habitats used for foraging and dispersal. Rocky habitats are usually of high relief, often rugged and dissected.	Moderate  Returned on the PMST desktop search only. The nearest species record is approximately 30 km east of the Study Area, with a record date of 2018. Other records exist to the north-west, approximately 60–100 km from the Study Area. The species can be cryptic in nature and has a high dispersal capacity. Habitat requirements are broad, although denning does typically require rocky outcrops, ground timber and vine thicket habitat types. Suitable habitat is present in the surrounding region, and remnant woodlands in the north of the Study Area may provide potential denning opportunities. Remaining habitat is typically disturbed and likely only suitable for foraging or dispersal.
Dasyurus maculatus maculatus (SE mainland population)	Spot-tailed quoll	Endangered	Endangered	The southern subspecies, <i>D. m. maculatus</i> , has been observed in a wide array of habitats including rainforest, wet and dry sclerophyll forest, coastal heathland, scrub and dunes, woodland, heathy woodland, swamp forest, mangroves, beaches, and occasionally in grassland or pastoral areas near forested regions. Den sites include rock crevices, hollow logs, hollow tree buttresses, tree hollows, windrows, vegetation clumps, caves, boulder tumbles, under buildings, and underground burrows, including those of rabbits and wombats.	Returned on the PMST, with areas of 'May Occur' mapped in the search extent. No mapped areas, as shown on the PMST, overlap the Study Area. The distribution of the species indicate the species existing core range is further south, although areas historical records to the west and north west of the Study Area are noted. The most recent record within the desktop search extent is centred on the Bulburin National Park, collection date being 1995. The Study Area comprises fragmented woodlands, although the species would likely have high dispersal capacity. Suitable denning habitat is limited to larger remnant vegetation areas, where complex vegetation areas and ground habitat

Scientific Name	Common Name	EPBC Act	NC Act	Habitat	Likelihood of Occurrence
					was noted. Given the paucity of nearby records, absence of rugged terrain, existing fragmentation and disturbances within Study Area, a 'low' likelihood of occurrence is justified.
Nyctophilus corbeni	Corben's long-eared bat	Vulnerable	Vulnerable	The south-eastern long-eared bat is found in southern central Queensland, central western New South Wales, north-western Victoria and eastern South Australia, where it is patchily distributed, with most of its range in the Murray Darling Basin. Most records are from inland of the Great Dividing Range.  The species inhabits a range of inland dry forest habitats including Eucalyptus camaldulensis, mallee, brigalow (Acacia harpophylla) and other arid and semi-arid habitats; in southern Qld it is more common in box/ironbark and Callitris forests on sandy soils. The species is most abundant in vegetation with a distinct canopy and a dense, cluttered shrub layer, and in large, continuous remnants. Roosts solitarily in tree hollows, crevices, and under loose bark (particularly on dead Allocasuarina luehmannii or Casuarina cristata).	No Identified as 'may occur' within the search extent of the PMST. According to the BatMaps, the Study Area is outside the species current distribution. The Study Area does not support suitable habitat for the species and no records occur within the desktop search extent.
Macroderma gigas	Ghost bat	Vulnerable	Endangered	The species occurs in a variety of habitat types, but relies on caves, deep rock crevices and old mines for roosting habitat. Foraging habitat generally includes woodland and shrubland within proximity of roosts.	No Returned on the PMST search, with PMST mapping indicating areas of 'May occur' and 'Likely occur' within the Study Area and surrounds. No records returned from the WildNet search. The Study Area is situated well beyond the accepted distribution of the species, as provided by BatMaps. The nearest historical record (1985) is located over 150 km northwest in Central Queensland.
Petaurus australis australis	Yellow- bellied glider (south- eastern)	Vulnerable	Vulnerable	The species occurs in eucalypt-dominant forests and woodlands. Prefers large, wet patches of mature old-growth forest that provide suitable trees for foraging and shelter. Yellow-bellied gliders require a diverse range of tree species for food throughout the year, feed on sap	Moderate Returned on both the PMST and WildNet search. Mapped in area of 'May occur' on the PMST. The nearest record is 10 km south of the Study Area, Moolboolaman, Qld (recorded 1999). Numerous records (collected 1992-1997) are also within the Bania

Scientific Name	Common Name	EPBC Act	NC Act	Habitat	Likelihood of Occurrence
				from certain tree species and are unlikely to persist in forests dominated by only one or two tree species.	National Park approximately 25 km west. The species prefers larger vegetation patches, typically with a diversity of tree species. Within the Study Area, only larger, remnant patches of 12.11.6 exhibited habitat features suitable for the species. Whilst riparian woodlands (12.3.3) supported large hollows and a high canopy tree diversity, they are highly fragmented and small in total area (1-2 ha). The species was not recorded during the spotlight field survey, which comprised 2 nights effort in September 2024.
Petauroides volans	Greater glider (southern and central)	Endangered	Endangered	The species is largely restricted to eucalypt forests and woodlands; it is typically found in highest abundance in taller, montane, moist eucalypt forests with relatively old trees and abundant hollows.	Returned on both the PMST and WildNet search. Mapped in area of 'Likely occur' on the PMST. The nearest record (collected 2016) is approximately 15 km north-east, in connective vegetation with the Littabella South Forest Reserve. State RE mapping of the record identifies REs 12.11.6 and 12.3.3 as the dominant vegetation types. Within the Study Area, only larger, remnant patches of 12.11.6 exhibited habitat features suitable for the species. Whilst riparian woodlands (12.3.3) supported large hollows and a high canopy tree diversity, they are highly fragmented and small in total area (1-2 ha). The species was not recorded during the spotlight field survey, which comprised 2 nights effort in September 2024.
Phascolarctos cinereus	Koala	Endangered	Endangered	The species inhabits a range of temperate, sub-tropical and tropical forest, woodland and semi-arid communities dominated by eucalypt species. The species is limited by habitat (restricted to below 800 m asl (above sea level)), temperature and, at the western and northern ends of the range, leaf moisture.	High Returned on the PMST and WildNet searches. Nearby records (collected between 1987-2020) exist to the south of the Study Area, approximately 15 km, centred on Gin Gin Creek and broader Gin Gin township.  All areas of the Study Area are considered to comprise koala habitat in one form or another, with cleared areas representing dispersal zones between climate refugia or breeding and foraging habitat.  Koala were not recorded during the field survey.

Scientific Name	Common Name	EPBC Act	NC Act	Habitat	Likelihood of Occurrence
Pteropus poliocephalus	Grey-headed flying-fox	Vulnerable	-	The species occurs in rainforests, open forests, woodlands and <i>Melaleuca</i> swamps. Roosting camps are usually in dense riparian vegetation.	Returned on the PMST and WildNet searches. As shown on the National Flying-fox monitoring viewer, there are several camps with historical records of the species are located in the wider area (50 km). The nearest in Avoca, Qld (McCoys Creek). All patches of vegetation within the Study Area were visited and inspected, or within distance and earshot to recognise the presence of a flying-fox camp. None were recorded.  The nearest Nationally important flying-fox camps which support grey-headed flying-fox are mapped approximately 95 km south / south east.  Based on the above, the habitat within the Study Area is likely to be suitable for foraging, however used seasonally when Eucalypts and other species are flowering.
Potorous tridactylus tridactylus	Long-nosed potoroo	Vulnerable	Vulnerable	There is limited information about the species' habitat in Qld. There is no consistent pattern to the habitat of the species; it can be found in wet eucalypt forests to coastal heaths and scrubs. The main factors would appear to be access to some form of dense vegetation for shelter and the presence of an abundant supply of fungi for food.	No Returned on the PMST, with habitat mapped as 'may occur' within the extremities of the desktop search extent. Habitat mapping is correlated with records associated with Bulburin National Park (55 km north). Given the absence of dense vegetation including wet eucalypt forest, coastal heaths and scrubs the species is an unlikely inhabitant of the Study Area.







Table C.1 Flora and Fauna Species List

Family	Scientific Name	Common name	Status
Flora			
Anacardiaceae	Euroschinus falcatus	Ribbonwood	-
Apocynaceae	Gomphocarpus physocarpus	Balloon cottonbush	Introduced
Asteraceae	Pterocaulon sphacelatum	Applebush	-
Casuarinaceae	Allocasuarina sp.	-	-
Cyperaceae	Fimbristylis dichotoma	Common fringe-rush	-
Juncaceae	Juncus sp.	-	-
Leguminosae	Acacia disparrima	-	-
Leguminosae	Acacia sp.	-	-
Leguminosae	Erythrina vespertilio	Grey corkwood	-
Leguminosae	Lysiphyllum sp.	-	-
Leguminosae	Stylosanthes sp.	-	Introduced
Moraceae	Ficus opposita	Sandpaper fig	-
Moraceae	Ficus rubiginosa	Port Jackson fig	-
Myrtaceae	Angophora floribunda	Rough-barked apple	-
Myrtaceae	Angophora leiocarpa	Rusty gum	-
Myrtaceae	Corymbia citriodora	Spotted gum	-
Myrtaceae	Corymbia clarksoniana	Clarkson's bloodwood	-
Myrtaceae	Corymbia tessellaris	Moreton Bay ash	-
Myrtaceae	Eucalyptus crebra	Narrow-leaved red ironbark	-
Myrtaceae	Eucalyptus exserta	Queensland peppermint	-
Myrtaceae	Eucalyptus tereticornis	Queensland blue gum	-
Myrtaceae	Lophostemon confertus	Brush box	-
Myrtaceae	Lophostemon suaveolens	Swamp box	-
Nymphaeaceae	Nymphaea sp.	-	-
Picrodendraceae	Petalostigma pubescens	Quinine tree	-
Poaceae	Aristida sp.	-	-
Poaceae	Chloris virgata	Feathertop rhodes grass	Introduced
Poaceae	Hyparrhenia rufa	Thatch grass	Introduced
Poaceae	Megathyrsus maximus var. maximus	Guinea grass	Introduced
Poaceae	Melinis repens	Red natal grass	Introduced
Poaceae	Sporobolus fertilis	Giant Parramatta grass	Introduced
Polygonaceae	Persicaria sp.	-	-
Rhamnaceae	Alphitonia excelsa	Soap tree	-
Sapindaceae	Cupaniopsis anacardioides	Tuckeroo	-
Verbenaceae	Lantana camara	Lantana	State Restricted, WONS
Xanthorrhoeaceae	Xanthorrhoea sp.	-	-



Family	Scientific Name	Common name	Status
Fauna			
Amphibian	Litoria fallax	Eastern sedgefrog	-
Amphibian	Rhinella marina	Cane toad	Introduced
Bird	Aegotheles cristatus	Australian owlet-nightjar	-
Bird	Anas superciliosa	Pacific black duck	-
Bird	Bubulcus ibis	Cattle egret	-
Bird	Coracina novaehollandiae	Black-faced cuckoo-shrike	-
Bird	Corvus orru	Torresian crow	-
Bird	Cracticus nigrogularis	Pied butcherbird	-
Bird	Dacelo novaeguineae	Laughing kookaburra	-
Bird	Entomyzon cyanotis	Blue-faced honeyeater	-
Bird	Gerygone olivacea	White-throated gerygone	-
Bird	Grallina cyanoleuca	Magpie-lark	-
Bird	Lichmera indistincta	Brown honeyeater	-
Bird	Malurus melanocephalus	Red-backed fairy-wren	-
Bird	Manorina melanocephala	Noisy miner	-
Bird	Meliphaga lewinii	Lewin's honeyeater	-
Bird	Melithreptus albogularis	White-throated honeyeater	-
Bird	Microcarbo melanoleucos	Little pied cormorant	-
Bird	Myiagra rubecula	Leaden flycatcher	-
Bird	Ocyphaps lophotes	Crested pigeon	-
Bird	Pachycephala rufiventris	Rufous whistler	-
Bird	Philemon corniculatus	Noisy friarbird	-
Bird	Podargus strigoides	Tawny frogmouth	-
Bird	Rhipidura leucophrys	Willie wagtail	-
Bird	Scythrops novaehollandiae	Channel-billed cuckoo	-
Bird	Trichoglossus moluccanus	Rainbow lorikeet	-
Mammal	Canis familiaris	Dingo	-
Mammal	Macropus giganteus	Eastern grey kangaroo	-
Mammal	Petaurus breviceps	Sugar glider	-
Mammal	Trichosurus caninus	Short-eared possum	-
Mammal	Trichosurus vulpecula	Common brushtail possum	-
Mammal	Wallabia bicolor	Swamp wallaby	-





## **Biodiversity Areas Overlay Code**

## **Application**

This code applies to development:-

- a. subject to biodiversity areas identified in the SPP interactive mapping system or on premises otherwise determined to contain areas of environmental significance; and
- b. identified as requiring assessment against the Biodiversity areas overlay code by the tables of assessment in Part 5 (Tables of assessment).

Purpose and overall outcomes

- 2. The purpose of the Biodiversity areas overlay code is to ensure that:
  - a. areas of environmental significance are protected;
  - b. ecological connectivity is maintained or improved, habitat extent is maintained or enhanced and degraded areas are rehabilitated;
  - c. wetlands and watercourses are protected, maintained, rehabilitated and enhanced;
- 3. The purpose of the code will be achieved through the following overall outcomes:
  - a. development conserves and enhances the Bundaberg region's biodiversity values and associated ecosystem services;
  - b. development is not located in an ecologically important area, unless:
    - i. there is an overriding need for the development in the public interest;
    - ii. there is no feasible alternative; and
    - iii. any adverse impacts incurred are minimised and, where appropriate to the circumstances, compensated by ecological improvements elsewhere that result in a net gain and enhancement to the overall habitat values of the Bundaberg Region.



- c. development protects and establishes appropriate buffers to native vegetation and significant fauna habitat;
- d. development protects known populations and supporting habitat of:
  - i. endangered, vulnerable and near threatened flora and fauna species, as listed in the (State) *Nature Conservation Act 1992*, Nature Conservation (Wildlife) Regulation 2006;
  - ii. threatened species and ecological communities as listed in the (Commonwealth) Environment Protection and Biodiversity Conservation Act 1999;
- e. development protects environmental values and achieves the prescribed water quality objectives for waterways and wetlands in accordance with the Environmental Protection Policy (Water) 2009;
- f. development protects and enhances the ecological values and processes, physical extent and buffering of watercourses and wetlands.

Editor's note—biodiversity areas are identified as Matters of State Environmental Significance (MSES) in the SPP interactive mapping system under the 'Environment and heritage' theme, subsection 'Biodiversity', and include protected areas, wildlife habitat, regulated vegetation, marine parks, declared fish habitat areas, wetlands, watercourses and associated buffer areas.

Editor's note—buffer areas for MSES are not identified in the SPP interactive mapping system but are identified as areas within a specified distance from a mapped wetland or watercourse.



## **Specific Benchmarks for Assessment**

Performance Outcomes	Acceptable Outcomes	Response
Protection of matters of environ	mental significance	
P01	A01	Complies with P01
Development avoids significant impacts on, areas of environmental significance, unless there is an overriding need for the development in the public interest and there is no feasible alternative.	Development is located outside of areas of environmental significance and will not result in a significant impact on the relevant environmental values.  OR  The development site does not contain any matters of environmental significance. Editor's note—a report certified by an appropriately qualified person may be required to demonstrate:- (a) that the development will not result in significant impacts on relevant environmental values; (b) that a site does not contain any matters of environmental significance, or that the extent of the area of environmental significance is different to that mapped; (c) how the proposed development mitigates impacts, including on water quality, hydrology and biological processes.	<ul> <li>Iberdrola undertook an initial site selection process to choose an appropriate location for the Project. Avoiding the clearance of native vegetation was a key criterion that was used when selecting the Study Area over other proposed locations. The Study Area has advantages over other feasible sites in relation to potential impacts to biodiversity as:         <ul> <li>It is in close proximity to strong existing energy infrastructure, including the Powerlink controlled Gin Gin Substation. As such, there is only minimal requirements for additional transmission infrastructure, which can predominately be co-located with existing transmission lines, within modified vegetation types.</li> </ul> </li> <li>The Study Area is predominantly cleared non-remnant land, and as a result there is reduced impact to native vegetation and biodiversity (relative to other heavily vegetated locations).</li> <li>The site is large enough to accommodate a 500 MW battery project, without significant constraints or impacts.</li> <li>There is good access to the road network, with no requirement to construct new access roads.</li> <li>The design of the Project has been optimised so that most of the Disturbance Footprint is located within cleared land. A key consideration in the design concept was to maximise existing non-remnant areas and avoid the clearance of native vegetation. This was informed by the existing ecological report and other early environmental technical studies.</li> <li>The Project has incorporated avoidance controls as part of the site selection and Disturbance Footprint design process, specifically in riparian areas that may provide</li> </ul>



Performance Outcomes	Acceptable Outcomes	Response
		natural corridors for fauna movement and refuge. Similarly, large areas of vegetation/habitat reflective of a remnant condition have been actively avoided to minimise impacts.
		The Disturbance Footprint is mapped on the Regulated Vegetation Management Map (Version 7.07) as Category X (non-remnant) vegetation and Category R (regrowth watercourse) vegetation. The SPP mapping identifies the following biodiversity layers in the Study Area:
		Regulated vegetation intersecting a watercourse
		Regulated vegetation (Category R).
		In the absence of mapped Category B vegetation; regulated vegetation within a defined distance of a relevant watercourse is not an applicable MSES.
		To comply with the Accepted Development Vegetation Clearing Code, the width of the transmission line within the Category R vegetation has been reduced to a maximum width of 20 m.
		Where avoidance to vegetation is not possible, the Project will be governed by a CEMP, which will outline procedures to limit and reduce impacts on vegetation, flora, fauna and waterways.
PO2	AO2	Complies with P02
Development is located, designed and operated to mitigate significant impacts on	No acceptable outcome provided.	The large patch of remnant RE 12.11.6 in the northeast of the Study Area has been avoided by the Project entirely. While the field survey ground-truthed other remnant patches within the Study Area, these are in small, isolated patches.
the relevant environmental values.		Potential habitat for threatened and near threatened species is present within the Study Area, however much of the Project is situated in areas previously disturbed or heavily modified due to existing clearing and grazing. As discussed in A01, ongoing Project design has led to a significant reduction and minimising of impacts to ecological values.
		Section 6.0 of this report outlines all mitigation and management measures the Project will undertake to minimise and mitigate against potential impacts during construction. This includes pre-clearance surveys within appropriate habitat for the threatened species potentially occurring within the Disturbance Footprint. Measures



Performance Outcomes	Acceptable Outcomes	Response
		to mitigate impacts during vegetation clearing, avoiding/minimising fauna mortality, minimising the spread of weeds and pests, erosion and sediment control devices, and dust suppression measures are all discussed in <b>Section 6.0</b> .  Potential impacts to flora and fauna during the operation and maintenance phase of the Project are expected to be minimal and relate primarily to vehicle strikes. During operations when local staff may be accessing the site, there will be some limited vehicle activity. This is considered a very limited impact, and negligible in comparison to the existing threat levels associated with the adjacent Bruce Highway.  In consideration of all mitigation and management measures, the significant impact assessments undertaken to support the referral of the Project under the EPBC Act determined that no significant impacts are likely to occur to any MNES.
PO3	AO3	Complies with P03
Development avoids the introduction of non-native pest species (plant or animal) that pose a risk to ecological integrity, and manages existing pest species.	No acceptable outcome provided.	<ul> <li>Introduced flora are present throughout the Study Area, including WoNS. The vast majority of introduced flora taxa recorded are common pasture weeds. Given the long disturbance history and current land use practises within the Study Area, construction activities are unlikely to introduce new weed species or exacerbate existing ones.</li> <li>The mitigation and management measures related to weeds and pests include:</li> <li>Weed and hygiene control measures will be in place during construction in accordance with a Project CEMP.</li> <li>Prior to entering the Study Area, the origin of construction materials, machinery and equipment will be determined and certified where applicable.</li> <li>During construction and operation, waste will be contained within fauna proof bins so as not to attract pest species.</li> </ul>
Development adjacent to a wetle	and	
PO4	AO4.1	Not applicable
An adequate buffer to a wetland is provided and	A wetland buffer is provided and maintained which has a minimum width of:- (a) 50m where the	No wetlands occur within the Study Area.



Performance Outcomes	Acceptable Outcomes	Response
maintained to assist in the maintenance of water quality, existing hydrological characteristics, habitat and visual amenity values.	wetland is located within an urban or rural residential zoned area; or (b) 200m where the wetland is located outside an urban or rural residential zoned area. Editor's note – Where an alternative wetland buffer is proposed, an evaluation of the environmental values, functioning and threats to matters of environmental significance may be required to justify the proposed width of the buffer.  AO4.2  Development involving vegetation clearing or high impact earthworks does not occur in a wetland buffer. Editor's note—high impact earthworks has the meaning given in the Planning Regulation 2017.	
Improving ecological corridors ar	nd expanding habitat extent of ecological corridors	
PO5	AO5	Complies with P05
Existing ecological corridors are protected, and where possible enhanced, and have dimensions and characteristics that will:- (a) effectively link habitats on and/or adjacent to the development site; (b) facilitate the effective movement of terrestrial and aquatic fauna accessing and/or using the development site as habitat. Editor's note—ecological corridors are identified conceptually on Strategic	Development retains, regenerates and rehabilitates native vegetation within a corridor. Editor's note—where an ecological corridor is required to facilitate fauna movement, access or use of on-site habitat, the dimensions and characteristics of the ecological corridor will need to be determined by a site-specific ecological assessment.	The Study Area is located on the very edge of a regional ecological corridor, mapped on Strategic Framework Map SFM004. The Project will maintain the function of the ecological corridor. No fences or permanent above-ground infrastructure that may impede fauna movement are required for the Project.  The Study Area is a matrix of large areas cleared for agricultural practices interspersed with fragmented patches of remnant vegetation ranging in size.  Although the Study Area is situated within a predominantly cleared landscape, dispersal opportunities to larger patches of vegetation do exist, albeit restricted. Patches of remnant vegetation are interspersed throughout the Study Area, the most notable of which is a large patch in the northeast which is functionally connected to extensive tracts of remnant vegetation near Lake Monduran to the north and east. Patches of isolated remnant vegetation within the Study Area represent potential 'steppingstone' habitat for mobile fauna to move across the landscape between surrounding vegetation.



Performance Outcomes	Acceptable Outcomes	Response
Framework Map SFM004 (Natural environment and landscape character elements)		Riparian vegetation communities identified throughout the Study Area were associated with watercourses. Although fragmented, these narrow riparian corridors may provide limited movement opportunities for the fauna from the Study Area to the north. Large expanses of modified pasture exist as barriers to fauna movement within these riparian corridors. There is also a network of existing farm tracks, fences and electrical infrastructure including powerlines within the Study Area, which are likely to hinder or obstruct movement of small fauna groups including cover dependent reptiles, some birds/bats and ground dwelling mammals and reptiles. The Bruce Highway road reserve within the southern extent of the Study Area and Monduran Road within the western extent of the Study Area also both act as considerable barriers to fauna movement within and beyond the Study Area.
PO6	AO6	Complies with P06
Development near an ecological corridor mitigates adverse impacts on native fauna feeding, nesting, breeding and roosting sites and native fauna movements, including (but not limited to):- (a) ensuring that development (e.g. roads, pedestrian access, in-stream structures) during both the construction and operation phases does not create barriers to the movement of fauna into, along or within ecological corridors; (b) providing wildlife movement infrastructure where necessary and directing fauna to locations where wildlife movement infrastructure has been provided to enable fauna to	No acceptable outcome provided.	The Study Area is located on the very edge of a regional ecological corridor, mapped on Strategic Framework Map SFM004. The Project will maintain the function of the ecological corridor. No fences or permanent above-ground infrastructure that may impede fauna movement are required for the Project.



Performance Outcomes	Acceptable Outcomes	Response
safely negotiate a development area; and (c) separating fauna from potential hazards (e.g. through appropriate fencing).		
Impact on habitat of threatened	species	
PO7	A07	Complies with P07
Development protects the habitat of endangered, vulnerable and near threatened species and local species of significance, including by incorporating siting and design measures to protect and retain identified ecological values and underlying ecosystem processes within or adjacent to the development site.	No acceptable outcome provided.	<ul> <li>Iberdrola undertook an initial site selection process to choose an appropriate location for the Project. Avoiding the clearance of native vegetation was a key criterion that was used when selecting the Study Area over other proposed locations. The Study Area has advantages over other feasible sites in relation to potential impacts to biodiversity as:</li> <li>It is in close proximity to strong existing energy infrastructure, including the Powerlink controlled Gin Gin Substation. As such, there is only minimal requirements for additional transmission infrastructure, which can predominately be co-located with existing transmission lines, within modified vegetation types.</li> <li>The Study Area is predominantly cleared non-remnant land, and as a result there is reduced impact to native vegetation and biodiversity (relative to other heavily vegetated locations).</li> <li>The site is large enough to accommodate a 500 MW battery project, without significant constraints or impacts.</li> <li>There is good access to the road network, with no requirement to construct new access roads.</li> <li>The design of the Project has been optimised so that most of the Disturbance Footprint is located within cleared land. Within the Disturbance Footprint, the infrastructure layout has been optimised through an iterative design process. A key consideration in the design concept was to maximise existing non-remnant areas and</li> </ul>



Performance Outcomes	Acceptable Outcomes	Response
PO8  Human disturbance, such as presence of vehicles, pedestrian use, increased exposure to domestic animals, noise and lighting impacts, are avoided or adverse impacts sufficiently mitigated to retain critical life stage ecological processes (such as feeding, breeding or roosting).	AO8  No acceptable outcome provided.	avoid the clearance of native vegetation. This was informed by the existing ecological report and other early environmental technical studies.  No wildlife habitat is mapped on the SPP biodiversity mapping within the Study Area.  The total direct impact to endangered, vulnerable and near threatened species habitat is listed in Table 5.1 of this report. Through careful siting and design, the Project avoids the key identified ecological values within the Study Area, particularly the large patch of RE 12.11.6 in the northeast of the Study Area that connects to extensive tracts of remnant vegetation near Lake Monduran.  Complies with P08  Mitigation and management measures include:  Construction personnel will be educated (through site inductions and toolbox talks) on the potential presence of fauna.  Where encountered, personnel shall keep their distance from fauna and not harm or trap them.  Where injured fauna are encountered, a wildlife carer or vet will be contacted.  To minimise dust impacts, vegetation clearing will not be undertaken in high wind conditions unless dust suppression measures such as water tanks are being used.  The Disturbance Footprint is located primarily on cleared, agricultural land and local fauna will have been subject to intermittent noise and vibration levels associated with this land use in the past. Noise and vibration impacts will be mitigated through development and implementation of a Project CEMP.
Buffering and protection of water	ercourses	
PO9	AO9.1	Complies with A09.4



Performance Outcomes	Acceptable Outcomes	Response
Development:- (a) retains, enhances and maintains the environmental values and functioning of watercourses; (b) provides and maintains adequate vegetated buffers and setbacks to watercourses; (c) maintains and restores connectivity between aquatic habitats and access for fish along watercourses/waterways and into key habitats.	Development is not located within a watercourse buffer. Editor's note—watercourse buffer distances on either side of a mapped watercourse are 50m in an urban or rural residential zoned area or for a stream order 1 or 2 and 100m elsewhere.  A09.2  Development does not involve the removal of native vegetation from a watercourse or watercourse buffer.  A09.3  Cleared, degraded or disturbed watercourses and watercourse buffer areas within the site are rehabilitated along their full length in accordance with a detailed rehabilitation plan, approved by the Council.  A09.4  Development is undertaken in accordance with an approved environmental management plan that protects the watercourse.	The Disturbance Footprint crosses two watercourses mapped under the VM Act. Both are identified as a stream order one.  Due to the lower order status of these watercourses, in-stream aquatic habitat is relatively simple with an absence of rocky substrates including rocks and boulders. Small fallen branches and timber were present with channel beds comprising a stony and sandy substrate in one location. The banks of the watercourses were dominated by exotic/native grasses with fringing Eucalypt woodland of juvenile and mature trees. Aquatic flora species were limited and confined to Juncus sp. and Persicaria sp. recorded within the watercourses. Other species commonly associated with aquatic flora, i.e. water lilies (Genus Nymphaea) were not present.  The Project has an existing Waterway Management Plan that will be implemented during the construction of the Project, and additional measures including erosion and sediment control will be captured in the Project's CEMP.
PO10	AO10	Complies with P010
All in-stream development works ensures that movement of fish across watercourse/ waterway barriers is catered for and that lateral and longitudinal migrations can be maintained within the whole of the system.	No acceptable outcome provided.	The Disturbance Footprint crosses two watercourses mapped as having a 'Low' fish passage risk level under the Fisheries Act.  Where required, waterway crossings will be designed in accordance with the waterway barrier works accepted development requirements.



Performance Outcomes	Acceptable Outcomes	Response
PO11 /	AO11	Complies with P011
and in-stream habitat is	No direct interference or modification of watercourse channels, banks or riparian and instream habitat occurs.	To minimise impacts and enhance the restoration of the waterways proposed to be crossed by the Disturbance Footprint, the below measures will be followed:  Other than spoil deliberately used for re-profiling to restore bed and banks to natural profiles, spoil from excavation is removed from waterways.  Excavated material that is not removed as waste is spread evenly within the bed and banks of the watercourse so that it does not interfere with the flow of water.  All fill placed in the bed of the stream must not redirect flow into an adjacent bank.  Where vegetation removal is required, vegetation will be cut no lower than ground level and the root will be left in the ground to aid in stabilisation (where possible). If deep excavation is required during construction, the roots should only be removed within the demarcated Disturbance Footprint.  All disturbed areas will be revegetated with trees, shrub and grasses endemic to the area, sufficient to re-establish a riparian environment and protect bed and banks from erosion.  The area of land disturbed or compacted will be minimised to the greatest extent possible.  Waterway bed and banks are restored and/or rehabilitated so that:  Stability and profiles of the bed and banks are re-instated to natural stream profiles and stability following the completion of the works  the waterway bed is retained with natural substrate or reconstructed with substrate comparable to the natural substrate size and consistency  site conditions allow the rapid re-establishment of native vegetation and cover.



Performance Outcomes	Acceptable Outcomes	Response
PO12	AO12	Complies with P012
Development ensures that the natural surface water and groundwater hydrologic regimes of watercourses and associated buffers are maintained to the greatest extent possible.	Existing natural flows of surface and groundwater are not altered through channelization, redirection of interruption of flows.	Existing natural flows will not be altered. No above-ground infrastructure will be required for the Project.  The Project has an existing Waterway Management Plan that will be implemented during the construction of the Project, and additional measures including erosion and sediment control will be captured in the Project's CEMP.
PO13	AO13	Complies with P013
Development on land adjacent to a watercourse maintains an appropriate extent of public access to watercourses and minimises edge effects.	Development adjacent to a watercourse provides that:- (a) no new lots directly back onto the riparian area; and (b) any new roads are located between the watercourse buffer and the proposed development areas.	The Project does not include the development of new lots or new roads.



